Pine Rivers Shire Council

Planning Scheme Policy

PSP38 Planning Layouts for Road Upgrade Works



# Planning Scheme Policy for Pine Rivers Shire

# PSP38 Planning Layouts for Road Upgrade Works

## **ADOPTION**

Pine Rivers Shire Council adopted this planning scheme policy on 19 June 2006.

## COMMENCEMENT

This planning scheme policy took effect from 15 December 2006.

I, Ray Burton, Chief Executive Officer, of the Pine Rivers Shire Council, hereby certify that this document is a true copy of the original.

Ray Burton

Chief Executive Officer

Effective from 15 December 2006 PAGE 2



## PSP38 – PLANNING LAYOUTS FOR ROAD UPGRADE WORKS

#### **HEAD OF POWER**

This policy is a document that supports the planning scheme for the Shire and has been made by Council using the process prescribed in Chapter 2, Part 1, Division 5 of the *Integrated Planning Act 1997*.

#### **OBJECTIVE**

The purpose of this document is to assist in establishing the extent of probable future land acquisitions for road purposes from properties which:-

- (1) have frontage to particular roads within the Shire; or
- (2) are located along the corridors of planned future roads within the Shire

#### **DEFINITIONS/APPLICATION**

#### **Application**

This policy applies to the following properties within the Shire and any lots resulting from the subdivision of those properties:-

- (1) lot 2 on RP30530 (cnr Old Gympie Road and Kerr Road West, Dakabin);
- (2) lot 2 on SP150724 (Kerr Road West, Dakabin);
- (3) lot 2 on SP135179 (Reiley Road, Griffin);
- (4) lots 1 and 2 on RP178767 (Wagner Road, Griffin);
- (5) lot 1 on SP139464 (Greens Road, Griffin);
- (6) lot 2 on SP132204 (cnr Greens and Wagner Roads, Griffin);
- (7) lot 1 on RP169866 (cnr Greens and Dohles Rocks Roads, Griffin);
- (8) lot 1 on SL9127 (cnr Greens and Dohles Rocks Roads, Griffin);
- (9) lot 418 on S31135 (cnr Greens, Dohles Rocks, Cairns and William Roads, Griffin);
- (10) lot 553 on SL2994 (cnr William and Henry Roads, Griffin);
- (11) lot 3 on RP906749 (cnr Henry, Elizabeth and Brays Roads, Griffin);
- (12) lot 1 on RP185717 (cnr Henry and Brays Roads, Griffin);
- (13) lot 1 on RP145417 (cnr Henry and Brays Roads, Griffin);
- (14) lots 1 and 2 on RP199390 (cnr Brays Road and Anthony Street, Griffin);
- (15) lot 7 on RP810954 (cnr Brays Road and Anthony Street, Griffin);
- (16) lots 2 and 3 on RP165586 (Maryvale Road, Mango Hill);
- (17) lots 989 and 990 on S312890 (cnr Maryvale and Barry Roads, Mango Hill);
- (18) lot 947 on S312890 (cnr Kinsellas Road East and Freshwater Creek Road, Mango Hill);
- (19) lot 1 on RP58837 (Kinsellas Road East, Mango Hill);
- (20) lot 946 on S312890 (cnr Kinsellas Road East and Richard Road, Mango Hill):
- (21) lot 507 on RP210072 (Kinsellas Road East, Mango Hill);
- (22) lots 13 and 14 on RP210072 (Kinsellas Road East, Mango Hill);
- (23) lot 18 on RP891816 (cnr Kinsellas Road East and Anzac Avenue, Mango Hill);
- (24) lot 2 on RP891817 (cnr Kinsellas Road East and Anzac Avenue, Mango Hill);
- (25) lots 4 and 5 on RP94619 (cnr Old North and Warner Roads, Warner);
- (26) lot 1 on RP97796 (cnr South Pine and Old North Roads, Brendale);
- (27) lots 1 and 2 on RP810271 (cnr Old North and Kremzow Roads, Warner);
- (28) lot 256 on RP810272 (cnr Stanley Street, Kremzow Road and Old North Road, Brendale); and
- (29) lot 2 on RP810973 (Old North Road, Warner).

#### **Definitions**

Unless otherwise indicated in this policy, all terms have the meanings prescribed in Chapter 7 of the Planning Scheme for the Shire.

Effective from 15 December 2006 PAGE 3



#### **POLICY STATEMENT**

A number of codes within the Planning Scheme for the Shire impose restrictions on the proximity of works carried out on any development site to the property boundaries of that site. In particular, acceptable solutions within both the Detached House Code and the Setbacks Code require that landscape buffers and vehicle parking facilities are located clear of any "additional reserve width" prescribed in tables within those codes. Similarly, the acceptable solutions for the road boundary setbacks to buildings and other structures prescribe that the nominated setback distances be measured from any identified "probable future land acquisitions line".

In the majority of cases, the extent of the "probable future land acquisitions line" applicable to the land runs generally parallel to the existing road boundary and is simply stated in table 6.1.15C within the Detached House Code and table 6.4.4C within the Setbacks Code. However, in some instances it is clearly impractical to provide a quantified description of the extent of some "probable future land acquisitions" in the confines of tables 6.1.15C and 6.4.4C. The planning layouts contained in Schedules A "Dakabin Link Road", B "North South Urban Arterial Road" and C "Old North Road" are aimed at overcoming this limitation.

It should be noted that neither this policy nor tables 6.1.15C and 6.4.4C address future land requirements of other agencies such as the Queensland Department of Main Roads.

#### **REVIEW TRIGGERS**

This Policy is reviewed internally for applicability, continuing effect and consistency with related documents and other legislative provisions when any of the following occurs:

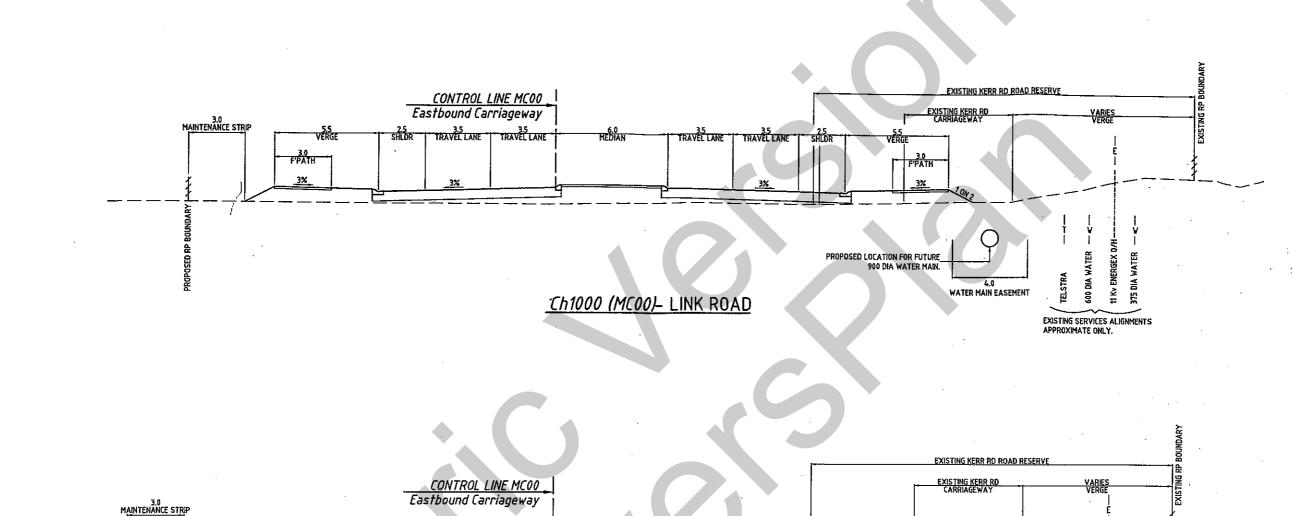
- The related documents are amended.
- (2) The related documents are replaced by new documents.
- (3) Amendments which affect the allowable scope and effect of a Policy of this nature are made to the head of power.
- (4) Other circumstances as determined from time to time by a resolution of Council.

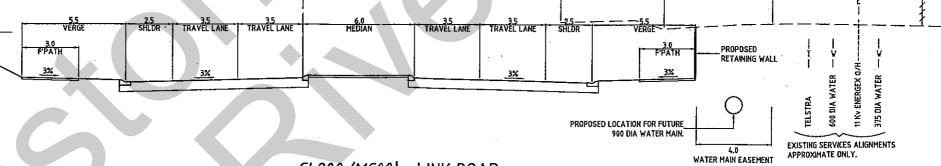
#### RESPONSIBILITY

This Policy is to be:

- (1) implemented by the Manager Development Services; and
- (2) reviewed and amended in accordance with the "Review Triggers" by the Manager Strategic Direction in consultation with the Manager, Development Services and the Manager Roads and Design Services.

Effective from 15 December 2006 PAGE 4





Ch800 (MC00) - LINK ROAD

# FOR PLANNING PURPOSES ONLY

base	Amendment	Date	Drawn	Check	
				<u> </u>	
		!			
			ļ		Į .
			l	İ	
			l	Į	l
		İ	l	l	l
		ŀ			5⊂
				_	

0 1 2 3 4 5 6m (1:100)



ARUP

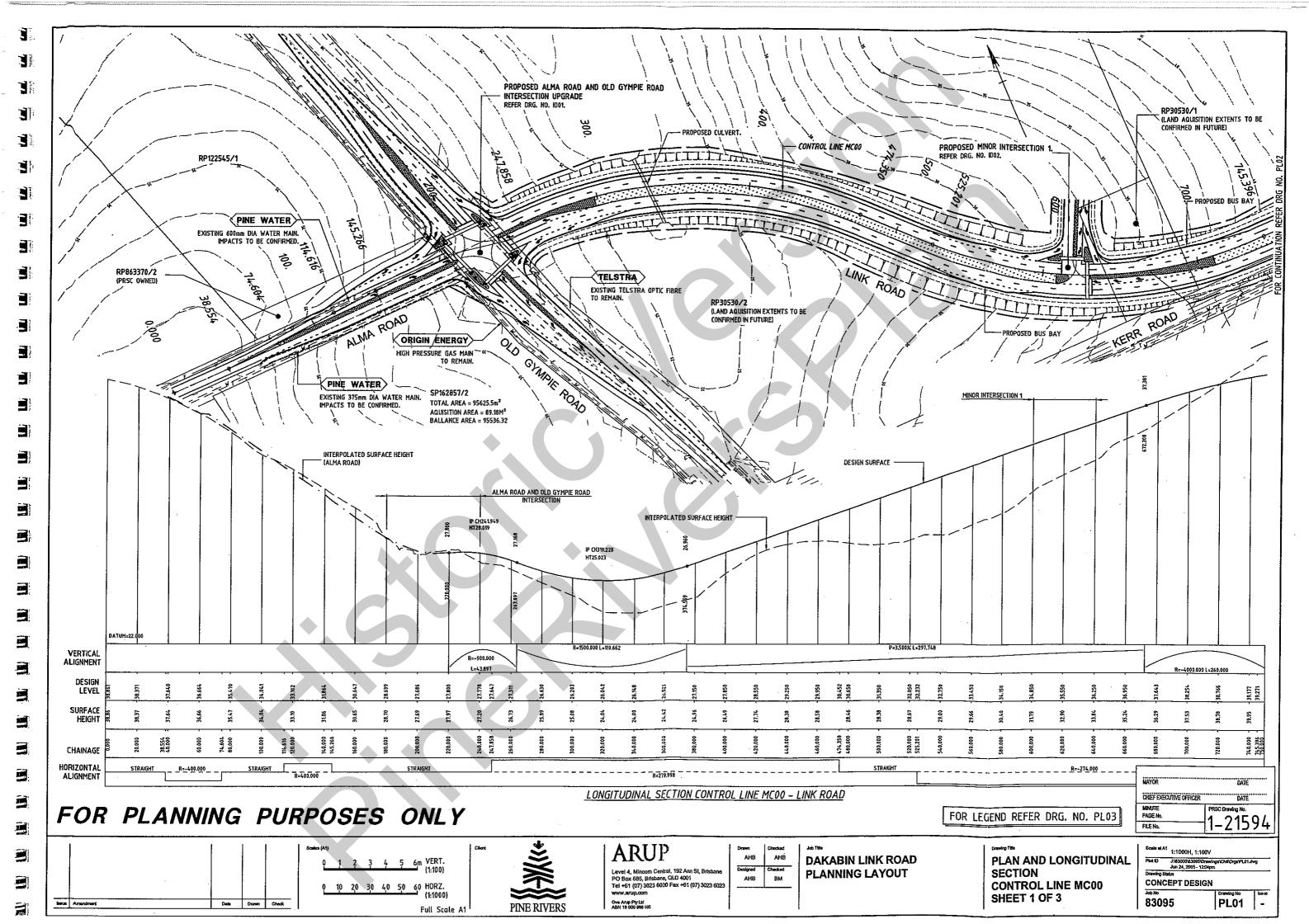
Level 4, Mincom Central, 192 Ann St, Brisbane PO Box 685, Brisbans, QLD 4001 Tel +61 (07) 3023 6000 Fax +61 (07) 3023 6023 www.anup.com On Aup Pt/Lt/ Abx 18 000 90et (55

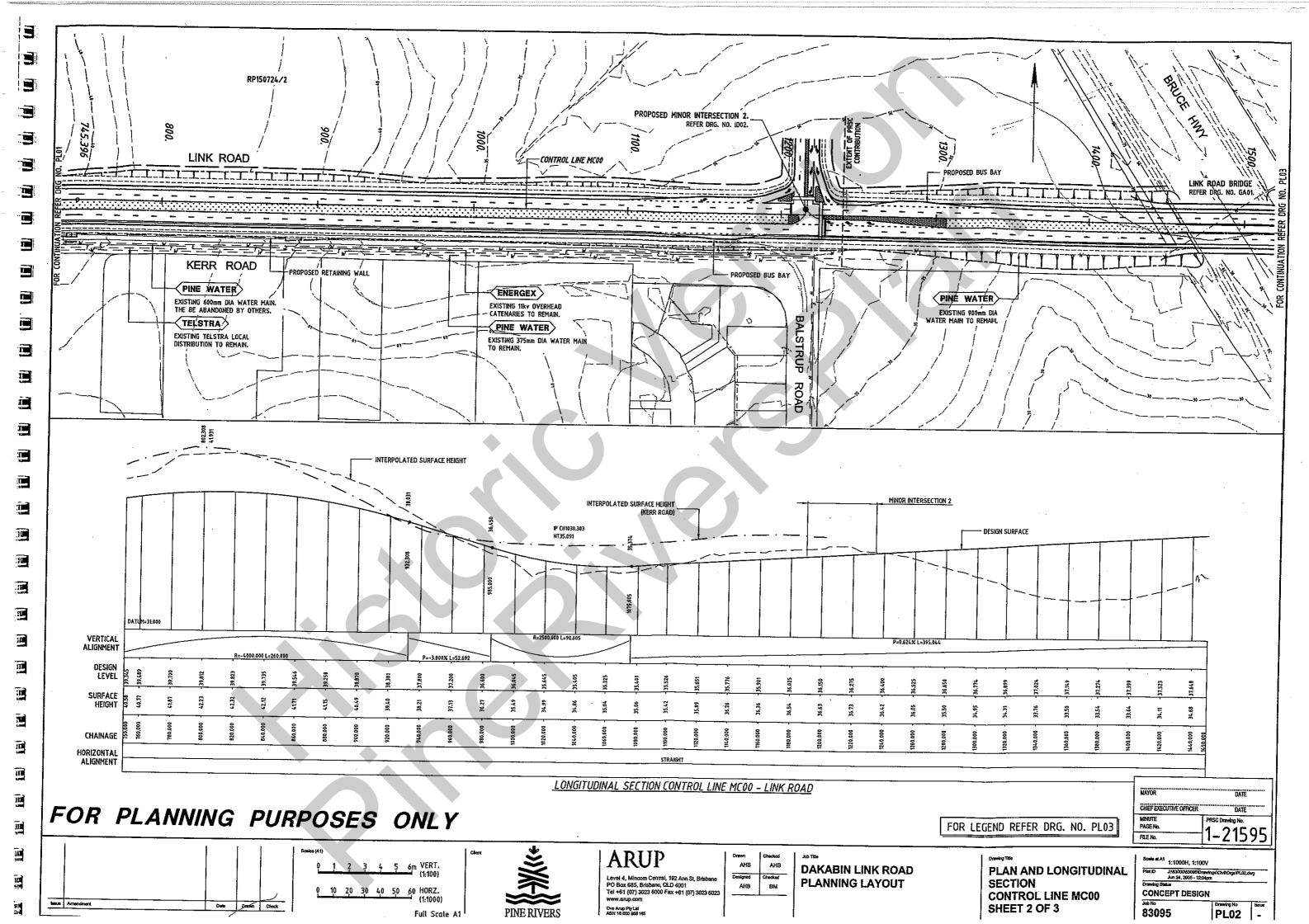
Drawn	Checked	
AHB	AHB	
Designed	Checked	
BHA	BM	

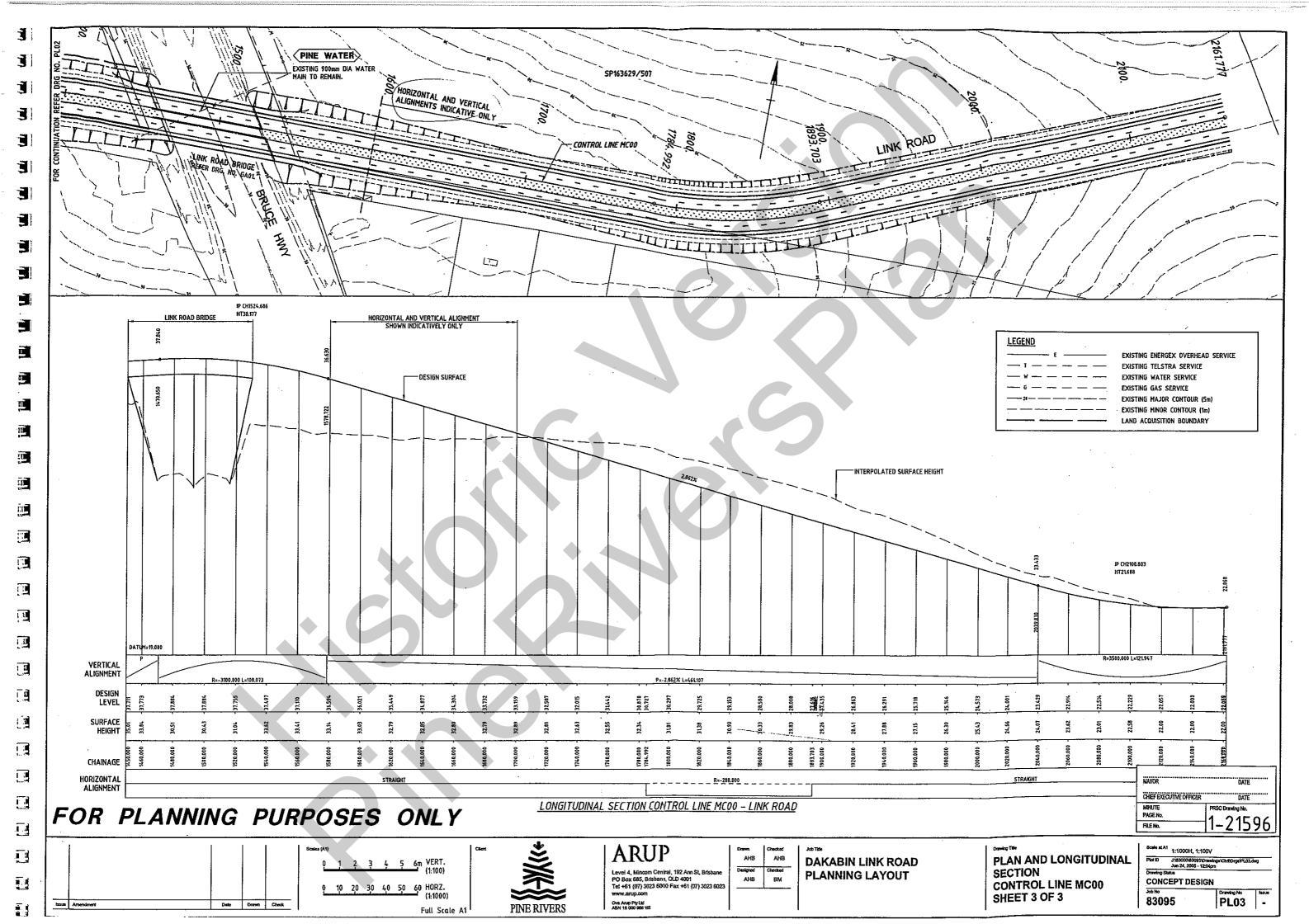
DAKABIN LINK ROAD
PLANNING LAYOUT

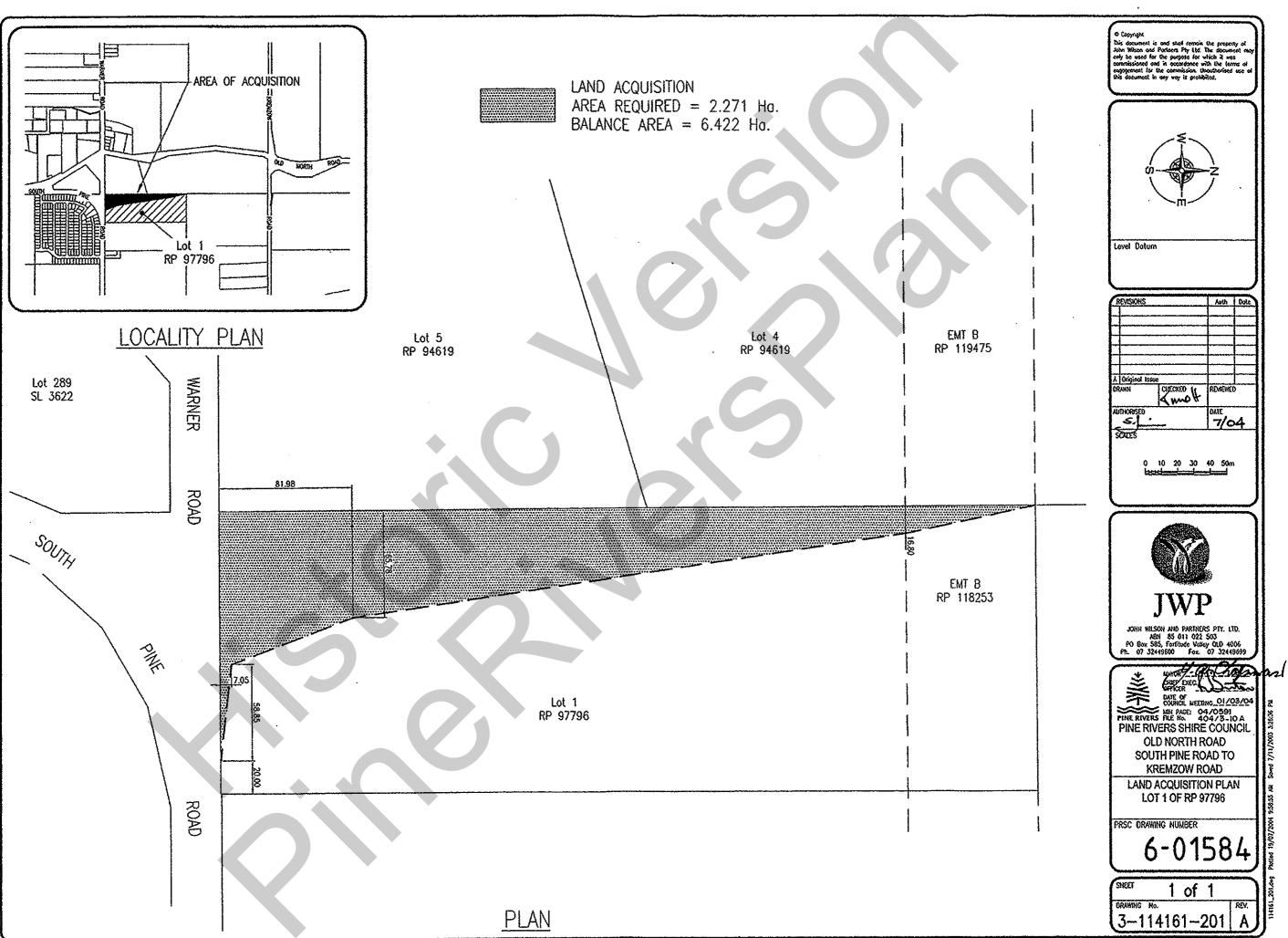
TYPICAL CROSS SECTIONS

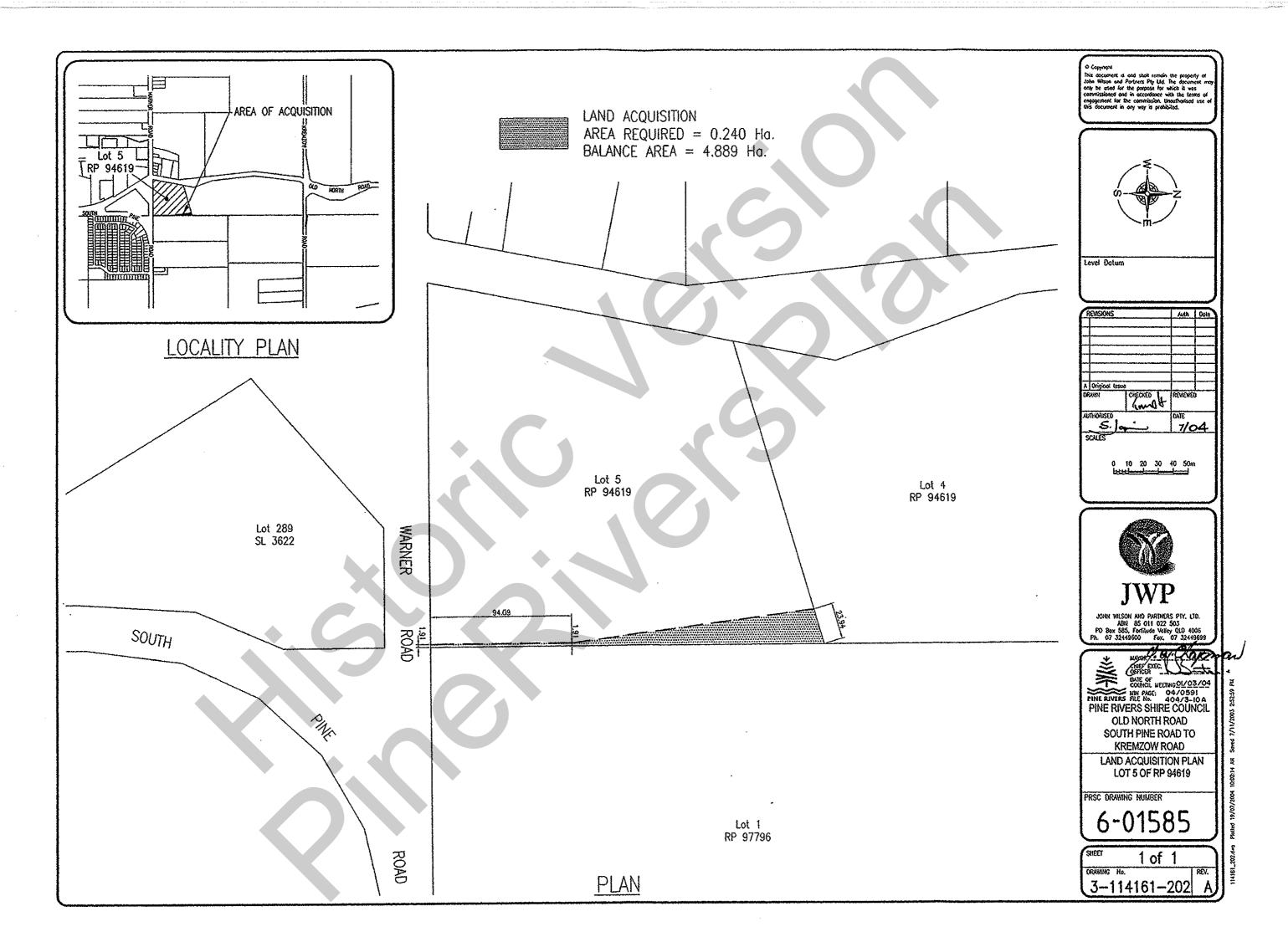
CHIEF EXECUTIVE OFFICER

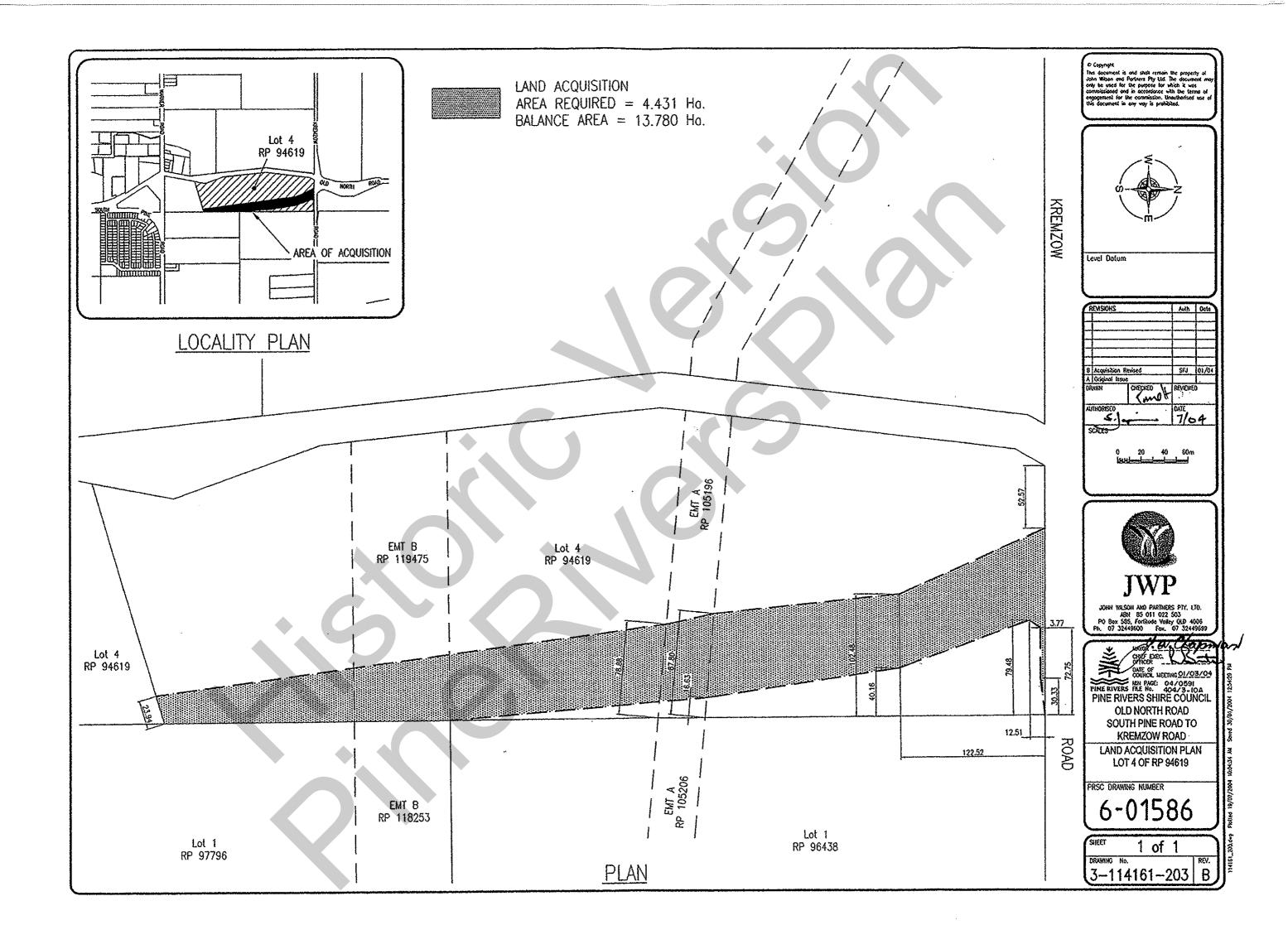


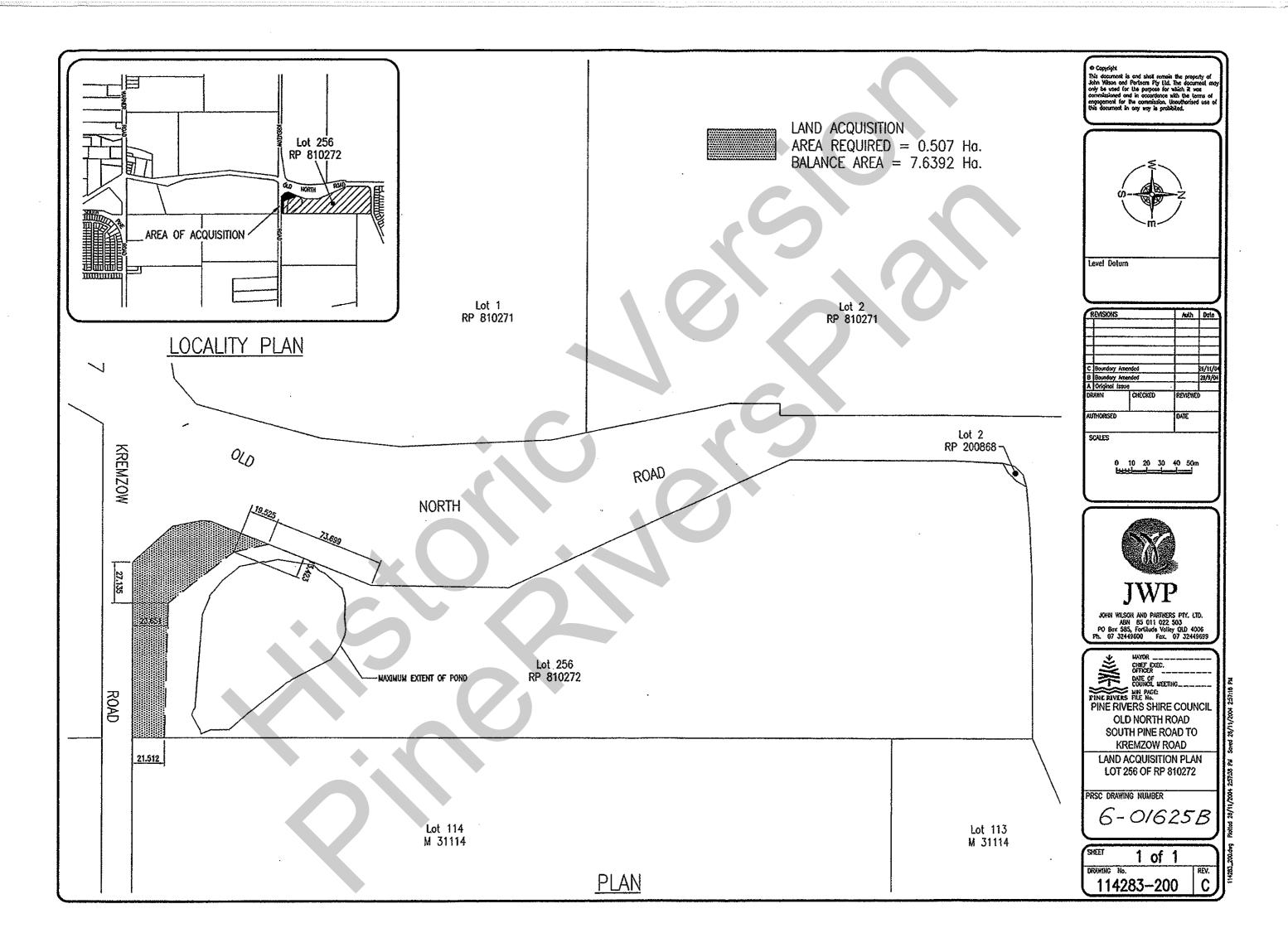


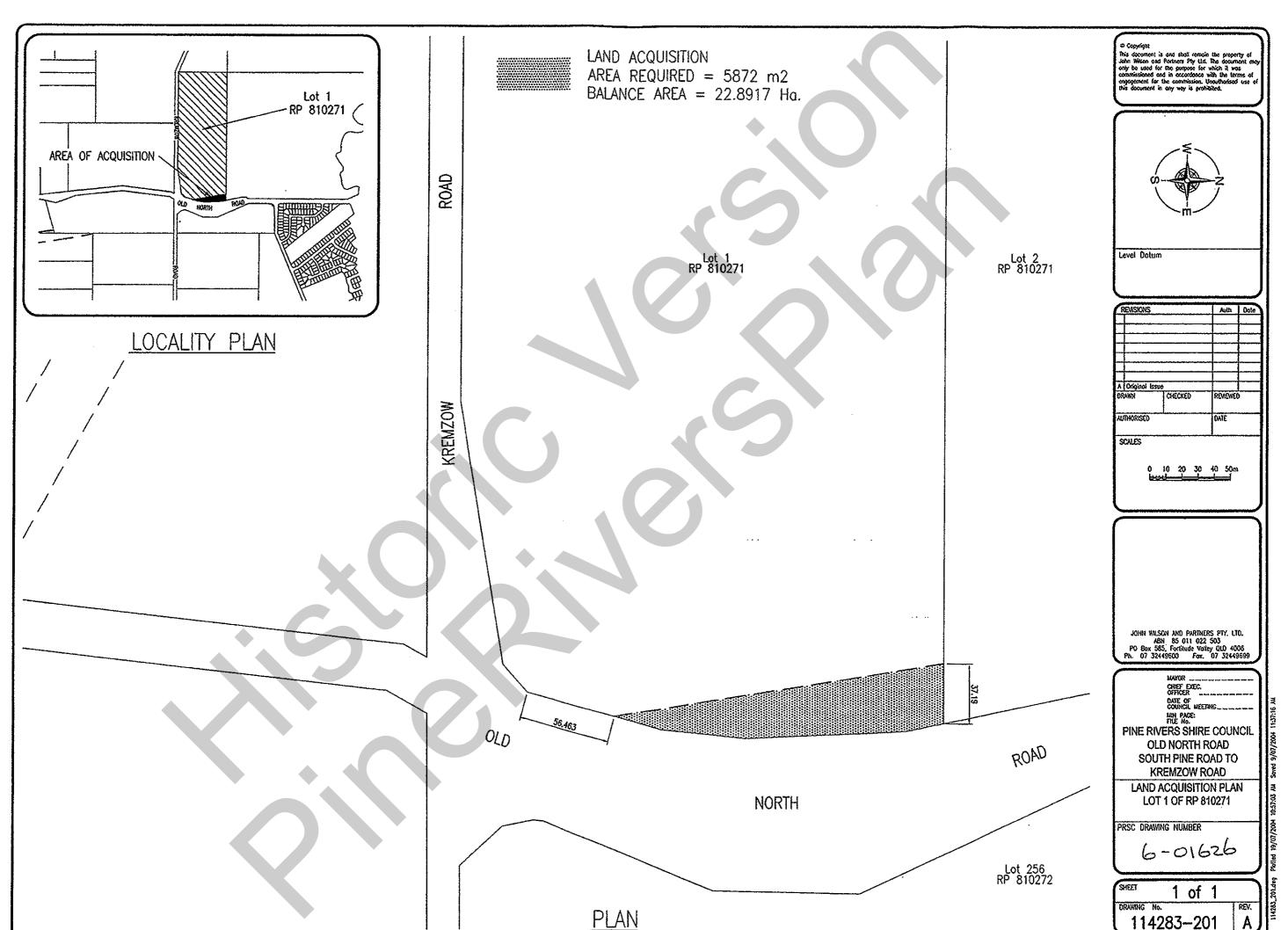




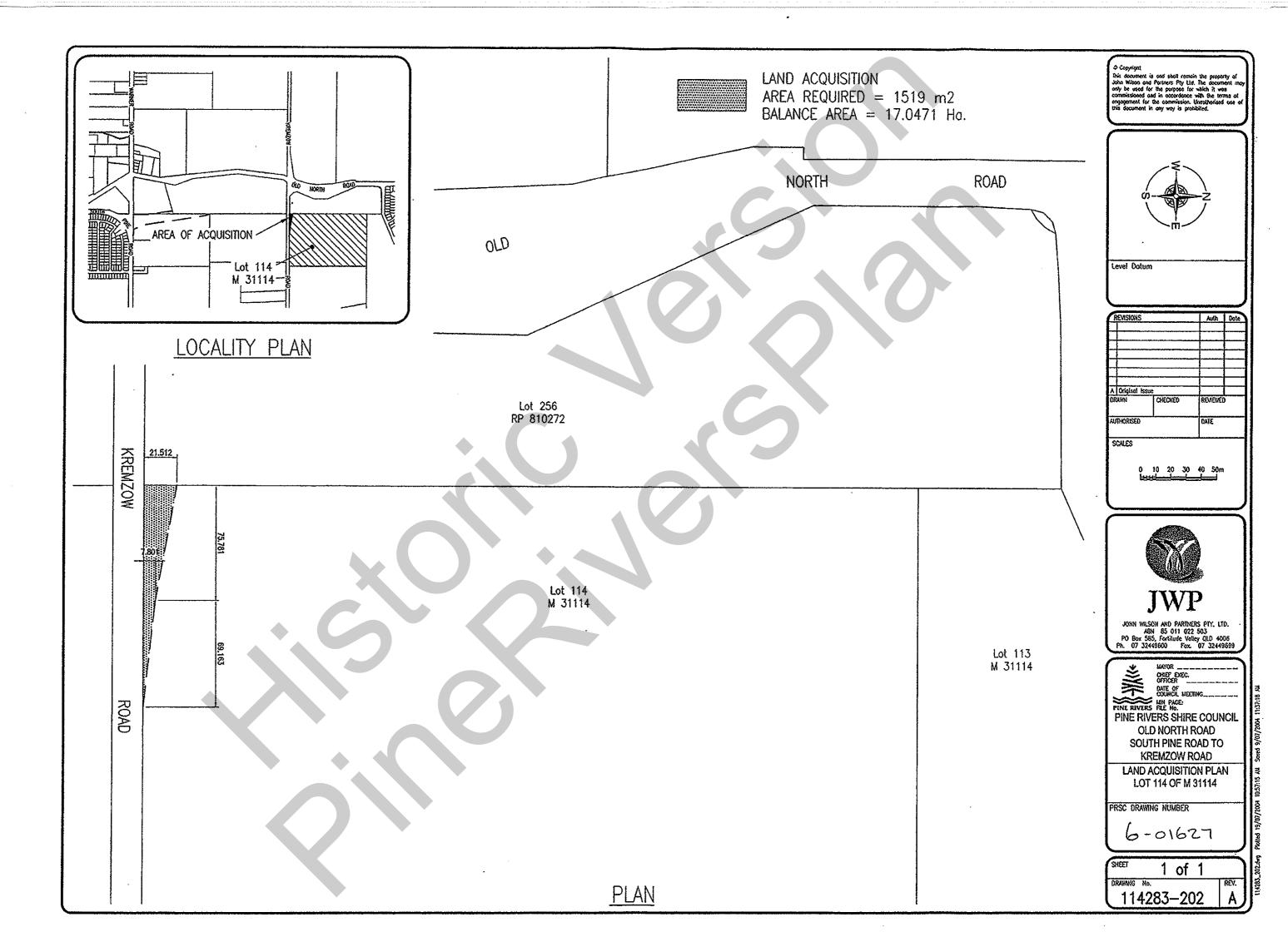


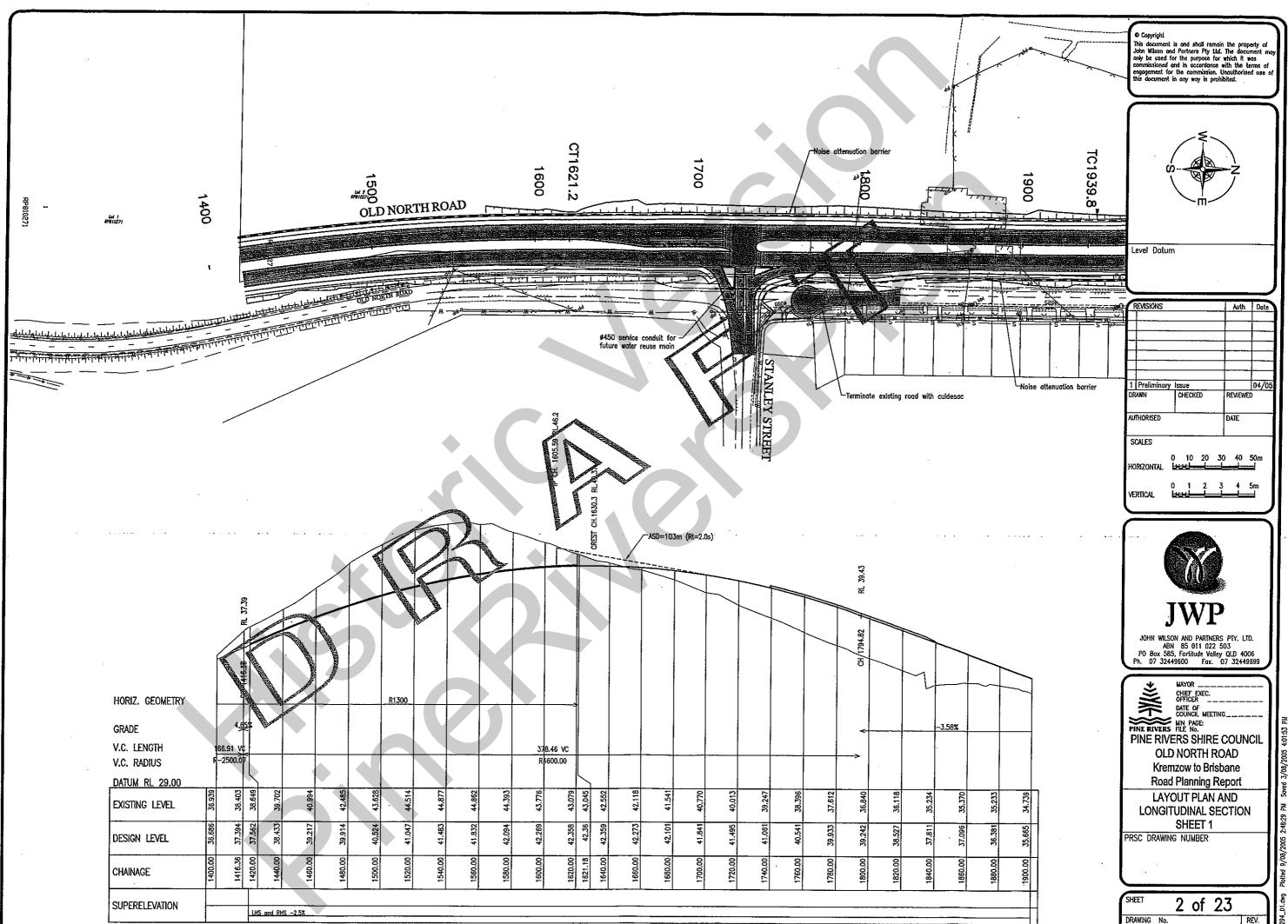


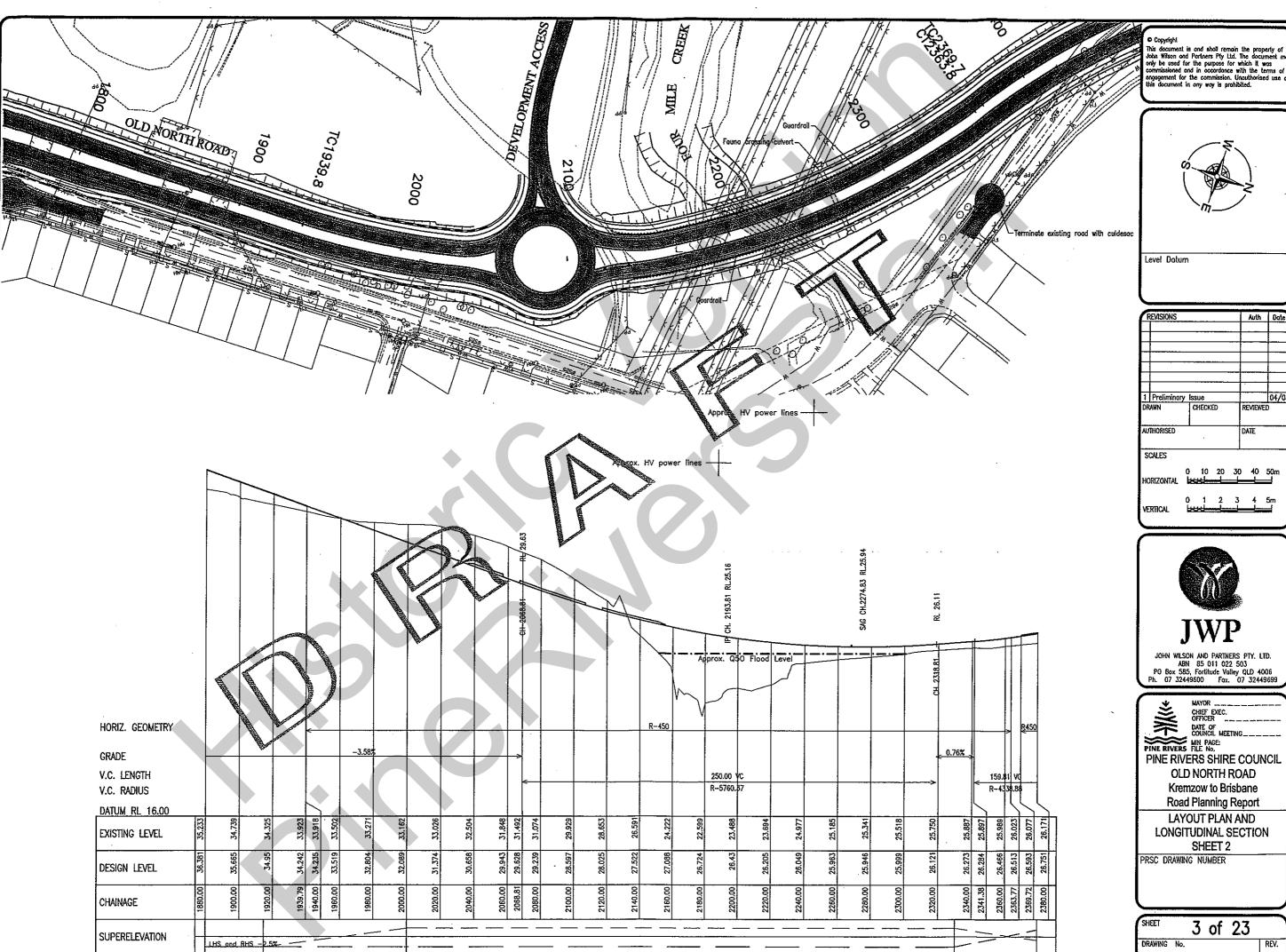




114283-201







04/05 REVIEWED DATE 10 20 30 40 50m

JOHN WILSON AND PARTNERS PTY. LTD. ABN: 85 011 022 503 PO Box 585, Fortitude Valley QLD 4006 Ph. 07 32449600 Fox. 07 32449699

OLD NORTH ROAD Kremzow to Brisbane

LAYOUT PLAN AND

