

Parking Subordinate Local Law 2023

Moreton Bay City Council Parking Subordinate Local Law 2023

Contents

	Page
Part 1	Preliminary
1	Short title2
2	Object2
3	How object of Subordinate Local Law is to be achieved2
4	Authorising Local Law2
5	Definitions2
Part 2	Parking contrary to parking restriction
6	Parking approvals issued by local government—Authorising Local Law s 10 2
Part 3	Declaration of parking areas for the TORUM Act
7	Declaration of off-street regulated parking areas—Authorising Local Law, s 27 3
Part 4	Minor traffic offence infringement notice penalties
8	Infringement notice penalty amounts—Authorising Local Law s 41
Schedule 1	Parking Approvals (parking permits)4
Schedule 2	Parking Approvals (commercial vehicle identification labels)6
Schedule 3	Declaration of off-street regulated parking areas7
Schedule 4	Infringement notice penalty amounts for certain minor parking offences

Moreton Bay City Council Parking Subordinate Local Law 2023

Part 1 Preliminary

1 Short title

This Subordinate Local Law may be cited as the *Parking Subordinate Local Law 2023*.

2 Object

The object of this Subordinate Local Law is to supplement the *Parking Local Law 2023* (*Authorising Local Law*) which regulates parking within the local government area.

3 How object of Subordinate Local Law is to be achieved

The object of this Subordinate Local Law is to be achieved by providing for-

- (a) with respect to parking approvals—
 - (i) the persons to which a parking approval may be issued; and
 - (ii) the circumstances in which a parking approval may be issued; and
 - (iii) the types of parking permits that may be issued; and
 - (iv) the type of vehicles for which a parking approval may be issued; and
 - (v) the types of commercial vehicle identification labels that may be issued; and
- (b) the establishment of off-street regulated parking areas; and
- (c) infringement notice penalty amounts for minor traffic offences.

4 Authorising Local Law

This Subordinate Local Law is made pursuant to the Authorising Local Law.

5 Definitions

- (1) The dictionary in Schedule 2 defines particular words used in that Schedule.
- (2) Where a word in this Subordinate Local Law is not defined, it has the meaning as provided for in the Authorising Local Law.

Part 2 Parking contrary to parking restriction

6 Parking approvals issued by local government—Authorising Local Law s 10

(1) For section 10(2)(a) of the Authorising Local Law, a person

prescribed in Schedule 1, column 1 may be issued with-

- (a) a parking approval in the circumstances prescribed in Schedule 1, column 3; and
- (b) a parking permit of a type prescribed in Schedule 1, column 2.
- (2) For section 10(2)(b) of the Authorising Local Law, a person may be issued with—
 - (a) a parking approval for the types of vehicles prescribed in Schedule 2, column 1; and
 - (b) a commercial vehicle identification label of the type prescribed in Schedule 2, column 2.

Part 3 Declaration of parking areas for the TORUM Act

7 Declaration of off-street regulated parking areas—Authorising Local Law, s 27

For section 27 of the Authorising Local Law, the parts of the local government area within the boundaries indicated by bold lines circumscribing the hatched areas on the maps in Schedule 3 are declared as off-street regulated parking areas.

Part 4 Minor traffic offence infringement notice penalties

8 Infringement notice penalty amounts—Authorising Local Law s 41

For section 41 of the Authorising Local Law, the infringement notice penalty amount for an offence is prescribed in Schedule 4.

Schedule 1 Parking Approvals (parking permits)

Section 6

Column 1	Column 2	Column 3 Circumstances in which a parking approval may be issued		
Person that may be issued parking approval	Type of parking permit			
A resident	Resident Parking Permit	An approval may be issued in circumstances where a person resides in a residence situated on a section of road and parking adjacent to the residence is regulated by time.		
An employee or representative of a community service organisation	Community Service Organisation Parking Permit	 An approval may be issued in circumstances where— (a) the community service organisation requires the parking approval to perform an activity which is consistent with the objects of the community services organisation; and (b) the activity is undertaken on a section of road where— (i) parking is regulated by time; and (ii) the issue of the approval would not unduly impede the flow of traffic either on the road or in the area; and (c) the vehicle to be parked is a vehicle registered in the name of the community service organisation. 		
A person, employee or representative of a business, charity or organisation undertaking an event	Temporary Parking or Special Event Parking Permit			

	<u></u>	1
		(i) parking is regulated by time; and(ii) the issue of the approval would not unduly
		impede the flow of traffic either on the road or in the area.
An employee or representative of a business undertaking	Work or Construction Zone Parking Permit	An approval may be issued in circumstances where—
building or construction activities		(a) the part of the road to which the application relates is adjacent to the site of proposed building or construction work; and
		(b) the carrying out of the building or construction work is lawful; and
		 (c) having regard to the nature of the building or construction work and the characteristics of the site of the work, it is not reasonably practical for all work activity involving vehicle loading and unloading and associated vehicle movements to be confirmed within the site.
An employee, contractor or agent of the local government	Local Government Works Parking Permit	An approval may be issued in circumstances where the person is parking a vehicle or vehicles—
		(a) for the purpose of carrying out work for or on behalf of the local government; and
		(b) in the course of carrying out their duties on behalf of the local government.

Schedule 2 Parking Approvals (commercial vehicle identification labels)

Section 6

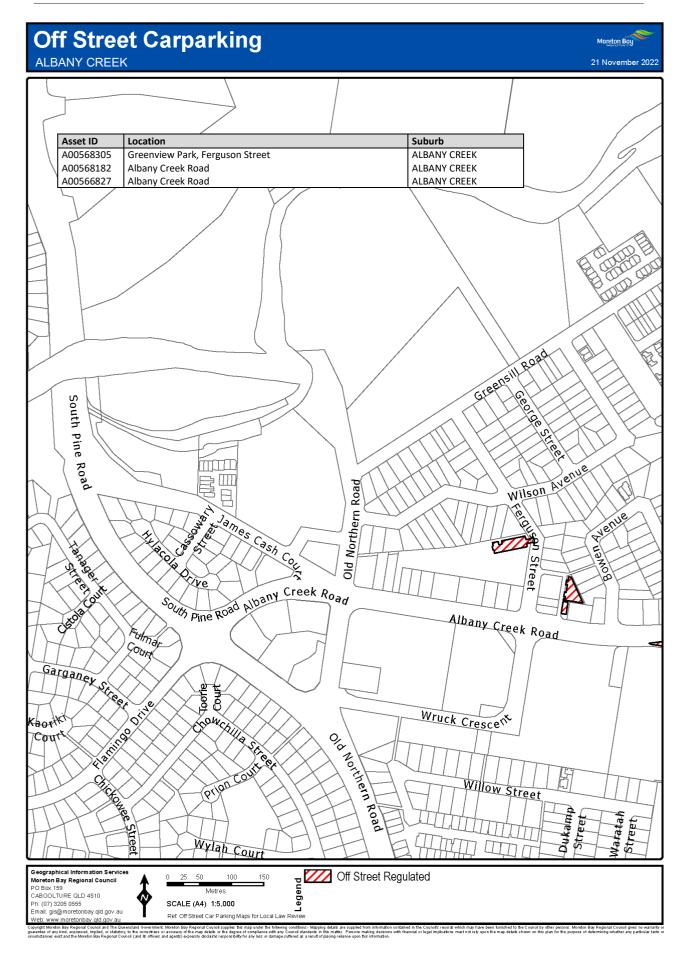
Definitions for Schedule 2

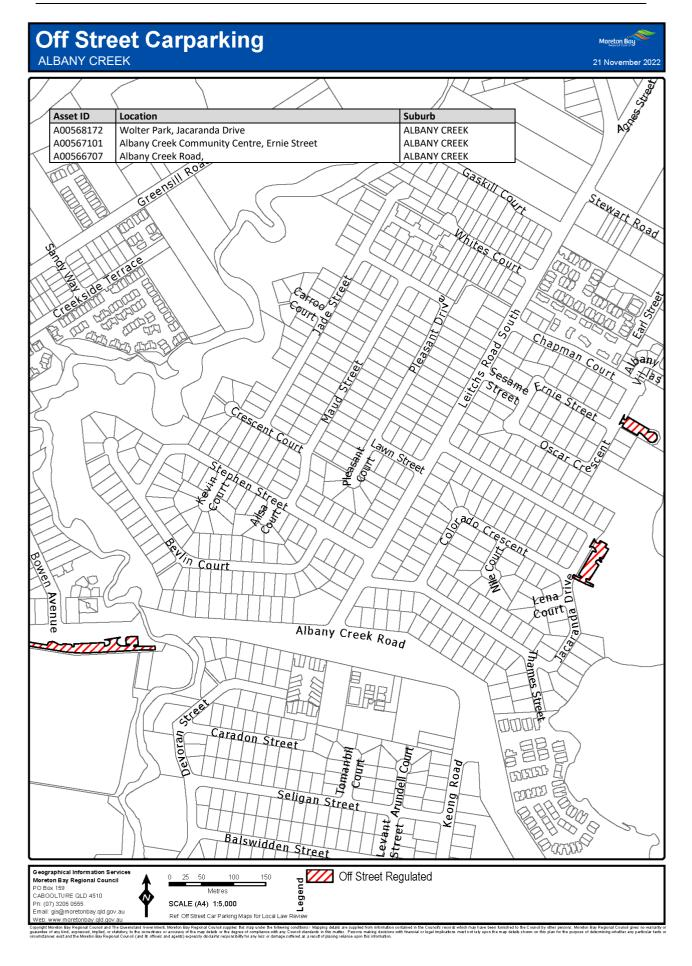
commercial vehicle has the same meaning as in the TORUM Act.

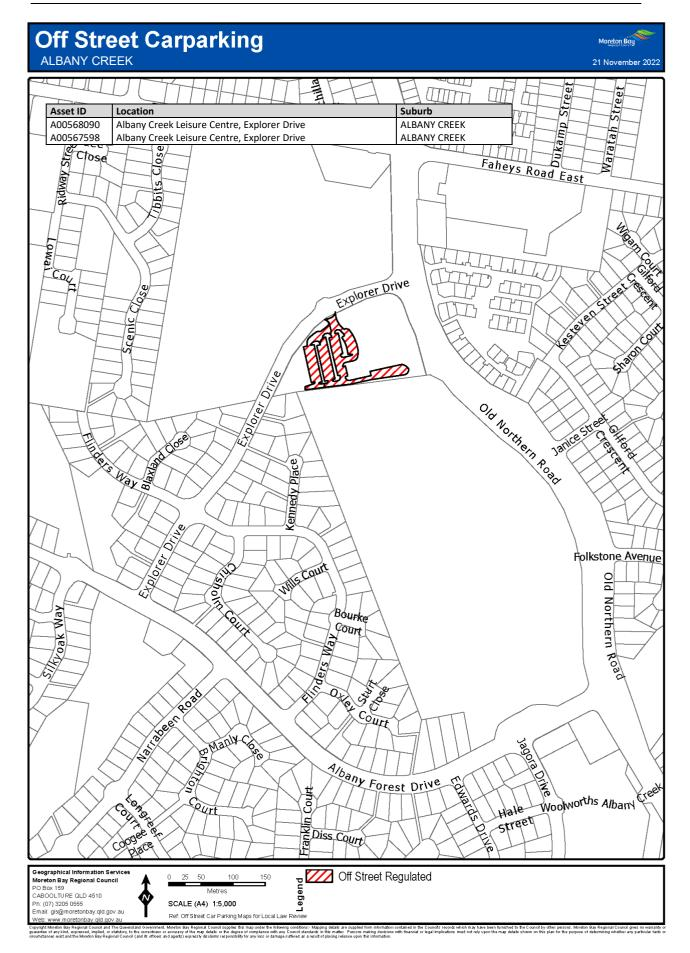
Column 1 Types of vehicles for which parking approval may be issued	Column 2 Types of commercial vehicle identification labels that may be issued
Commercial vehicle	(1) Commercial passenger vehicle
Any vehicle that is permanently sign written so as to clearly indicate to the local government that the vehicle is being used in connection with a commercial business	(2) Commercial goods vehicle

Schedule 3 Declaration of off-street regulated parking areas

Section 7

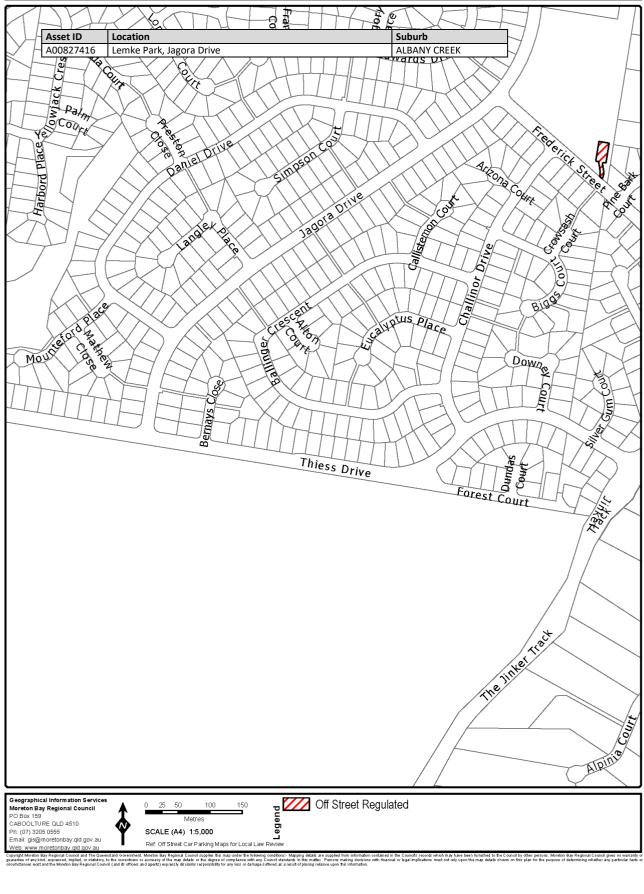


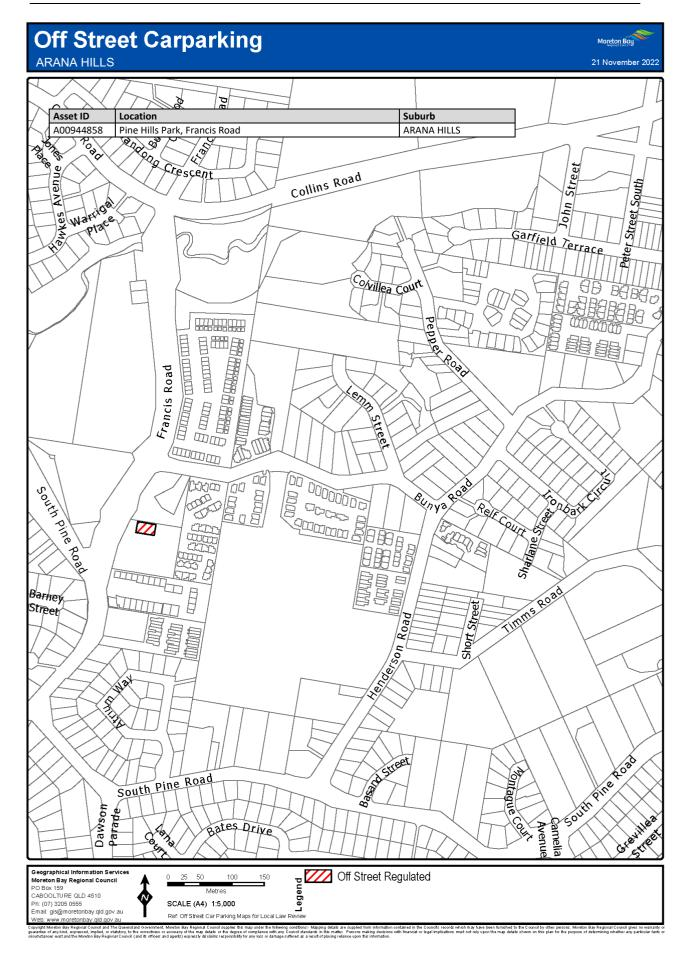


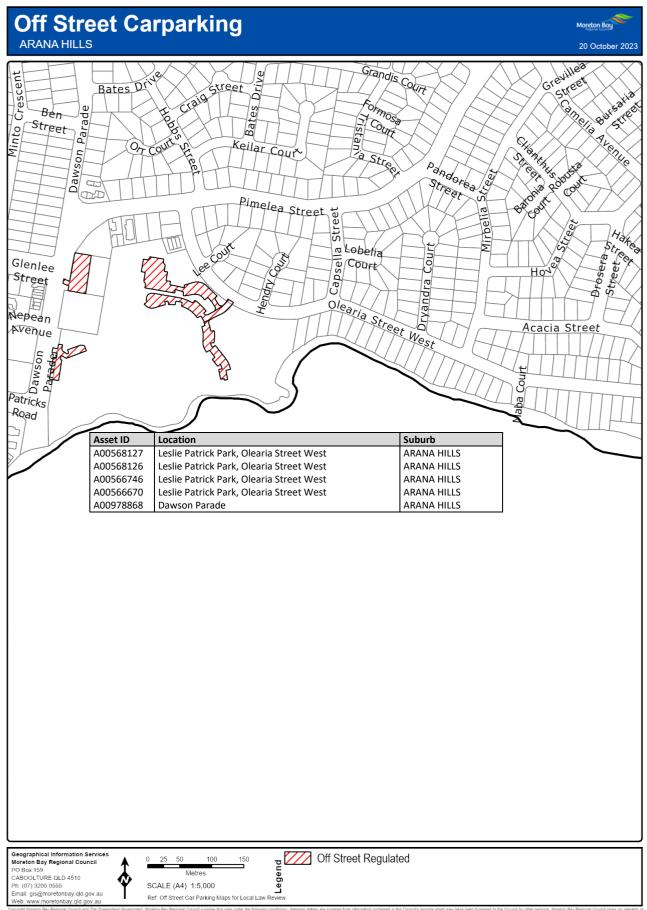




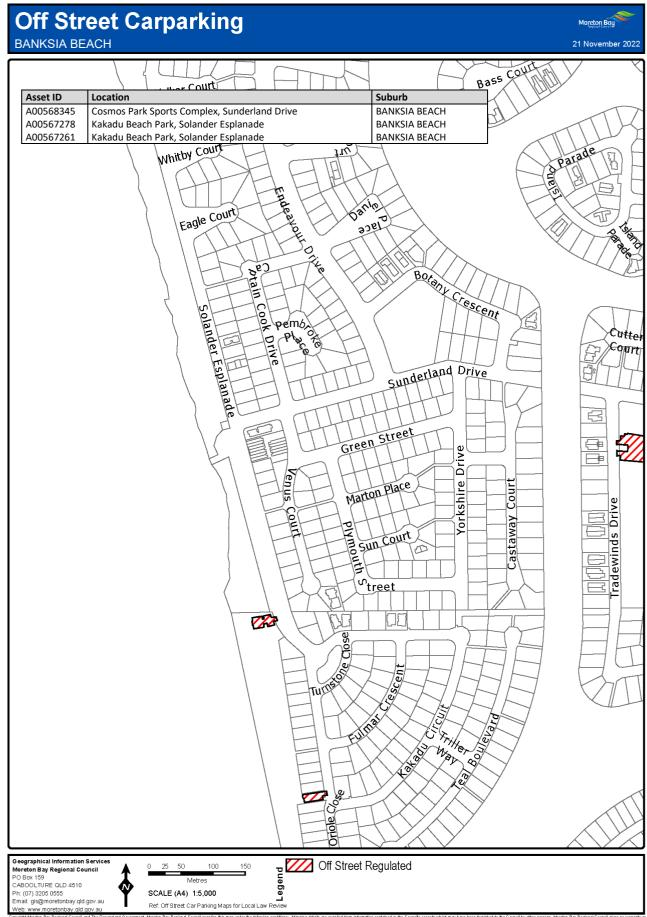




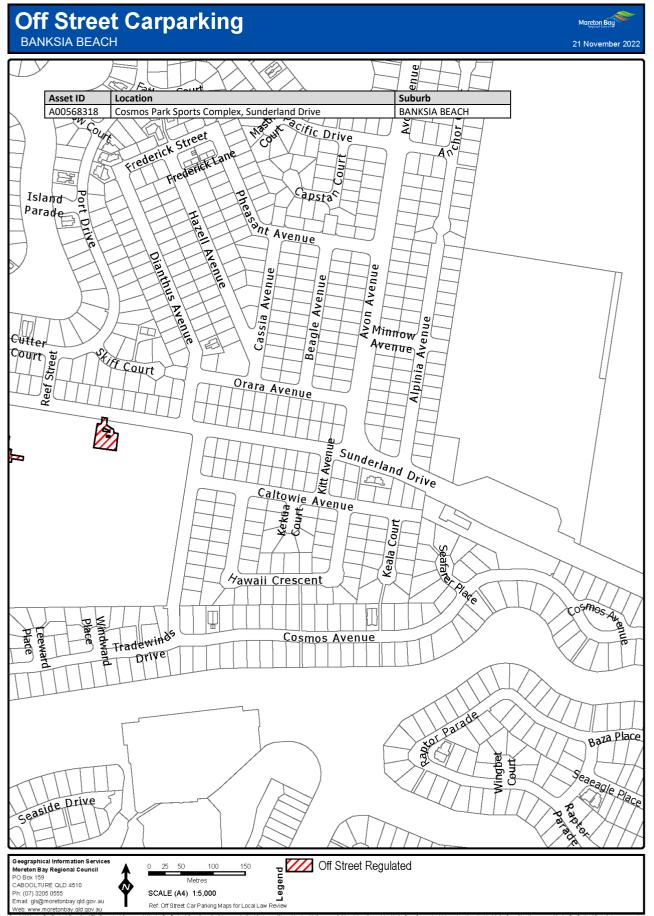




Capyoint Newton Say Regional Council and The Caunaria downment. Mention Say Regional C



Copyright Mineton Bay Regional Council and The Queensland Overstment, Moreton Bay Regional Council supplies this map under the following conditions: Mapping details are supplied from information contained in the Council's records which may have been tunished to the Council by other persons. Moreton Bay Regional Council gives no warranty or guarantee of any kind, expressed, implied, or staddorp, to the council by other persons. Moreton Bay Regional Council gives no warranty or origination and the Moreh Bay Regional Council and the fines and getter Departs details in the mage streted at a result of product with finandial or legal implicators must not rely upon the may details shown on this plan for the purpose of determining whether any particular factor originations and the Moreh Bay Regional Council and the fines and getter Departs details from any finance strete at a are supplied from mash.

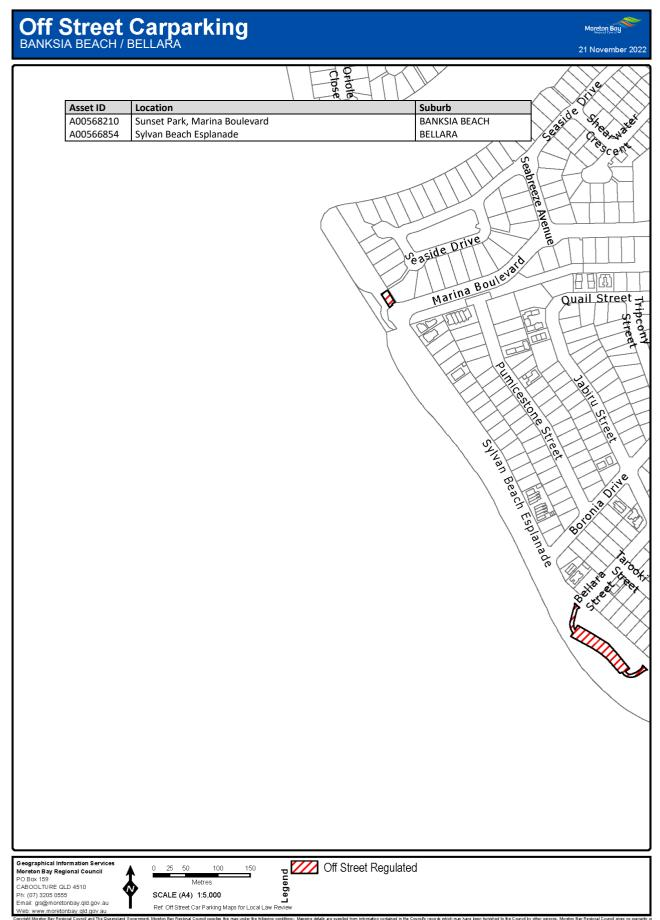


Copyright Mordon Bay Regional Council and The Queensland Overenment. Moreton Bay Regional Council supplies this map under the tolowing conditions: Mapping details are supplied from information contained in the Council records which may have been finnished to the Council by other persons. Moreton Bay Regional Council agrees no wantanty or guarantee of any kind, expressed, implied, or statistics, the concenters or accouncy of the map details or the degree of compliance with any Council adretation in thatte: Person making decisions with financial or legal implications matt not rely upon the map details shown on this plan for the purpose of detamining whether any particular factor or commandance exist and the Moreho Bay Regional Council Council agrees of detamining whether any particular factor commandance exist and the Moreho Bay Regional Council and the Bay Begional Council agree at the statistic of the maths.

Off Street Carparking BANKSIA BEACH

Asset ID	Location	1	Suburb	
A00958929 A00955074 A00955073 A00955072 A00955071 A00955070	Bribie Island Community Arts of Bribie Island Community Arts of	Centre, Sunderland Drive Centre, Sunderland Drive Centre, Sunderland Drive Centre, Sunderland Drive	BANKSIA BEACH BANKSIA BEACH BANKSIA BEACH BANKSIA BEACH BANKSIA BEACH BANKSIA BEACH	
A00955069 A00955068 A00568110	Bribie Island Community Arts Bribie Island Community Arts	Centre, Sunderland Drive Centre, Sunderland Drive	BANKSIA BEACH BANKSIA BEACH BANKSIA BEACH	
Sunderland Driv Cosmos Avenue Baza place Seaeagte		Dierrend Drive		
Geographical Information Services Moreton Bay Regional Council	0 25 50 100 150	off Street Regulated 🗾 ج		
PO Box 159 CABOOLTURE QLD 4510 Ph: (07) 3205 0555 Email: gis@moretonbay.qld.gov.au Web: www.moretonbay.qld.gov.au	Metres SCALE (A4) 1:5,000 Ref. Off Street Car Parking Maps for Local Law	v Review		

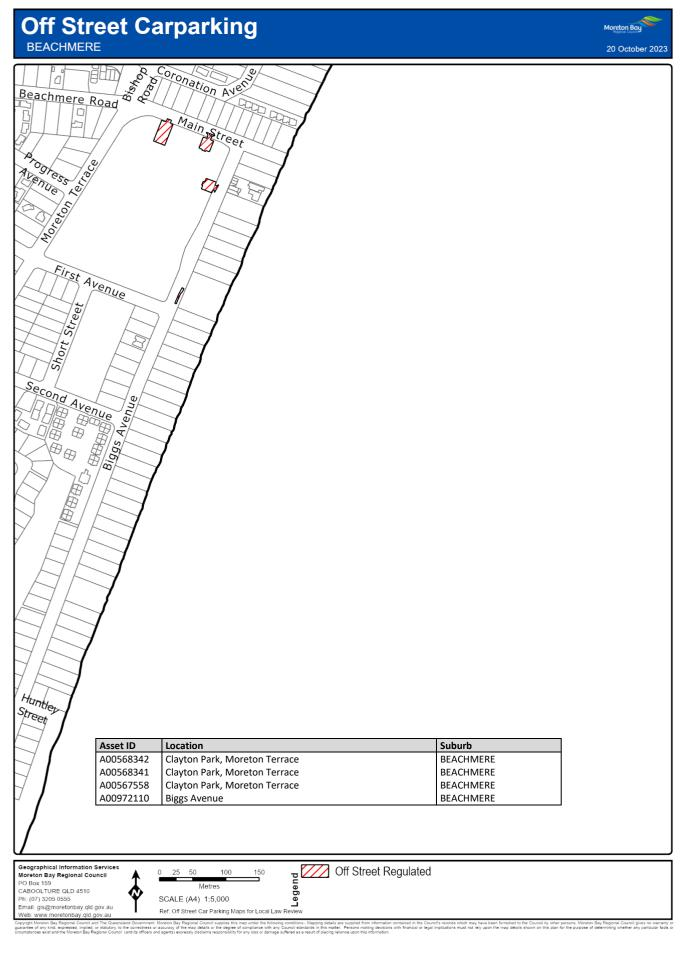
Copyright Moreton Bay Regional Council and The Queenstand Government. Moveton Bay Regional Council supplies this map under the tollowing conditions: Mapping details are supplied from information contained in the Council's records which may have been functioned to the Council by other persons. Moveton Bay Regional Council gives no warranty or guarantee or any kind, sequested, implied, establisty: bit he omethese or accuracy of the map details are supplied from information contained in the Council sequested from the sequest bit and the second Bay Regional Council and the State State State and the State Sta



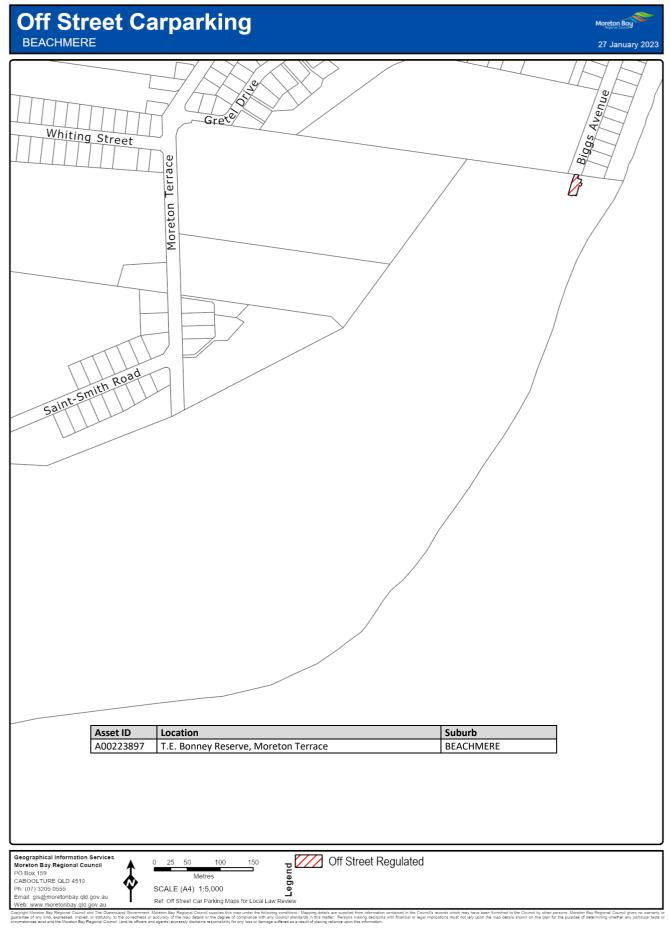
ght Moreton Bay Regional Council and The Queensland Overnment. Moreton Bay Regional Council supplies this map under the tollowing conditions: Mapping defails are supplied from information contained in the Council second which may have been timished to the Council by other persons. Moreton Bay Regional Council gives no warranty or been of anythick, expressed, mploid, vs statutory, to the contenders or a social system or the map details are supplied from information contained in the Council second anythic or a social system or the plane of a social statutor in the matter. Description of the plane of the map details of the map details or the map details are supplied from information contained in the council responsibility of the map details are or a social system or the plane of the matter details and the matter of the map details are or a social system or the plane of the matter details are or a social system or the plane of the map details are or a social system or the plane of the map details are or a social system or the plane of the map details are or a social system or the system of the system or the



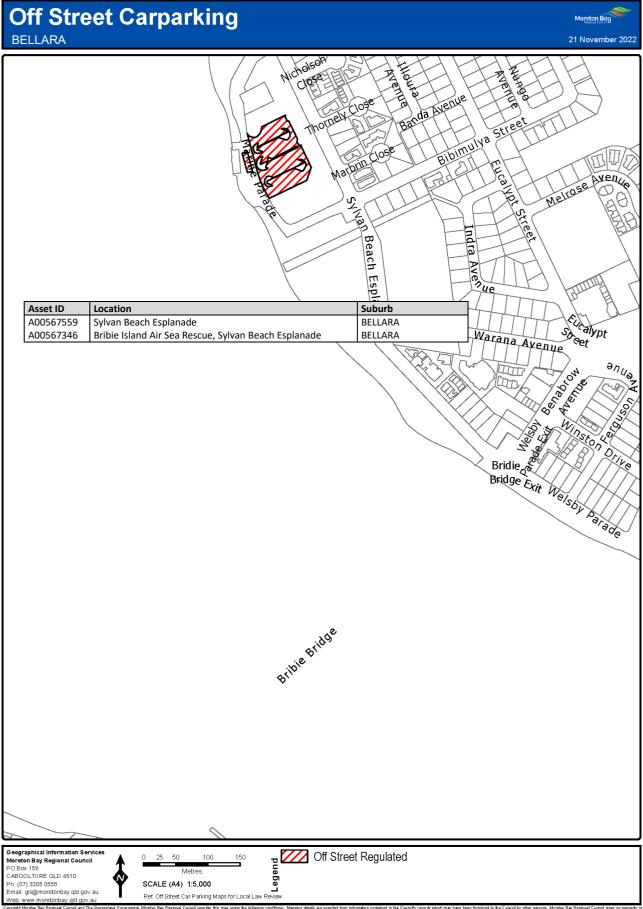
pright Moreton Bay Regional Council and The Queensiand Government. Moreton Bay Regional Council supplies this map under the following conditions - Mapping details are supplied from information contained in the Council's records which may have been fumibiled to the Council by other persons. Moreton Bay Regional Council gives no warranty or nambers with and the Moreton Bay Regional Council and the dages of companies with any Council stantanci in this mater. Persons making details in this mater. Persons making details into an active of generating the stantance with any Council stantance with any Event and a second provide and a secon



Bay Regional Council supplies this map under the following conditions. Mapping details are supplied from information contained in the Council's records which may have been furnished to the Council by other persons. Morelon Bay Regional Council gives no samanity or of the map details or the degree of compliance with any Council standards in this matter. Persons making decisions with functial or legal implications must not rely upon the map details shown on this plan for the purpose of determining whether any particular facts or jecretary discularies reportability for my loss of damage staffed as a set actif planing related upon this mode. ight Moreton Bay Regional Council and The C ntee of any kind, expressed, implied, or statut istances exist and the Moreton Bay Regional C ry, to the co

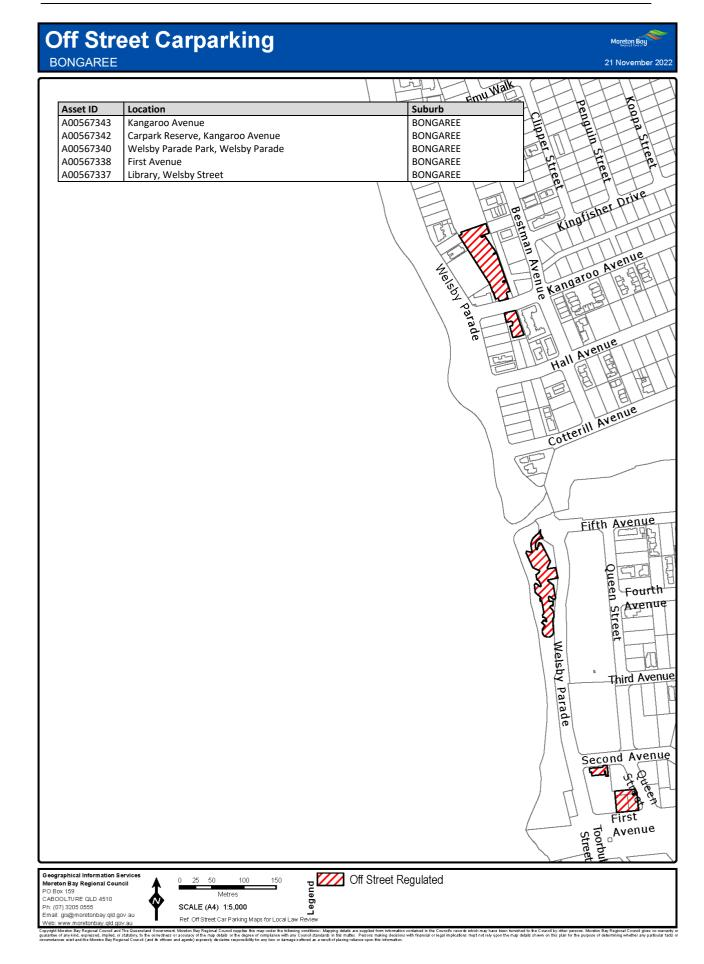




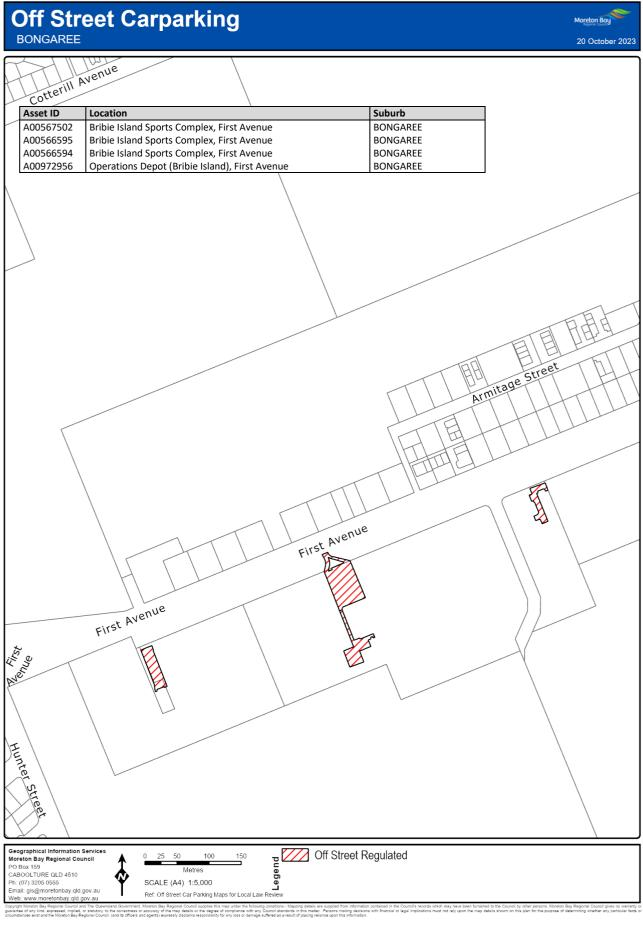


opyroper serveron Exp Regional Councel and the Userentiand Government, Moveton Exp Regional Councel supplies this may under the following conditions: Mapping datals are supplied from information contained in the Councel server which may have been functioned to the Council by other persons. Moveton Exp Regional Councel gives no wannately or auxiliaries of any hird, espressel, myles, ar studienty, to be enclosed or a server service and enclosed and the mandal or legal implications maint not and at any attribute of an article of a





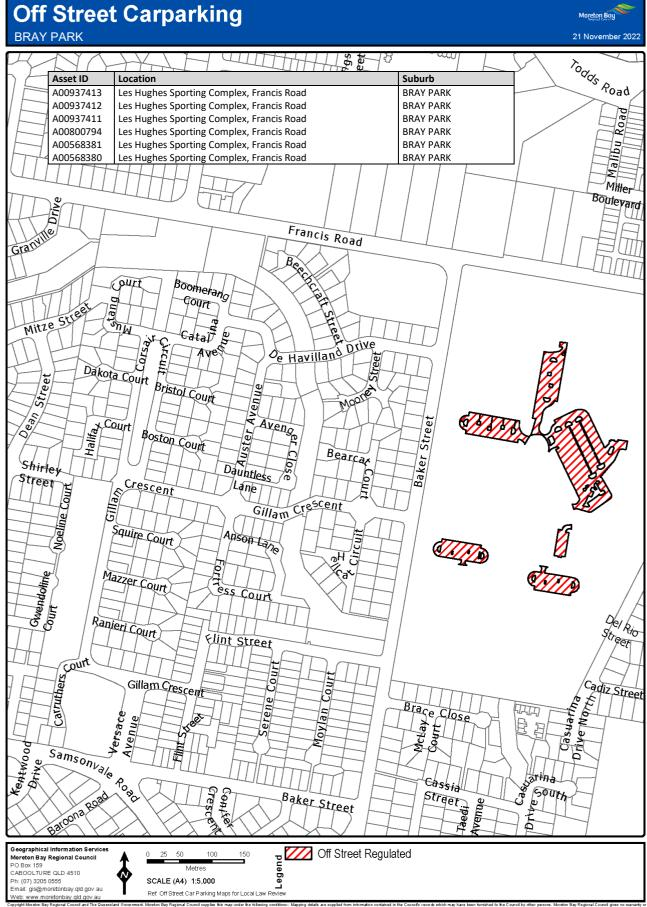




ght Moreton Bay Regional Council and The Queensland Go tee of any kind, expressed, implied, or statutory, to the con stances exist and the Moreton Bay Regional Council (and it:

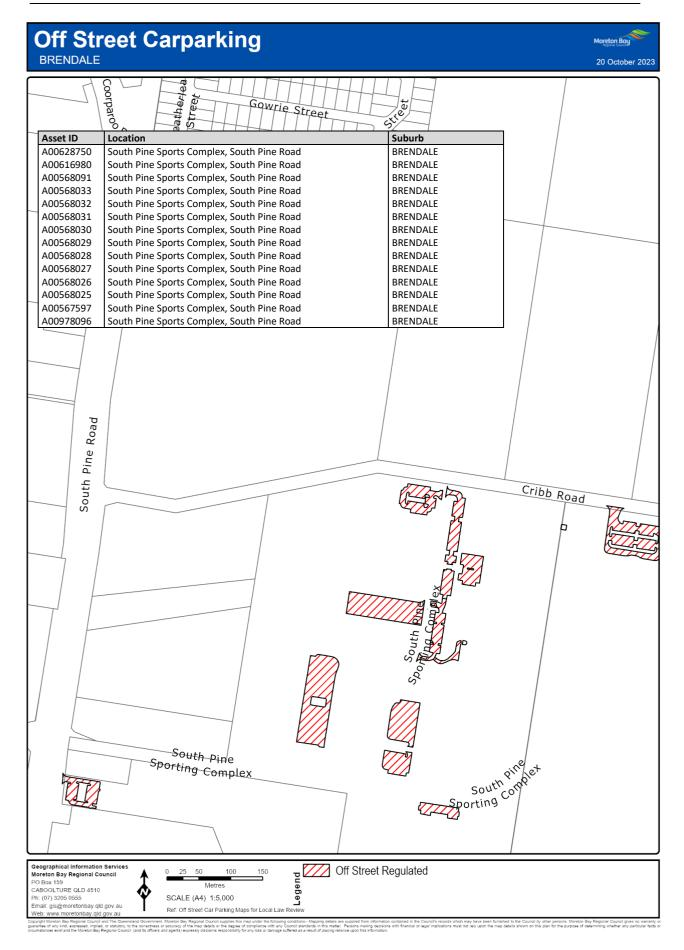
ff Street NGAREE	Carparking			Moreton Bay
Asset ID A00592273	Location Conservation Park, Tully Street		Suburb BONGAREE	-
			L	
				Re
				id Bee
	\backslash	\backslash		Red Beach Road
				oad
				R.
				Star The second second
			<	
cal Information Services y Regional Council	0 25 50 100 150	و Off Street Regulate	ed	
) IRE QLD 4510 05 0555 moretonbay.qld.gov.au noretonbay.qld.gov.au	Metres SCALE (A4) 1:5,000 Ref. Off Street Car Parking Maps for Local Law	Off Street Regulate		

Copyright Moreton Bay Regional Councel and The Questatand Government. Moreton Bay Regional Councel applies the map under the following conditions: Mapping details are supplied from information contained in the Councel's records which may have been turnished to the Council by other persons. Moreton Bay Regional Councel applies the map under the following conditions: Mapping details are supplied from information contained in the Councel's records which may have been turnished to the Council by other persons. Moreton Bay Regional Councel applies the map table shows on this plan for the mapter with any Council turnished to the Council by other persons. Moreton Bay Regional Councel applies the mapter with any Council turnished to the matter matter of council by other tables of the matter any particular tables quinting whicher any particular tables quinting whicher any particular tables quinting which are any particular tables quin



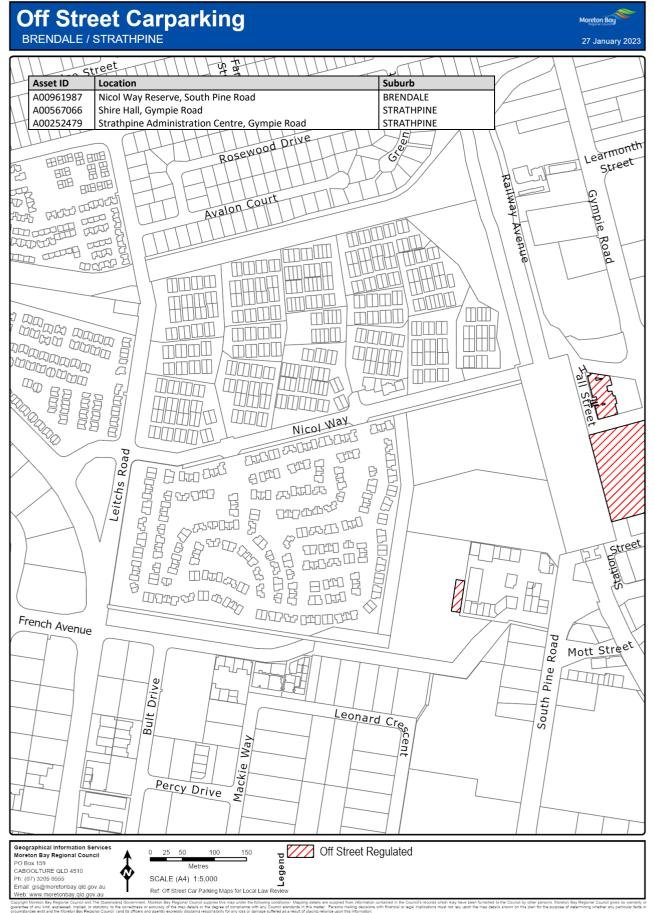


 Napping details are supplied from information contained in the Council's records which may have been furnished to the Council by other persons. Moreton Bay Regional Council gives no warranty or darks in its matter. Persons making decisions with familiable implications must not rely upon the map details shown on this plan for the purpose of determining whether any particular facts or result of placing relative spon this information. Copyright Moreton Bay Regional Council and the subversion cover guarantee of any kind, expressed, implied, or statutory, to the correct circumstances exist and the Moreton Bay Regional Council (and its off



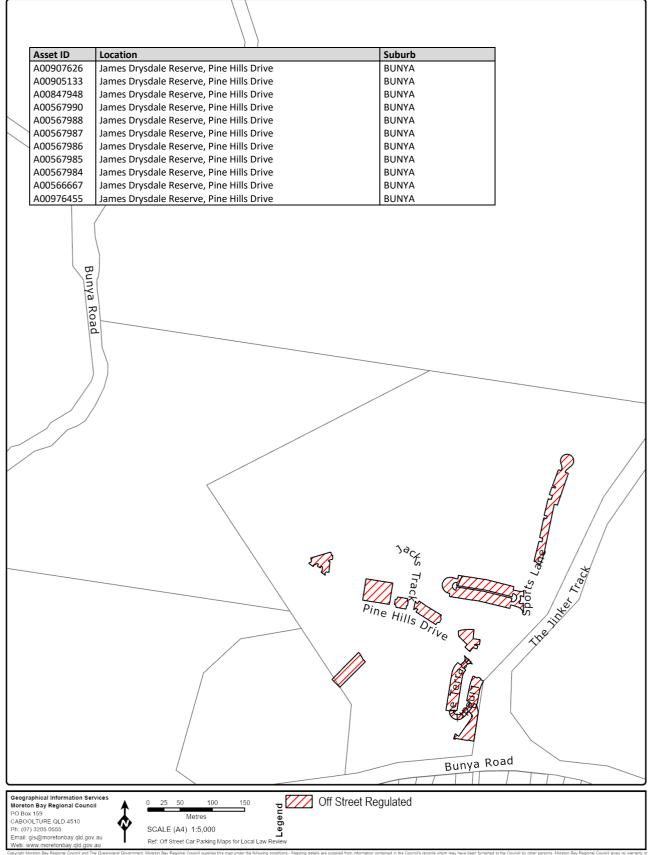


lowing conditions-. Mapping details are supplied from information contained in the Council's records which may have been furnished to the Council by other persons. Moreton Bay Regional Council gives no warrently on any Council standards in this matter. Persons making decisions with financial or legal implications must not rely upon the map details shown on this plan for the purpose of determining whether any particular feets or age suffered as a result of planing micro-conting in financial. yright Moreton Bay Regional Council and The Queensland Government. A antee of any kind, expressed, implied, or statutory, to the correctness or i instances exist and the Moreton Bay Regional Council (and its officers and



ght Moreton Bay Regional Council and The tee of any kind, expressed, implied, or stat the sector Bay Regional Bay Regional Council supplies this map under the following conditions:
 of the map details or the degree of compliance with any Council state

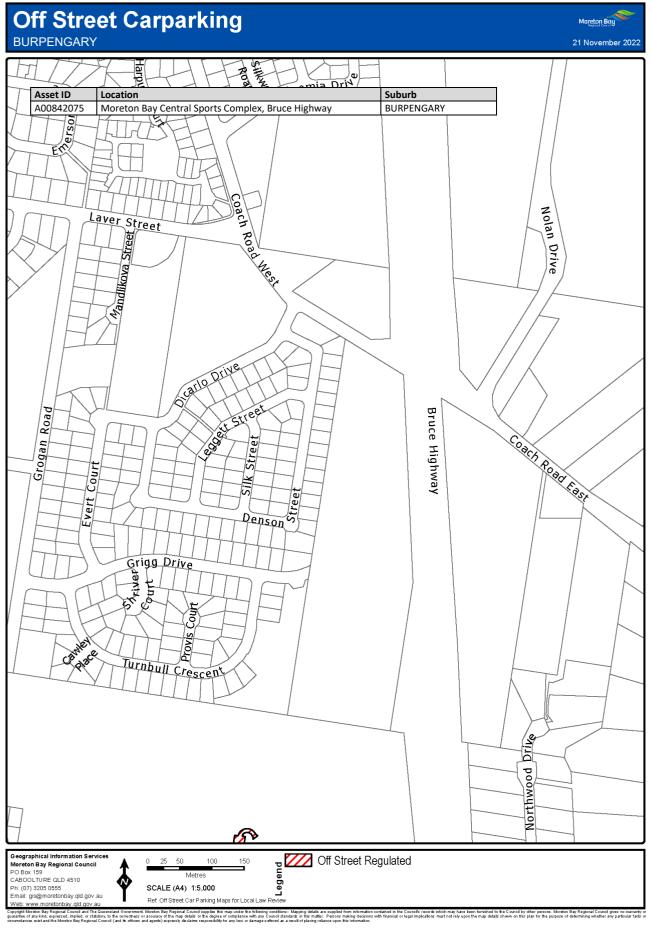
Off Street Carparking



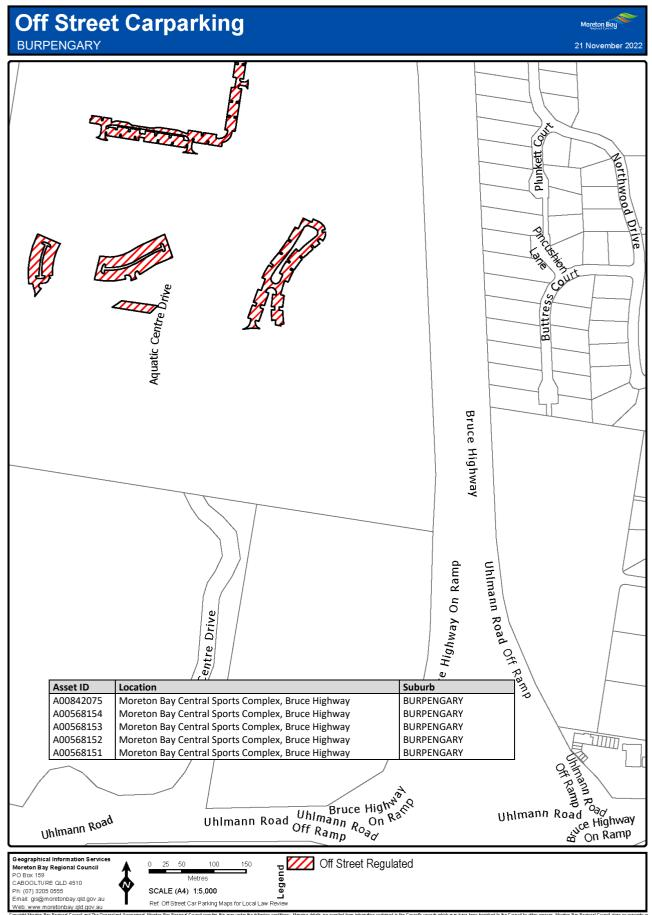
Carging the forein Bin Regional Council and the Council and th

Moreton Bay

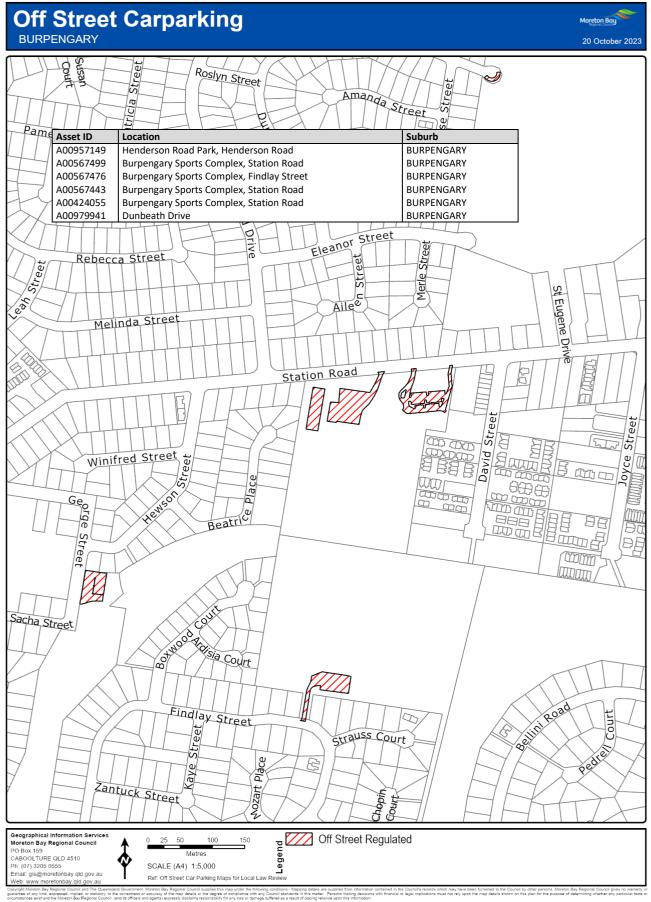
20 October 2023



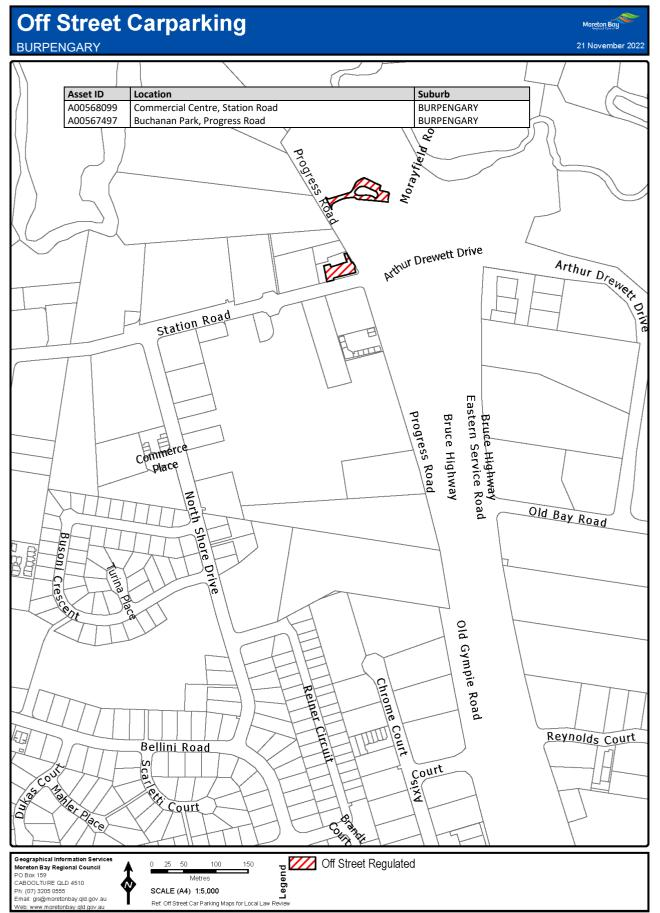
pht Marden Bay Regional Council and The Ouenralmad Government. Moreton Bay Regional Council supplies that map under the following conditiones: Mapping details are supplied from information contained in the Council's records which may have been furnished to the Council by other persons. Moreton Bay Regional Council gives no warranty or tee of any Kind, expressed, mpkele, or statisticy to the constructives of the map details or the dayse of compliance with any Council statistics. Here man this details are supplied from information contained in the Council's records which may have been furnished to the Council by other persons. Moreton Bay Regional Council gives no warranty or tee of any Kind, expressed, mpkele, or statistica gives any personal council statistics. Here man the material of the gives and the statistic statistics are applied from information.



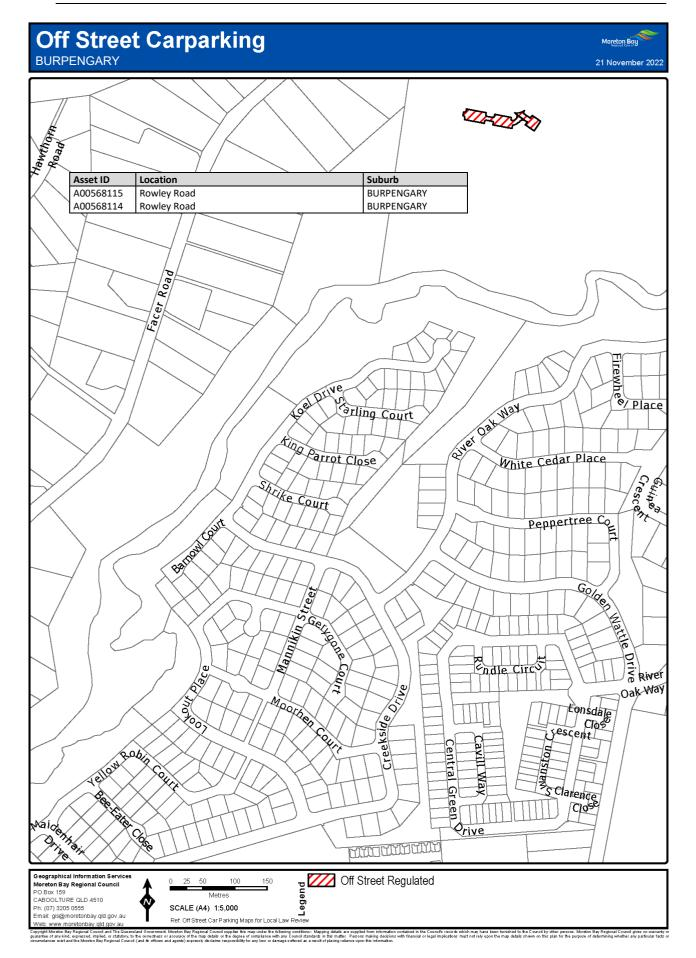
Copyright Moreton Bay Regional Councel and The Queenniand Government. Moreton Bay Regional Councel supplies this map under the following conditions: Mapping details are supplied from information contained in the Council resords which may have been furnished to the Council by other persons. Moreton Bay Regional Council gives no wantanty or guarantee of any kind, expressed, implied, or statistics to the council and the Council by other persons. Moreton Bay Regional Council gives no wantanty or contractions and any kind, expressed, implied, or statistics or council and the Council by other persons. Moreton Bay Regional Council gives no wantanty or contractions and and the Morein Bay Regional Council Council gives and wantanty personal statistics or commanders and and the Morein Bay Regional Council Council and the support of expression (and the support of expression) and the support of expression (and the support of expression) and the support of expression (and the support of expression) and the support of expression (and the support of expression) and the support of expression (and the support of expression) and the support of expression (and the support of expression) and the support of expression (and the support of expression) and the support of expression (and the support of expression) and the support of expression (and the support of expression) and the support of expression (and the support of expression) and the support of expression (and the support of expression) and the support of expression (and the support of expression) and the support of expression (and the support of expression) and the support of expression (and the support of expression) and the support of expression (and the support of expression) and the support of expression (and the support of expression) and the support of expression (and the support of expression) and the support of expression (and the support of expression) and the support of expression (and the support of expression) and the support of expression (and the support of exp

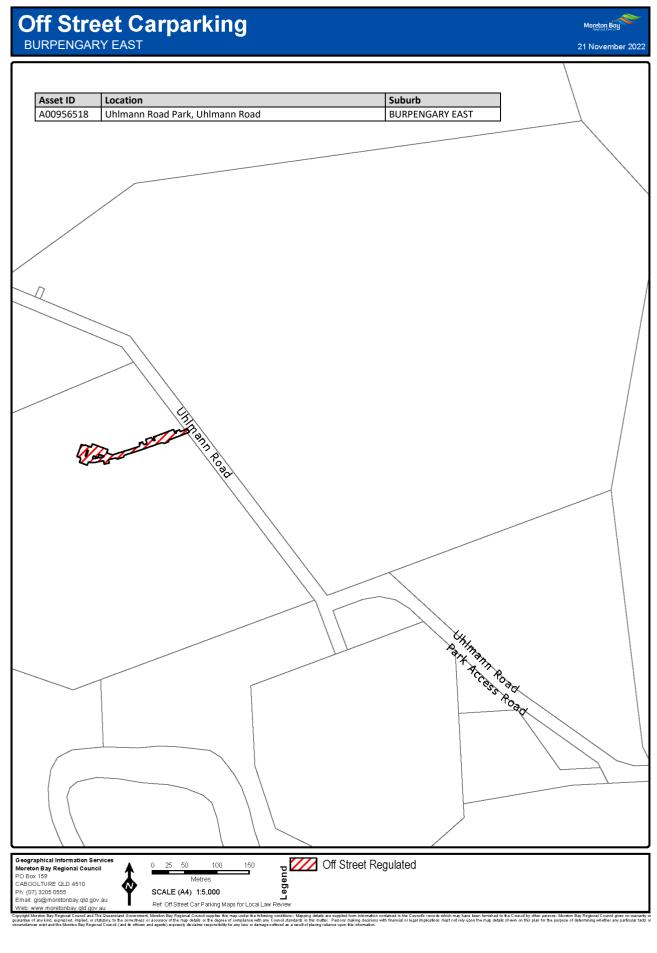


Copyright Moreton Bay Regional Council and The Queensland Go-juarantee of any kind, expressed, implied, or statutory, to the corru-ircumstances exist and the Moreton Bay Regional Council (and its

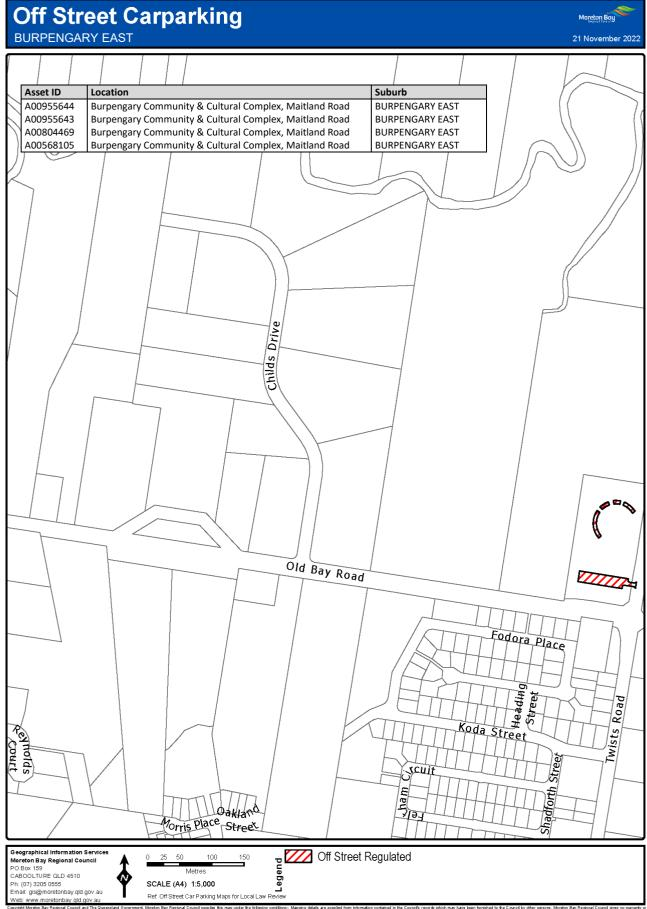


spright Moreton Bay Regional Courcel and The Queencland Ownerment, Moreton Bay Regional Courcel supplies this map under the following conditions: Mapping details are supplied from information contained in the Councel second which may have been trainined to the Councel by other persons. Moreton Bay Regional Courcel gives no wanaraty or aurantee of may kind, espressed, inplications of the contents or a source of the training whether any particular tasts or commances which may have here there are greatering with and are source and are by open and are source and are by open and are source and are by open to an are source and are by open and are source and are by open and are source and are by open to an are source and are by open and are and

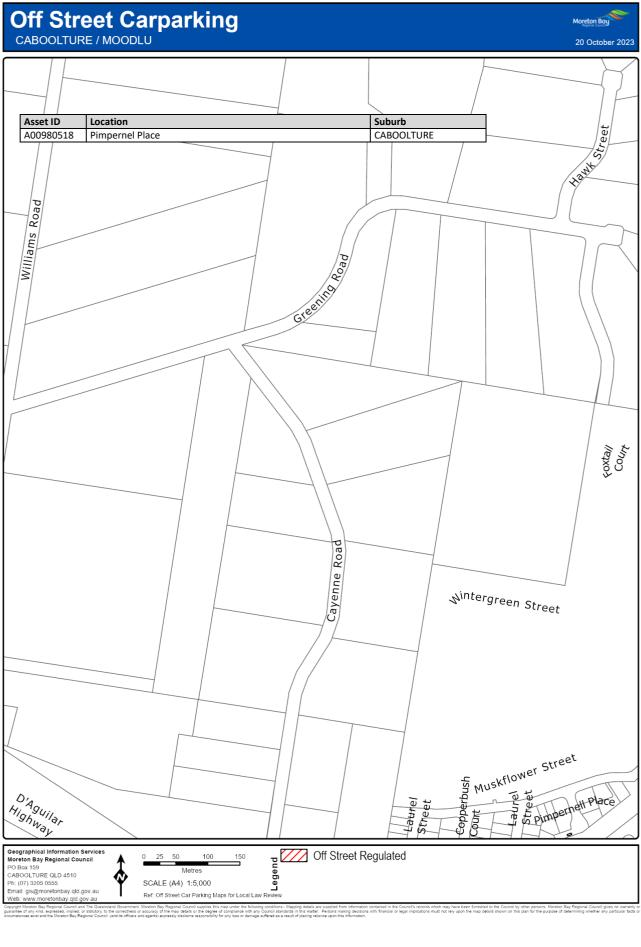




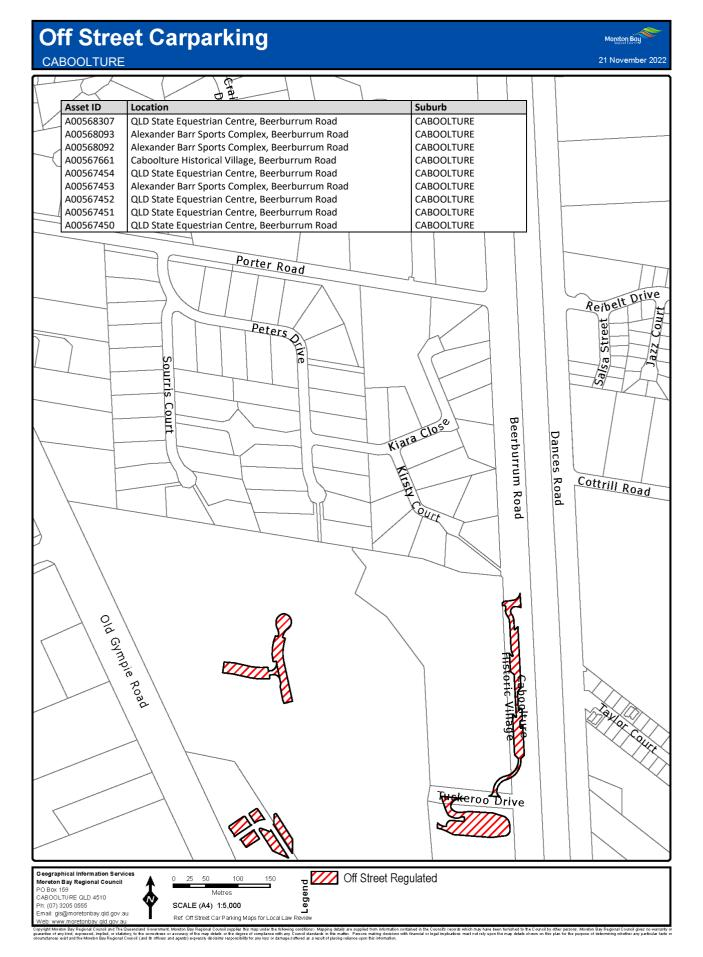
pht Moreton Bay Regional Council and The Queensland Government. Moreton Bay Regional Council supplies the map under the tollowing conditions: Mapping details are supplied from information contained in the Council's records which may have been turnished to the Council by other persone. Moreton Bay Regional Council gives no warranty or been of mythick, expressed, implied, is of state of the state of the degree of compliance with any Council statuates. The matter are particular factor of the matter are particular factor of the matter and particular factor of the mat



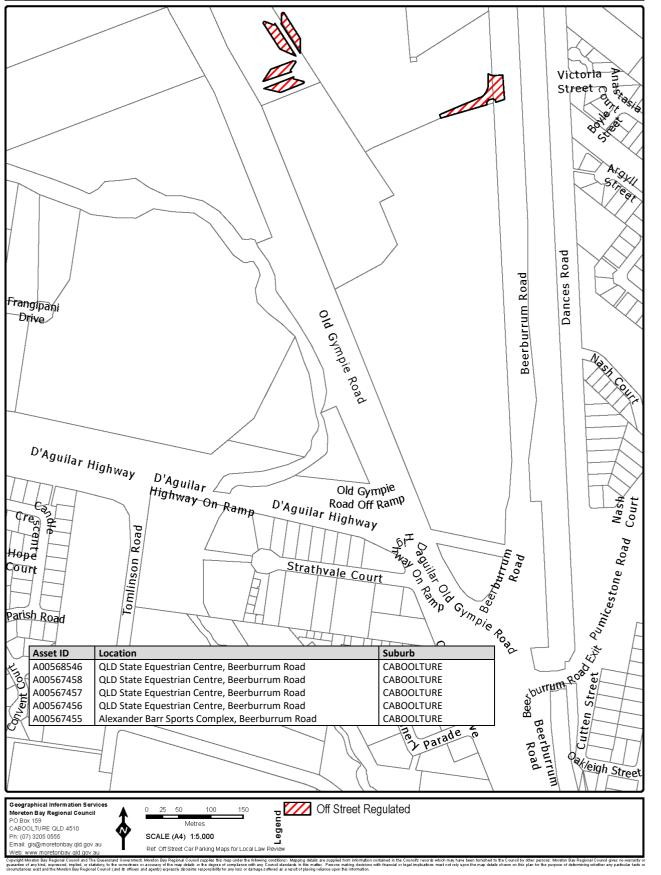
spright Moreton Bay Regional Council and The Queensland Government, Moreton Bay Regional Council supplies this map under the tobuving conditions: Mapping datals are supplied from intormation contained in the Council second which may have been furnished to the Council by other persone. Moreton Bay Regional Council gives no wantarity or aurantees of any kind, espressed, instantional Council and the tobuse of comparison and the tobus and the council second material and the cou



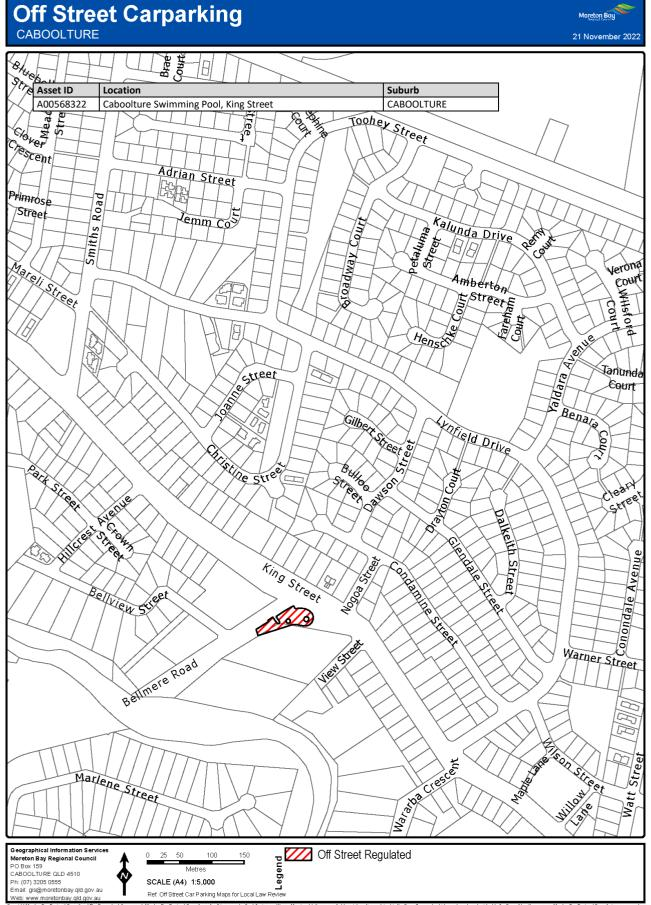
conditons: Mapping details are supplied from information contained in the Council's records which may have been furnished to the Council by other persons. Morelon Bay Regional Council gives no vo Suncil standards in this matter. Persons making decisions with financial or legal implications must not rely upon the map details shown on this plan for the purpose of determining whether any particul freed as a result of lation relation guided to the information. Copyright Moreton Bay Regional Council and The Queensland Government, mor guarantee of any kind, expressed, implied, or statutory, to the correctness or acc circumstances exist and the Moreton Bay Regional Council (and its officers and a



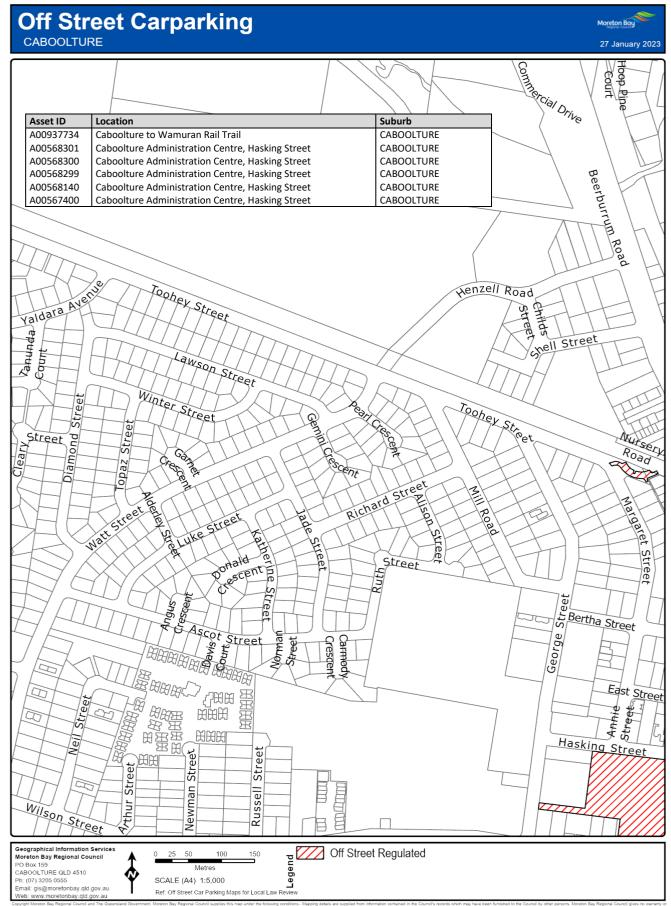
Off Street Carparking



ight More dans ge Regional Council and The Queenstand Government, Moreton Bay Regional Council applies the map under the following conditions: May place supplied from information contained in the Council's research which may have been knniched to the Council by other persone. Moreton Bay Regional Council applies the map under the following conditions: May have been shrinked to the Council's research by other persone. Moreton Bay Regional Council applies the map under the following conditions: May have been shrinked to the Council's research by the persone. More that are the place mainting destinations with financial or legal implicators: must not resy upon the map destinat shrine matter or any interference mainting destinations with financial or legal implicators: must not resy upon the map destinat shrine matter or the support of destination with the area particular facts on that many have been knicked by the persone. More that are the financia or legal implicators: must not resy upon the map destinat shrine matter or the support of destinations are presented with the matter of the council should be the



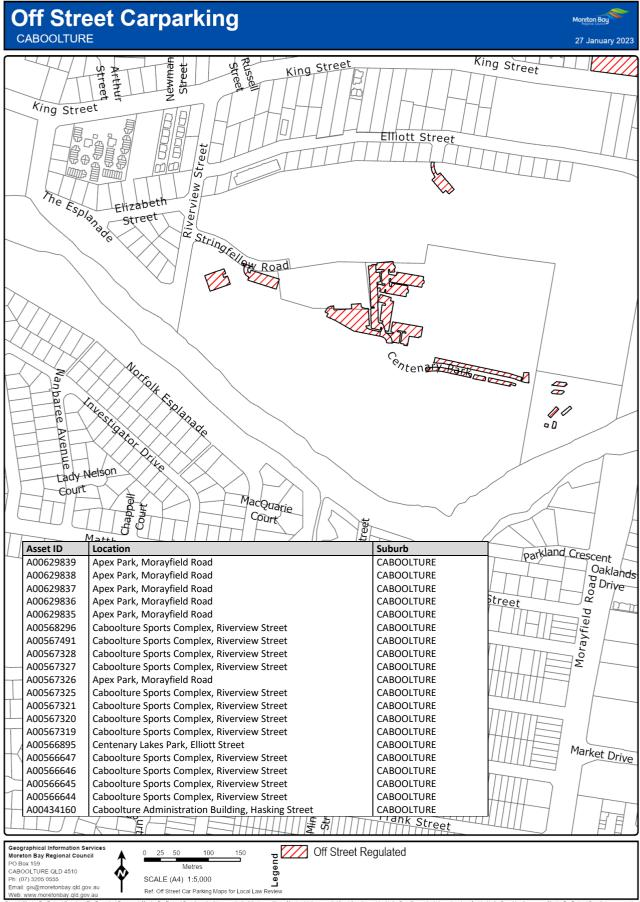
spyright Moreton Bay Regional Councel and The Dureentland Government, Moreton Bay Regional Councel supplies this may under the following conditions: Mapping datalit are supplied from information contained in the Councel security which may have been furnished to the Council by other persone. Moreton Bay Regional Council gives no warranty or aurantee or any hind, espressed, implied, or studiety, the information on the plan for the pupper of deturmining whether any particular tacts or commutance exist and the Nethen Bay Regional Council Low (and if the first or address of a grant are set of a planear set of the information.



Capacity Meteriol Bay Regional Caucul and The Caucerlaw Reference Section 2014 (Section 2014) (S

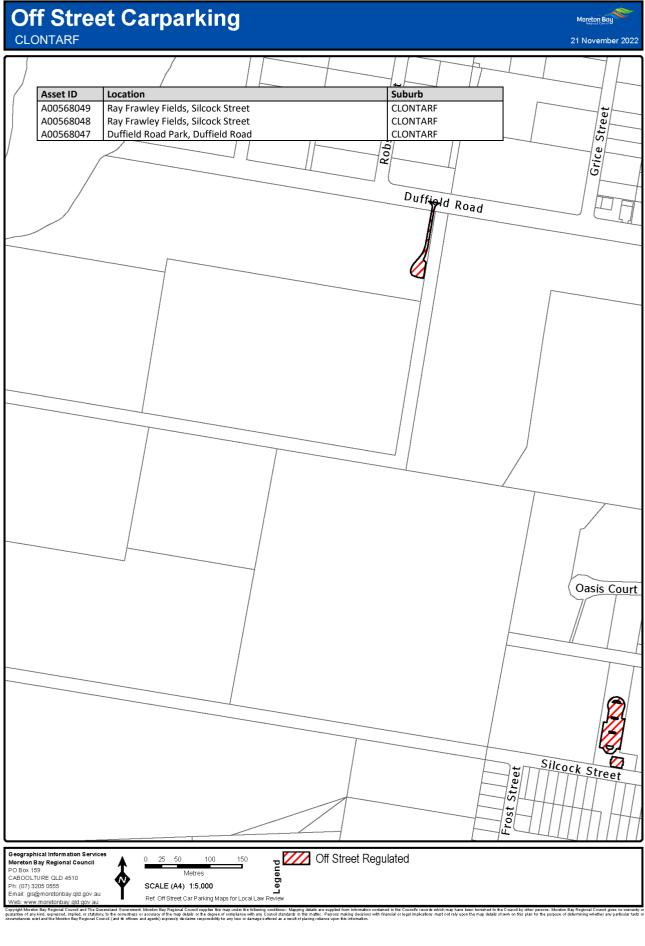


say regrans Counct supplies this map under the following conditions: Mapping details are supplied from information contained in the Council's records which may have been furnished to the Council by other persons. Moreon Bay Regional Council gives no ware of the map details or the degree of compliance with any Council standards in this make. Persons making decisions with financial or legal implications must not rely upon the map details shown on this plan for the purpose of determining whether any particular expressly distalline repossibility for any loss of complex events of bain details events on this financia. ivright Moreton Bay Regional Council and The Queensland G rantee of any kind, expressed, implied, or statutory, to the coi-umstances exist and the Moreton Bay Regional Council (and it





Copyright Moreton Bay Regional Council and The Queensland Government, Moreton Bay Regional Council supplies this map under the following conditions. Mapping details are supplied from information contained in the Council's records which may have been fumished to the Council by other persons. Moreton Bay Regional Council gives no us guarantee of any lind, expressed, implied, or statutory, to the concenters or accuracy of the map deals are the oppliance with any Council stands in this matter. Persons making decisions with financial or legal implications must not tely upon the map deals shown on this plan for the purpose of determining whether any particul contrantistics exists and the Morebox By Regional Council and these shows the stand council and the shows and the Regional Council and the shows and the Regional Regional Council and the shows and Regional Council and the shows

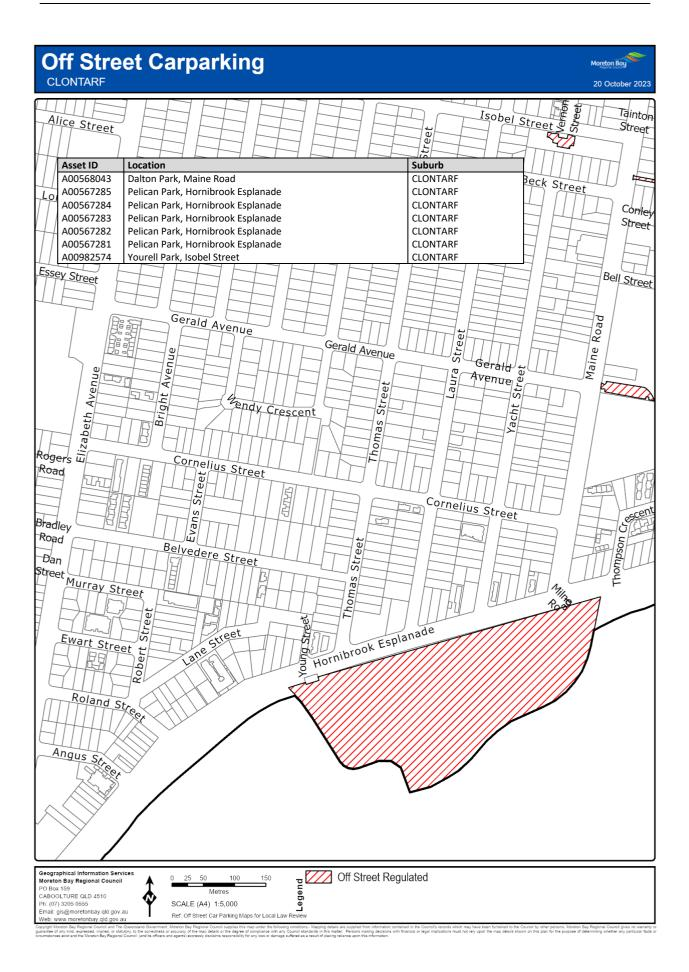


Off Street Carparking CLONTARF

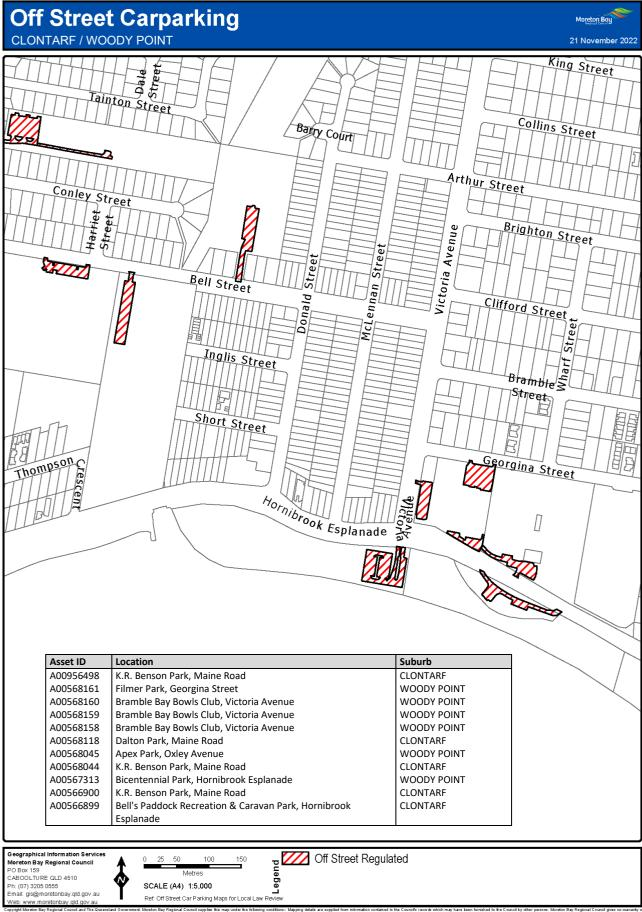


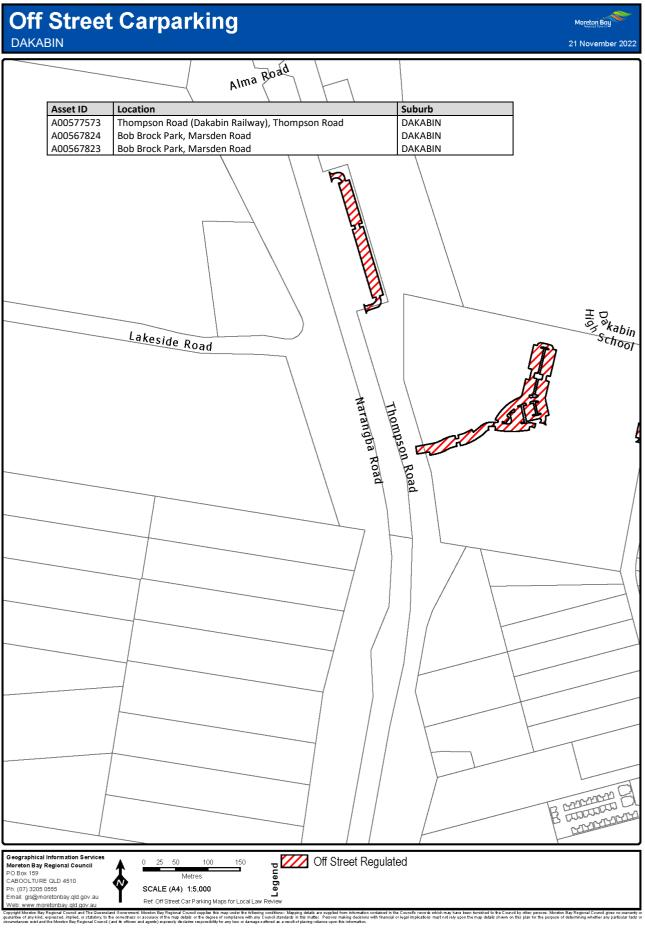


copyright Moreton Bay Regional Councel and The Queenstand Coverement. Motelon Bay Regional Councel supplies this map under the following conditions: Mapping datais are supplied from intomation contained in the Councel's records which may have been furnished to the Councel by other persons. Moreton Bay Regional Councel gives no wannatery or unarates or any kind, expressed, inplied, or statistics, to be counced or any data with the indice of the Councel statistics or the support of the support of

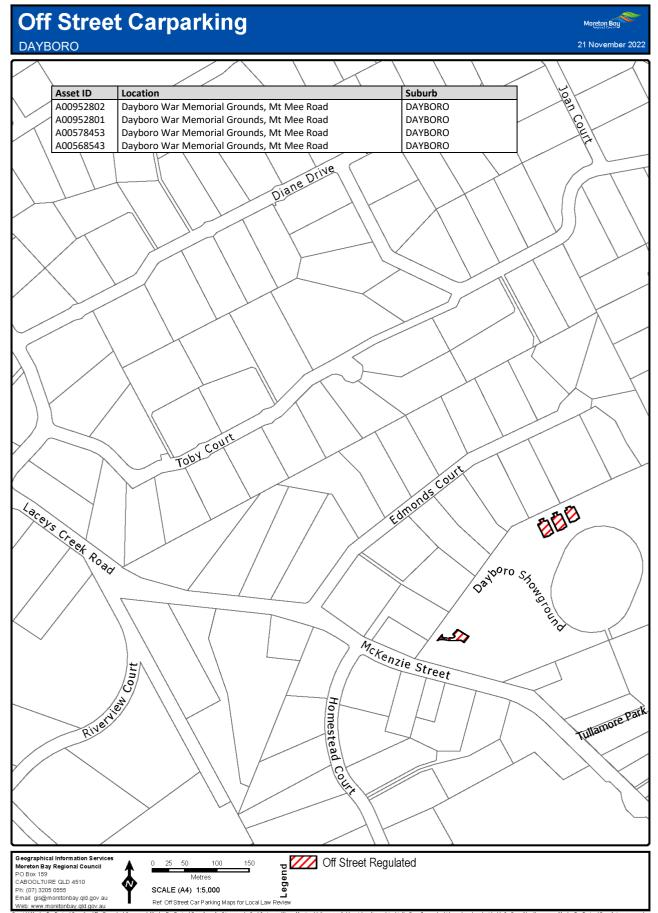


51

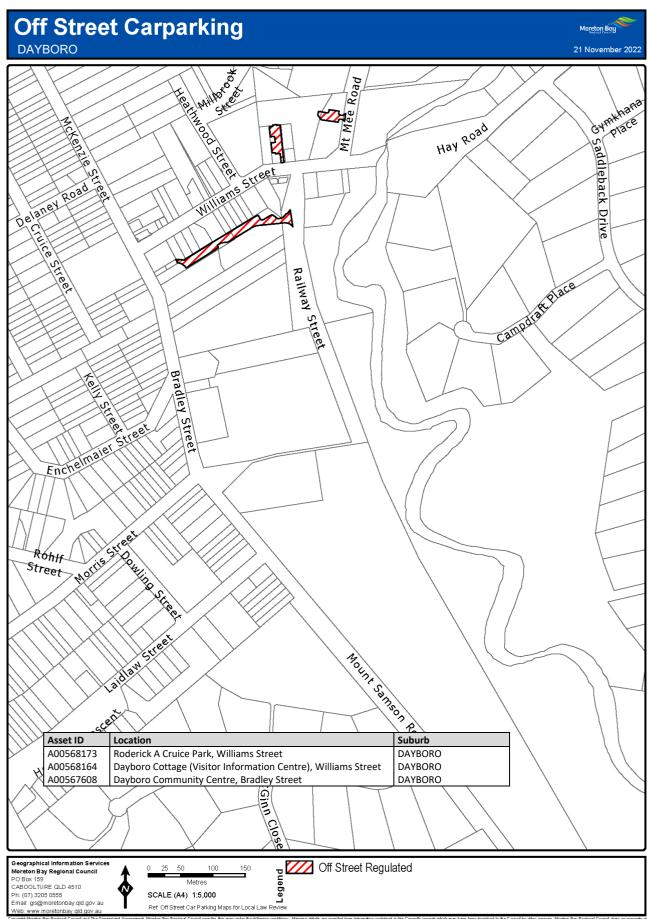




ht Moreton Bay Regional Council and The Queensland Government. Moreton Bay Regional Council supplies the map under the following conditions:) Mapping details are supplied from information contained in the Council's records which may have been turnished to the Council by other persons. Moreton Bay Regional Council supplies the map under the following conditions:) Mapping details are supplied from information contained in the Council system of the map details of the Council by other persons. Moreton Bay Regional Council standards to the matern to the matern of the matern term of the information contained in the Council system of the map details are supplied from information contained in the Council system of the persons of the matern term of the matern term of the matern term of the information.



copyright Moreton Bay Regional Councel and The Queencland Coverement. Moreton Bay Regional Councel supplies the map under the following conditions: Mapping dataits are supplied from information contained in the Councel syntem of the councel by other persons. Moreton Bay Regional Councel grees no wanarate or usuantee or any kind, expressed, inplied, or statisticy, to be competied or any dataits or the data are used following conditions: Mapping dataits are supplied from information contained in the Councel syntem or any data are used following conditions: Mapping dataits are supplied from information contained in the Councel syntem or any data are used following conditions: Mapping dataits are supplied from information contained in the Councel syntem or any data are used following classes are

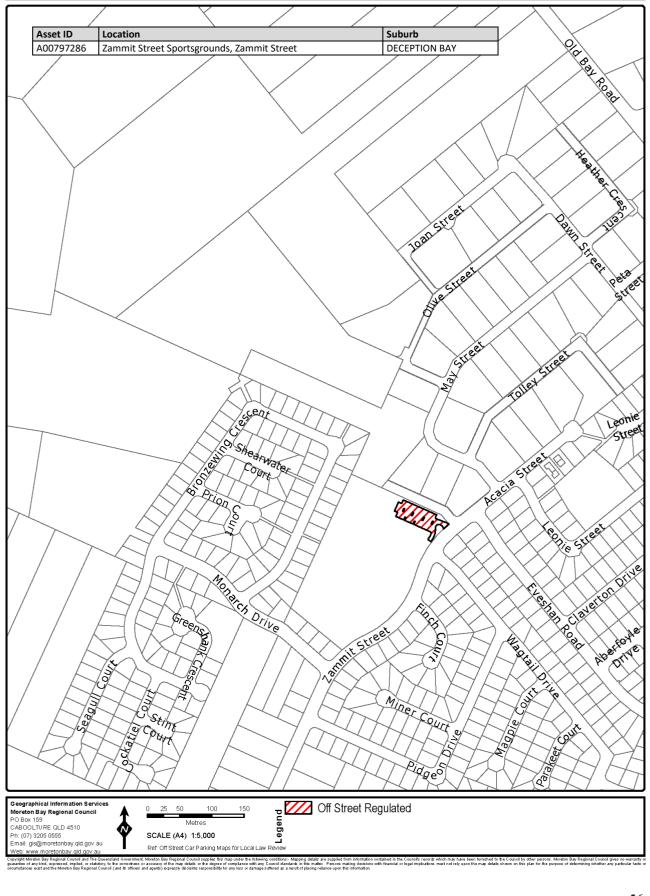


Copyright Moreton Bay Regional Council and The Queencland Government. Moreton Bay Regional Council applies their map under the following conditions: Mapping details are supplied from information contained in the Council are been turnished to the Council by other persons. Moreton Bay Regional Council applies their map under the following conditions: Mapping details are supplied from information contained in the Council are been turnished to the Council by other persons. Moreton Bay Regional Council applies their map under the following conditions: Mapping details are supplied from information contained in the Council are been turnished to the Council by other persons. Moreton Bay Regional Council applies are supplied and the Council and the Morein Bay Regional Council Council and the March Bay Regional Council and the End persons of determining whether any particular table or elevant are supplied information.

Off Street Carparking

DECEPTION BAY

Moreton Bay



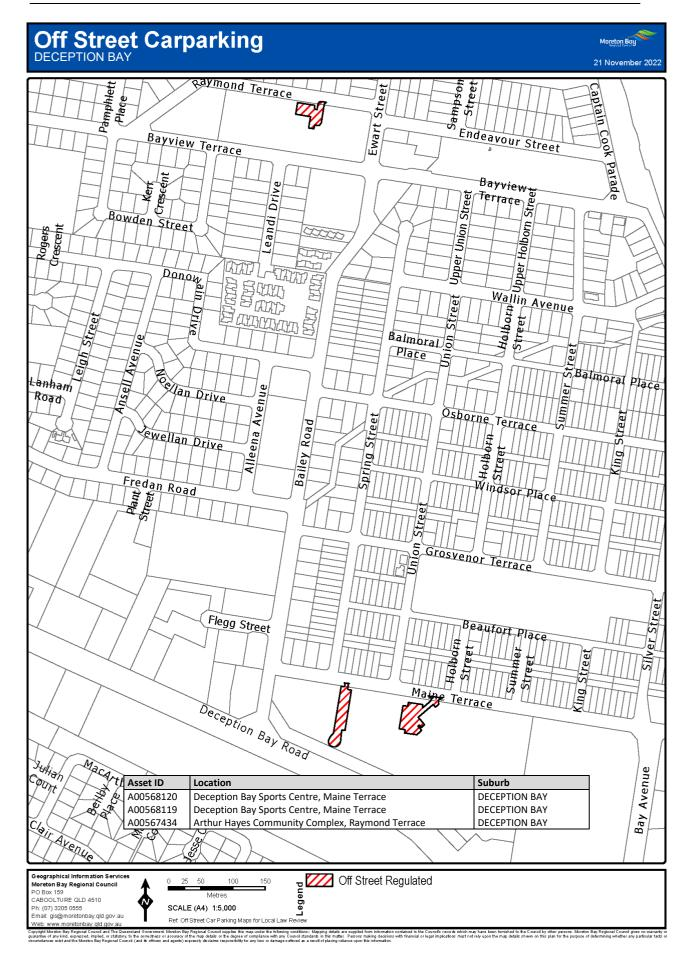
Off Street Carparking DECEPTION BAY

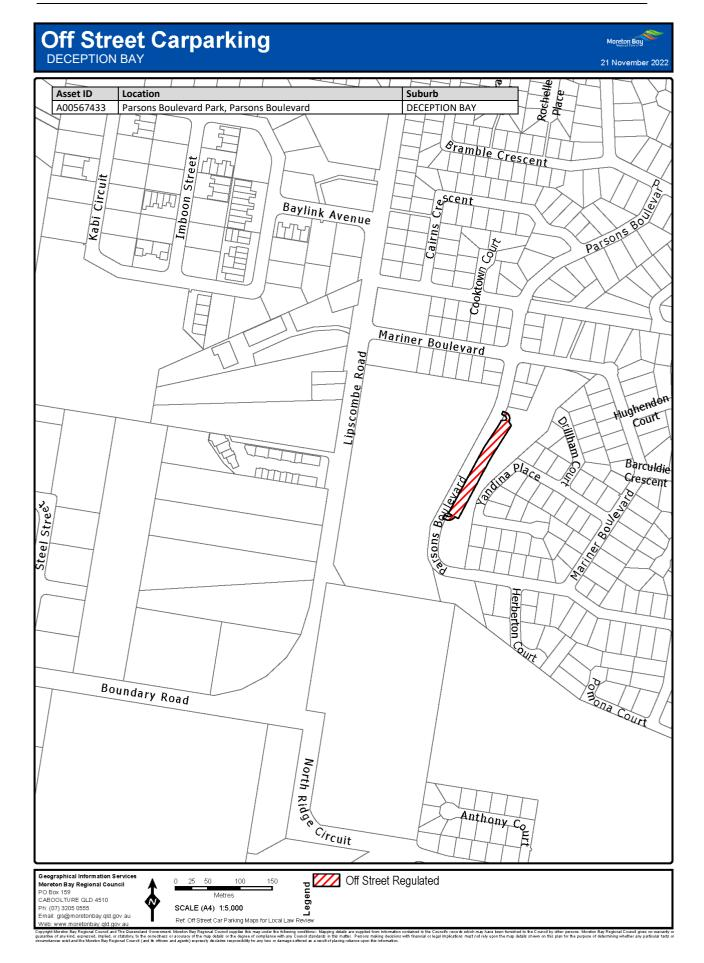


ght Moreton Bay Regional Council and The G ree of any kind, expressed, implied, or statut stances exist and the Moreton Bay Regional C tueensland Government ory, to the correctness o council (and its officers : on Bay Regional C acy of the map det

Moreton Bay

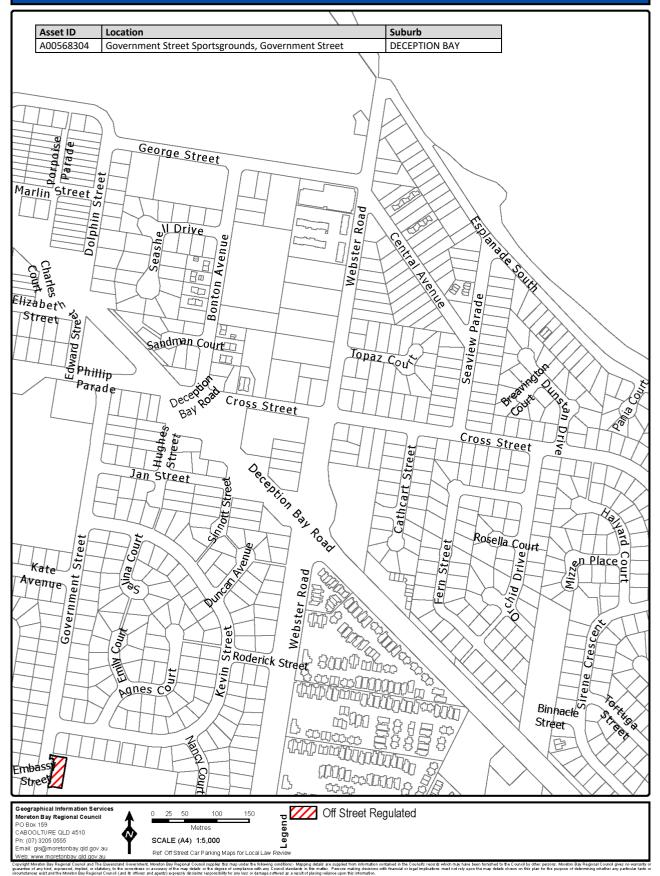
20 October 2023





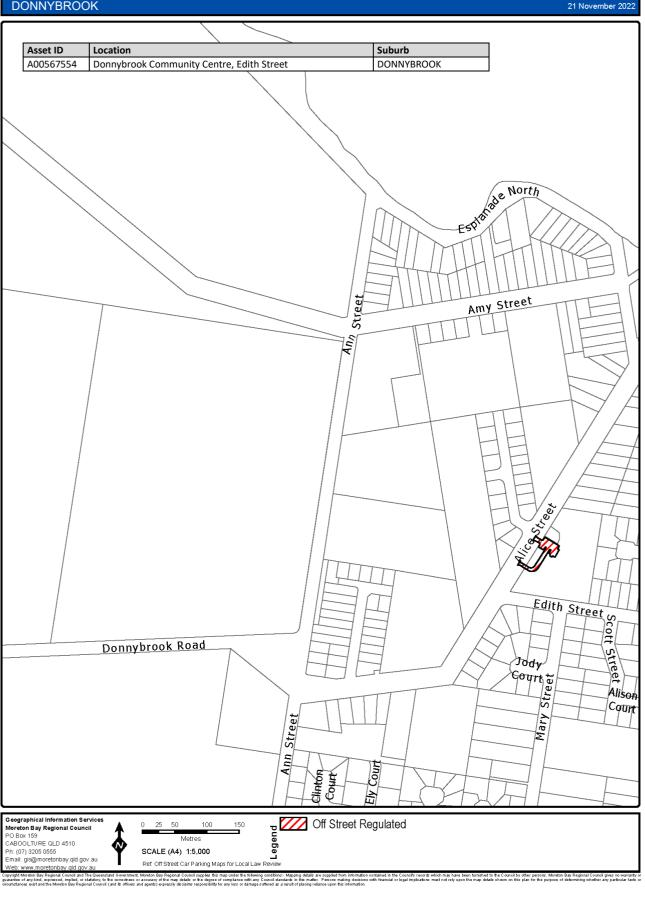


Moreton Bay 21 November 2022

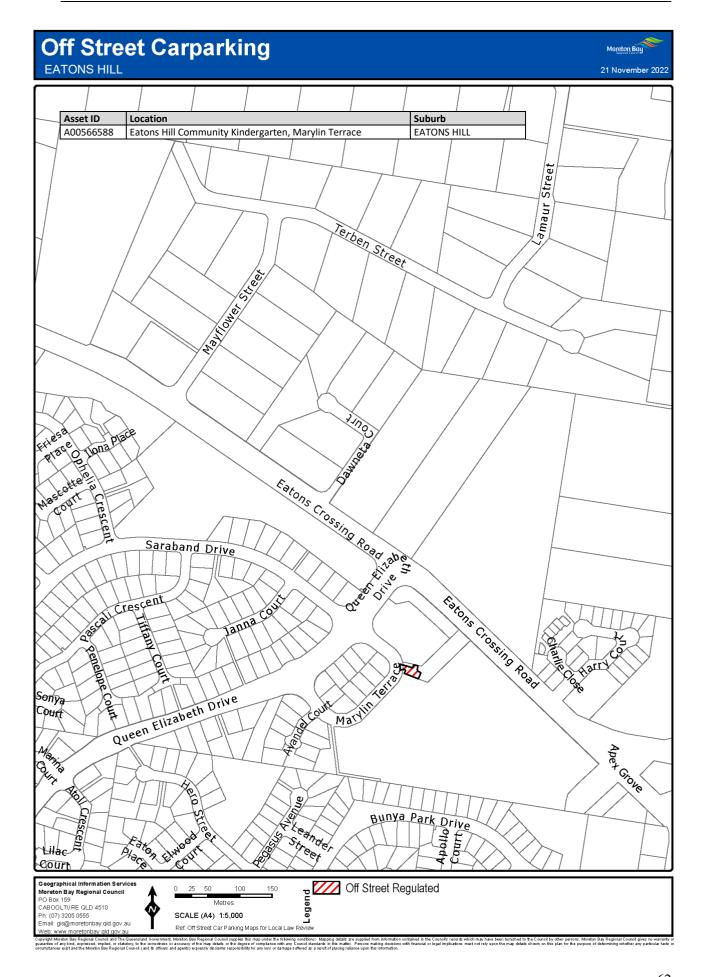


Off Street Carparking

DONNYBROOK



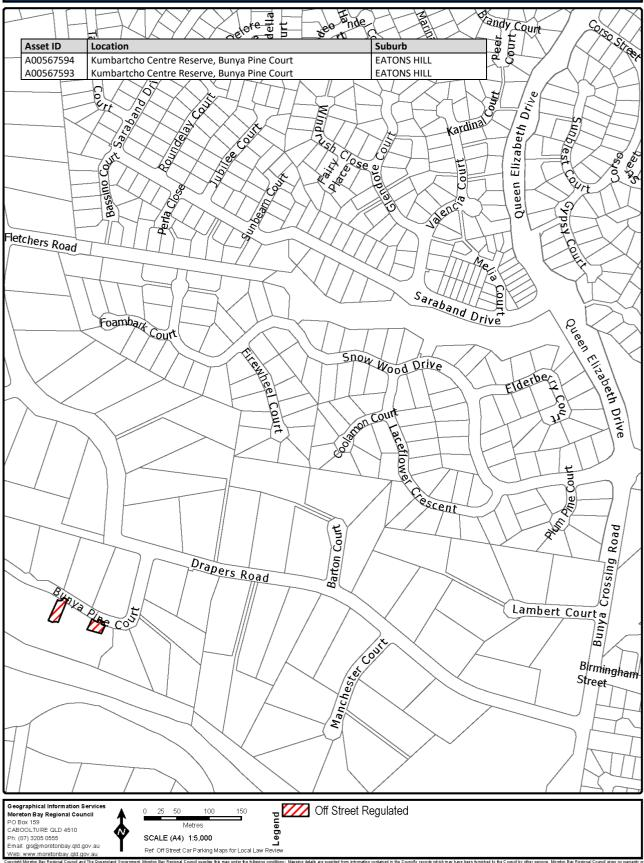
Moreton Bay



Off Street Carparking



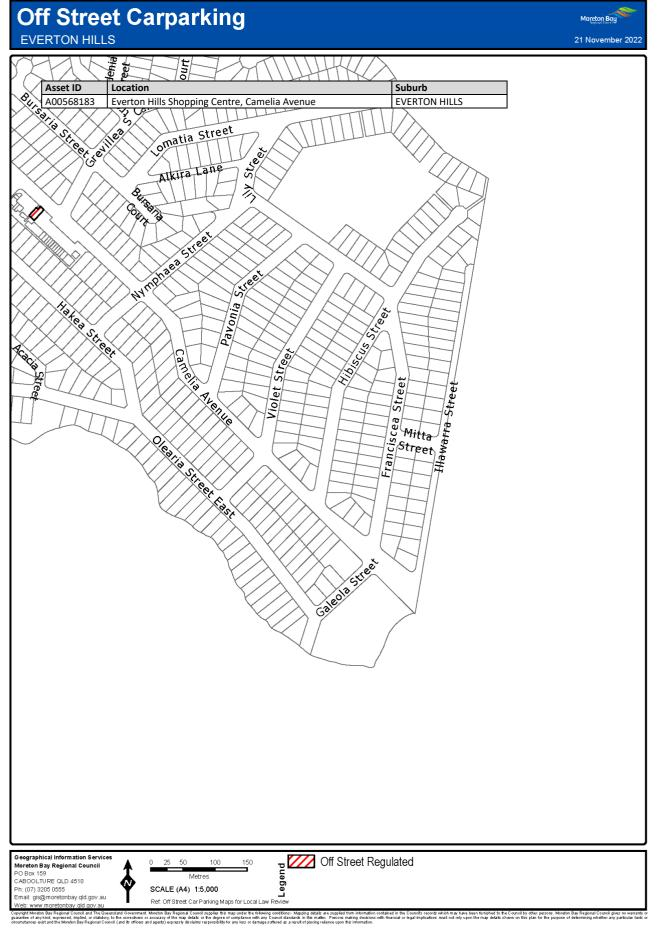




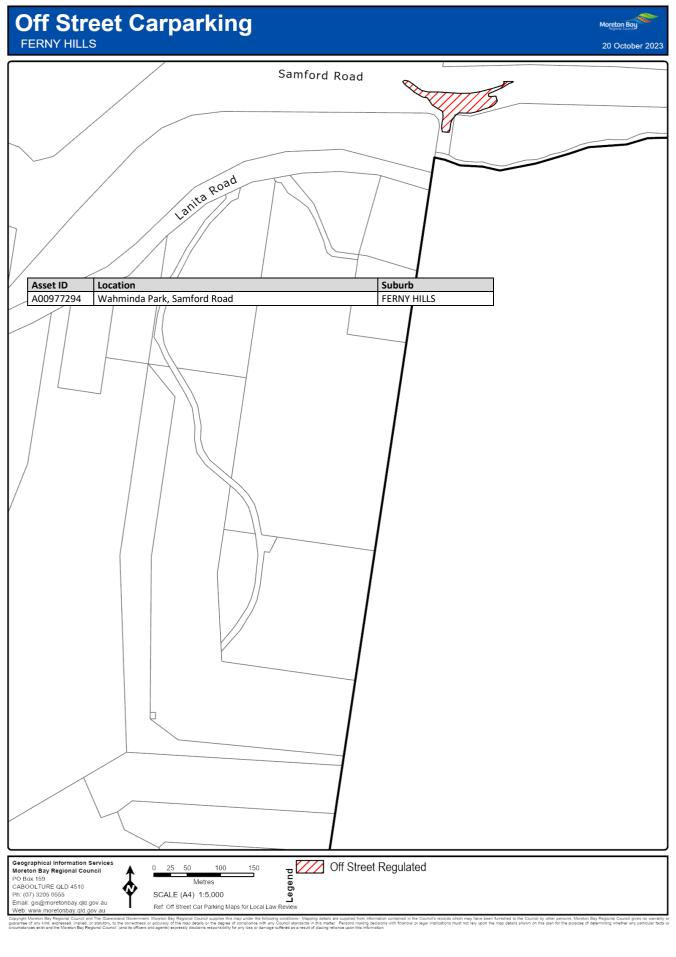
wight Morelon Bay Regional Council and The Queenatiand Government. Morelon Bay Regional Council applies this map under the following conditions: Mapping details are supplied from information contained in the Council are cost which may have been turnished to the Council by other persons. Morelon Bay Regional Council and The Works of the map details of the Council by other persons. Morelon Bay Regional Council applies the map under the following conditions: Mapping details are supplied from information contained in the Council are contained to the Council by other persons. Morelon Bay Regional Council and The diverse of the map details of the suppose of detamining whether any particular facts or matines details which may have been functioned in the council are excepted in the applications with financial or legal implications must not rely upon the map details shown on this plan for the purpose of detamining whether any particular facts or matines details of the suppose of distance extended the factor out of the distance extended the council and the diverse of the map details in the relation of the distance extended the date council and the diverse of distance extended the date council and the diverse of the map details of the purpose of detamining whether any particular facts or matine date to prove the distance out the information.



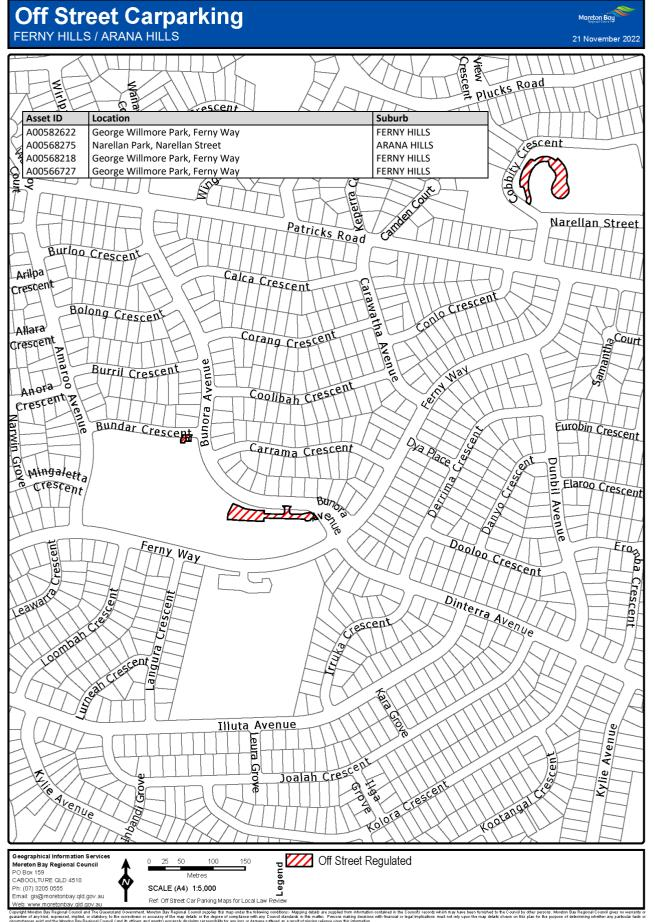
yright Moredon Bay Regional Council and The Oceanciand Government. Moreton Bay Regional Council supplies this map under the following conditions: Mapping details are supplied from information contained in the Council sevent which may have been furnished to the Council by other persons. Moreton Bay Regional Council gives no warranty or namece event and Moreton Bay Regional Council council and the degree of compliance with any Council strates of main. Person making detains on the functional or legal implications must not rely upon the map details show on this plan for the puppose of detainming whether any particular stees or maintence evint and Moreton Bay Regional Council and generic persons of detainming whether any particular stees or maintence evint and Moreton Bay Regional Council and generic persons of detainming whether any particular stees or maintence evint and Moreton Bay Regional Council and generic persons of detainming on the function of the Council sevent of the function of the function of the function of the function of the funct



ight Moreton Bay Regional Council and intee of any kind, expressed, implied, or instances, exist and the Moreton Bay Regi atutory, to the correctness or a al Council (and its officers and



ght Moreton Bay Regional Council and The tee of any kind, expressed, implied, or state stannes exist and the Moreton Bay Regional

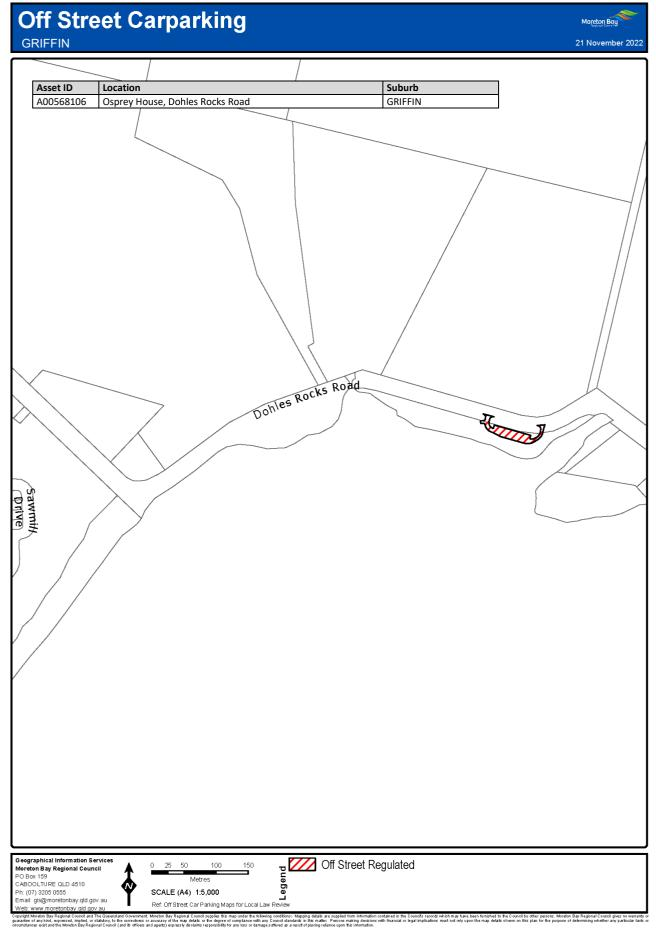


owing conditors: Mapping deals are supplied from information contained in the Council precords which may have been familied to the Council by other persons. Moreons Bay Regional Council gives no warrandy or any Council aduatoris in this matter. Persons making decisions with financial or legal implications must not rely upon the map details shown on this plan for the purpose of determining whether any particular facto or agree undered as a relative folgoring relative council in first montain or legal implications must not rely upon the map details shown on this plan for the purpose of determining whether any particular facto or agree undered as a relative folgoring relative council in first montains. ight Moreton Bay Regional Council and ntee of any kind, expressed, implied, or aton Bay Regional Council supplies this map under th uracy of the map details or the degree of compliance e Queensland Government. I atutory, to the correctness or al Council (and its officers an

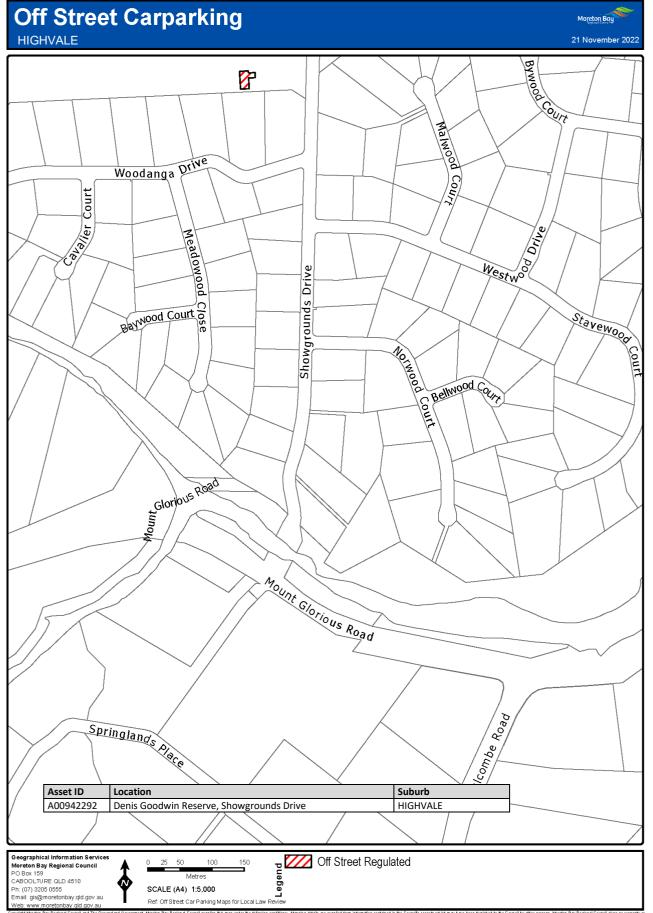


nations: Mapping details are supplied from information contained in the Council's records which may have been furnished to the Council by other persons. Morelon Bay Regional Council gives not latendates in this mater. Persons making decisions with financial or legal implications must not rely upon the map details shown on this plan for the purpose of determining whether any pare red as a result of plang malance upon this formation. ight Moreton Bay Regional Council and The Queensland Government, ntee of any kind, expressed, implied, or statutory, to the correctness or stances exist and the Moreton Bay Regional Council (and its officers ar





ight Moreton Bay Regional Council and T intee of any kind, expressed, implied, or s istances exist and the Moreton Ray Pendo e Deversiand Ownerment. Movelon Bay Regional Council supplies this map under the following conditions: Mapping details are supplied from information contained in the Councils records which may have been furnished to the Council by other persons. Movelon Bay Regional Council gives no warrandy or datkory, to the correctness or accuracy of the may details of the degree of comparison with any Council admatrix in the matter. Persons making designed with furnished or legal implicators matt not rely upon the may details shown on this plan for the purpose of determining whether any particular tasts or al council and it differes and gently begreeping deducting relative and are the planet planet planet planet planet planet.



Copyright Moreton Bay Regional Council and The Queensland Overenment. Moreton Bay Regional Council supplies this map under the following conditions: Mapping details are supplied from information contained in the Council and the Queensland Overenment. Moreton Bay Regional Council supplies the map under the following conditions: Mapping details are supplied from information contained in the Council and the Queensland Overenment. Moreton Bay Regional Council supplies the map details are supplied from information contained in the Council and the Queensland Overenment. Moreton Bay Regional Council and the End overenment. Moreton Bay Regional Council and the End overenment and the Queensland Structure and the Moreho Bay Regional Council and the M



vight Marcha Bay Regional Council and The Queestand Overment. More the Bay Regional Council appoints in may under the following conditions: Adappa details are supplied from information contained in the Council's records which may have been turnished to the Council y exter pressors. More the Bay Regional Council appoints in the provide the following conditions: Adappa details are supplied from information contained in the Council's records which may have been turnished to the Council y exter pressors. More the Bay Regional Council and the other and a supplier the information contained in the Council y external to records which may have been turnished to the Council y exter pressors. More the may one of the pressors and the Council y external to records which may have been turnished to the Council y external to records which may have been turnished to the Council y external to records which may have been turnished to the Council y external to records which may have been turnished to the Council y external to records which may have been turnished to the Council y external to records which may have been turnished to the Council y external to records which may have been turnished to the Council y external to records which may have been turnished to the Council y external to records which may have been turnished to the Council y external to records which may have been turnished to the Council y external to records which may have been turnished to the Council y external to records which may have been turnished to the council y external to records which may have been turnished to the Council y external to records which may have been turnished to the council y external to records which may have been turnished to the council y external to records which may have been turnished to the council y external to records which may have been turnished to the council y external to records which may have been turnished to record to records which may have been turnished to records which may have been turnished to the council y extern



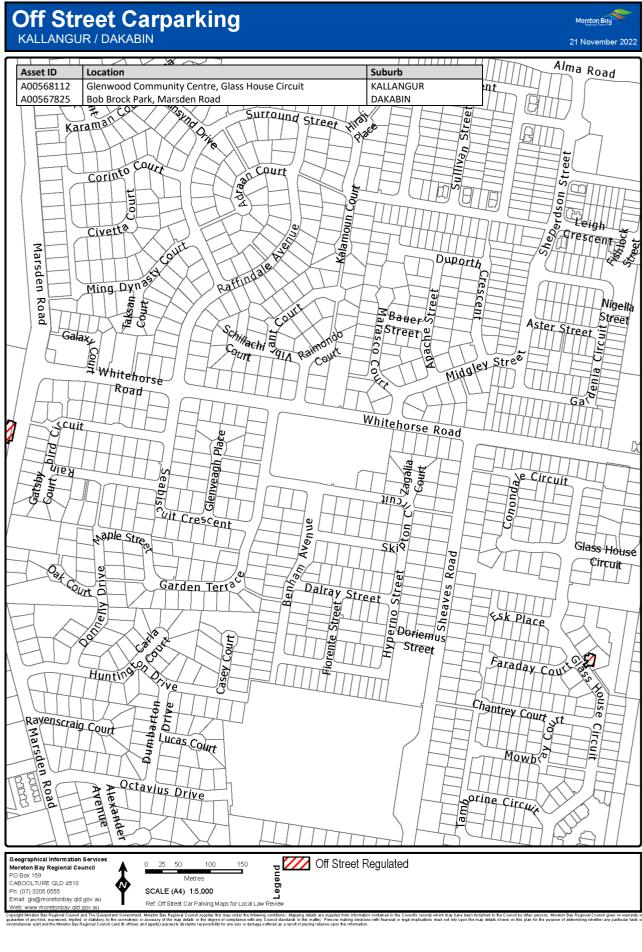
73

Off Street Carparking KALLANGUR



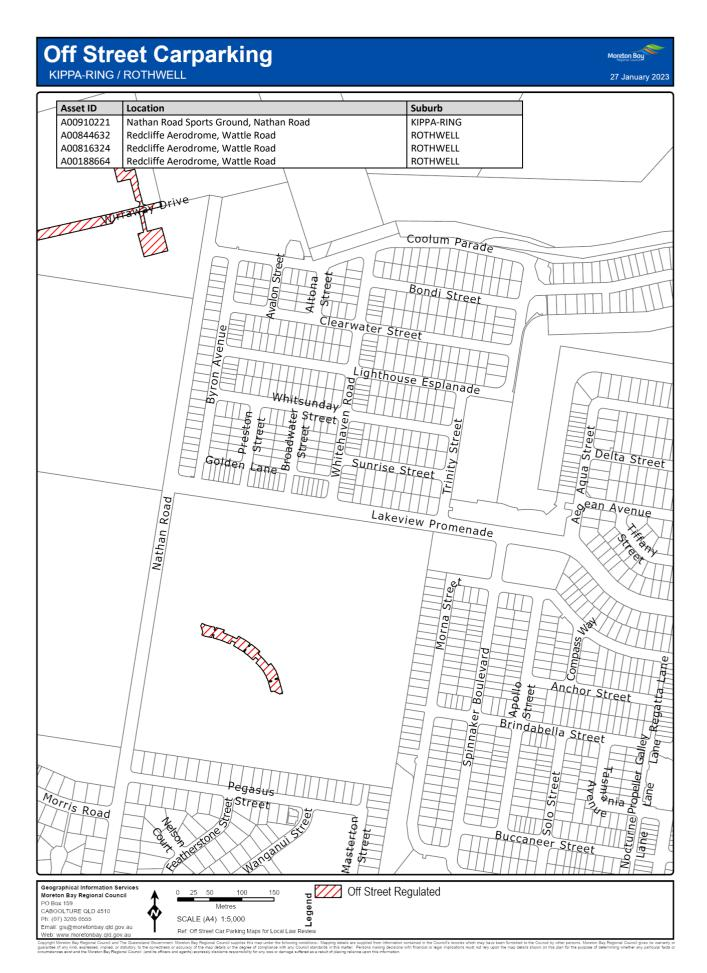


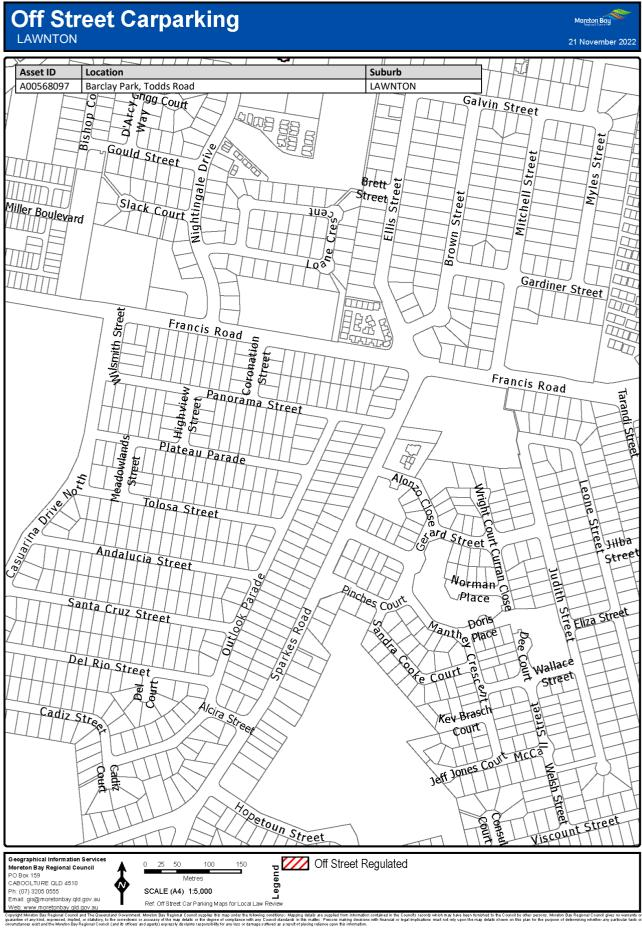
ton Bay Regional Council supplies this map under the following conditions: Mapping details are supplied from information contained in the Council's records which may have been furnished to the Council by other persons. Morelan Bay Regional Council gives no wan zare of the may details or the degrees of compliance ends and council and the time. The supplies of the marking details information contained in the Council's records which may have been furnished to the Council by other persons. Morelan Bay Regional Council gives no want to be operady declared represibilities may be a darked or the and the supplies of details and the supplies of the suppli ght Moreton Bay Regional Council and tee of any kind, expressed, implied, or e Queensland Government, stutory, to the correctness or al Council Cand its officiers an



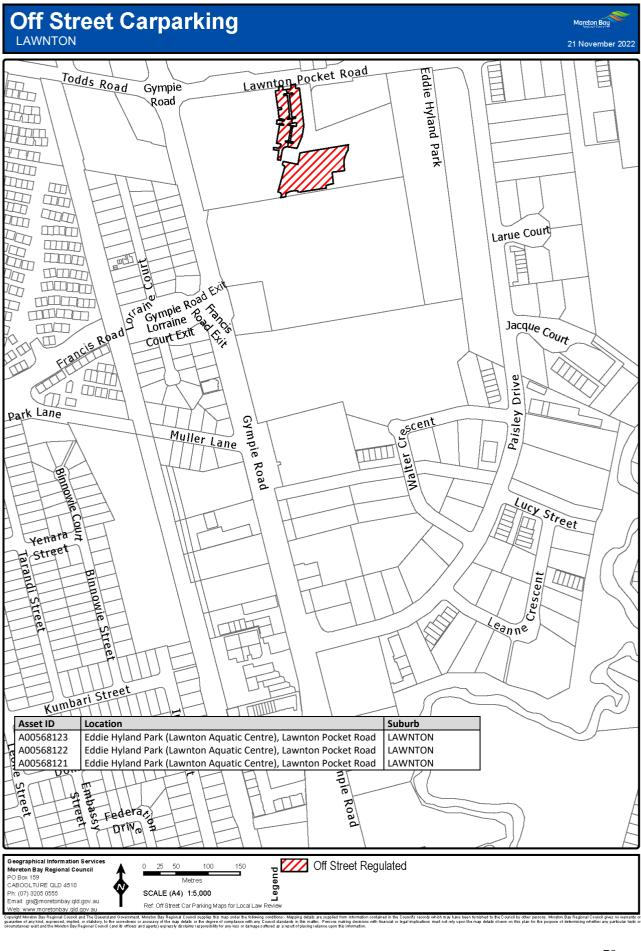
pright Noreion Isay regional Council and The Ducestland Overriment. Moreion Bay Regional Council system is map under the following conditions: Mapping details are supplied from information contained in the Council's records which may have been furnished to the Council by other persons. Moreion Bay Regional Council gives no affect of any find, expressed, implied, or statisticity to onconstruct a supplicity to any find and the council's records which may have been furnished to the Council by other persons. Moreion Bay Regional Council gives no mature exist and the Moreir Day Regional Council gives the advector on this persons. Moreion Bay Regional Council gives no mature exist and the Moreir Day Regional Council gives the advector on this persons. Moreion Bay Regional Council gives and the advector on this persons. Moreion Bay Regional Council gives and the advector on the purpose of determining whether any participations and the Advector Day Regional Council gives and the advector on the purpose of determining whether any participations and the Advector Day Regional Council gives and the advector on the purpose of determining whether any participation of the advector on the purpose of determining whether any participation and the advector on the purpose of determining whether any participation and the advector on the purpose of determining whether any participation and the advector on the purpose of determining whether any participation and the advector on the purpose of determining whether advector on the purpose of determining whether advector on the purpose of the advector on the purpose of determining whether advector on the purpose of the advector on the purpose of determining whether advector on the purpose of determining whether advector on the purpose of the advector on the purpose of the purpose of the advector on the pu







vight Moraton Bay Regional Council and The Queenstand Vovenment. Movetion Bay Regional Council syspiles this map under the following conditions: Moration Bay Regional Council syspiles the map under the following conditions: Moration Bay Regional Council syspiles the map under the following conditions: Moration Bay Regional Council syspiles the map under the following conditions: Moration and the Moration conditions of Moration Bay Regional Council syspiles the map under the following conditions: Moration Bay Regional Council system and the Bay Regional Council system and the Moration Bay Regional Council system and the Bay Regional Council system and the Bay Regional Council system and the Bay Regional Council (and the offices and agents) expressibility for any loss or damage artifiered as a receil of placing relatione upon the information.

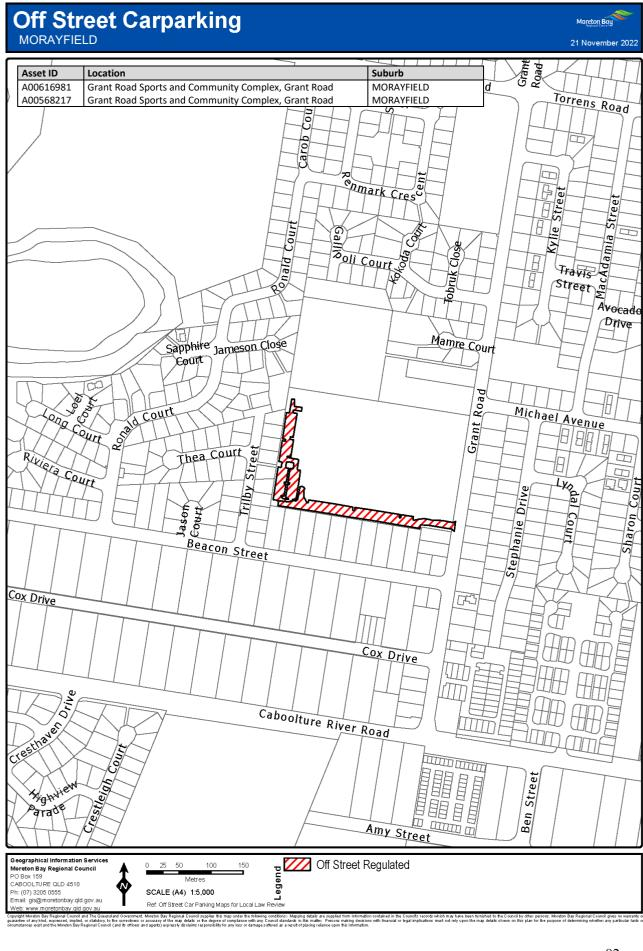


ight Note man by response Concora and The Devendend doverment. Merekin By Regional Council applies the map under the following conditions: Manging details are supplied from information contrained in the Council are not any kind. dete of any kind, expressed, implied, or studenty to the ownercharts Merekin Bay Regional Council applies the the following conditions: White matcher are supplied from information contrained in the Council are not any kind. dete of any kind, expressed, implied, or studenty to the ownercharts of the map details of the degree of council are details from information. Database exist and the Weichen Bay Regional Council (and its frieds an agent) expression details (are supported from a second to provide and second to provide and and and and and and and are supplied are resulted placing eleance upon the information.



gift Merde Bay Regional Council and The Oscientization Council angues bits may another the following conditions: Managing datalia are supplied from information contained in the Council's record which may have been funded to be Council and the Oscience of the Stranger of

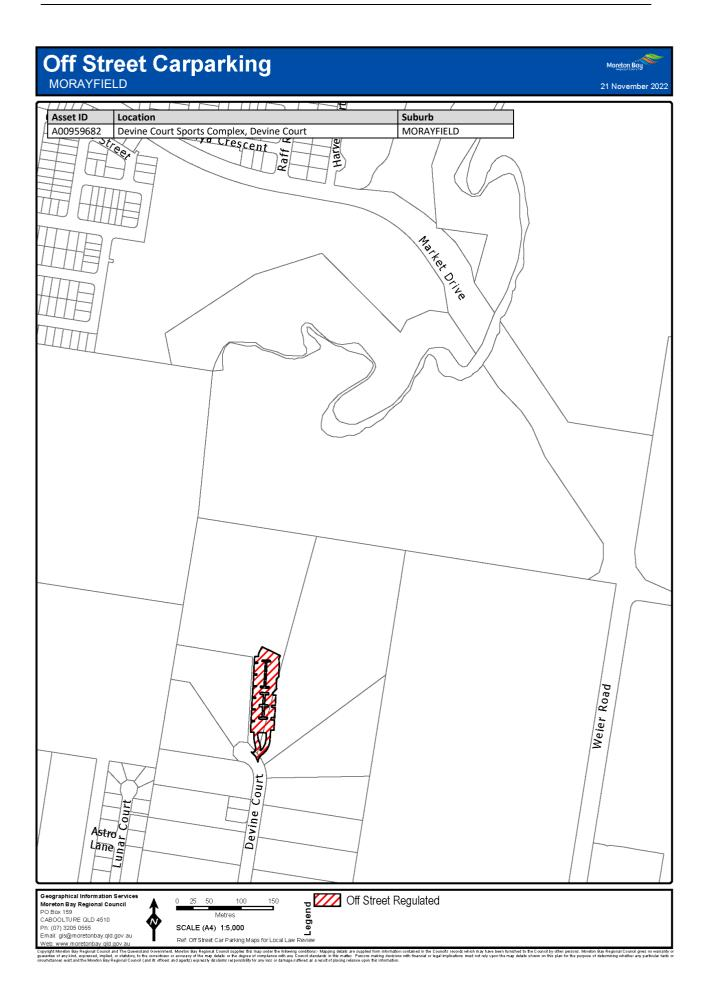




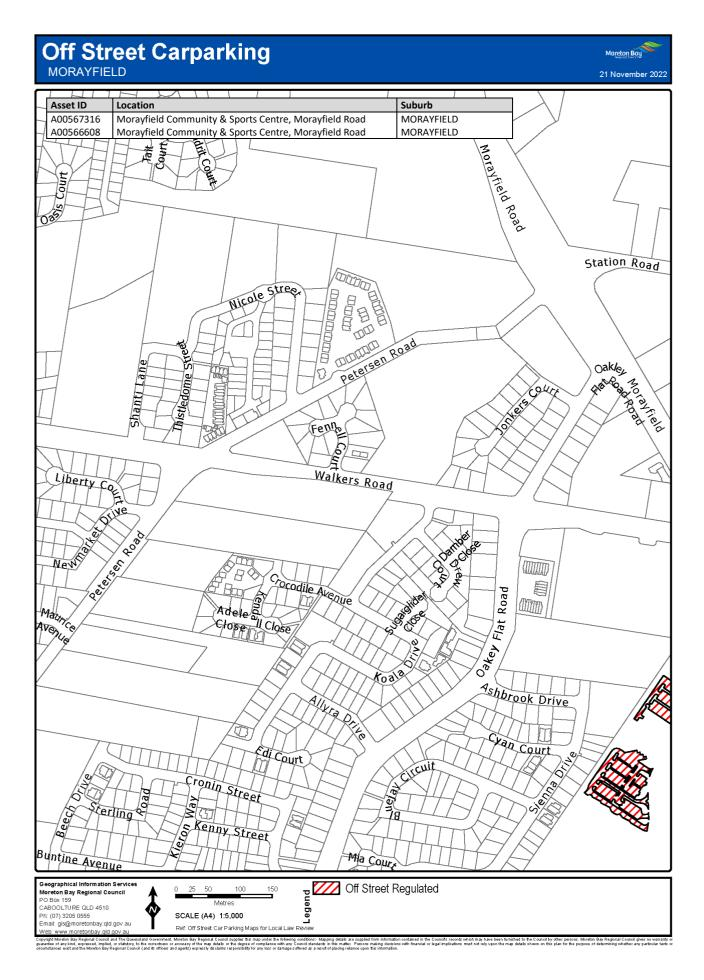
gift Moted by Regional Curonia and The Queenaland Overneent. Motebox By Regional Curonia syspices the map under the tollowing conditions: Maying database supplied from information contained in the Curonia Systems with the persone. Motebox By Regional Curonia systems in a system of the systems are supplied from information contained in the Curonia Systems are supplied from the material or legal implications must not rely upon the map deals shown on this plan for the purpose of determining statures exist and the Morebon Bay Regional Curonia Systems are supplied from any loss of supersona mainting deals are supplied from the material or legal implications must not rely upon the map deals shown on this plan for the purpose of determining statures exist and the Morebon Bay Regional Curonia () and B at offices and ageets) expressly declaims responsibility for any loss or damages affered as a result of placing reliance upon the information.

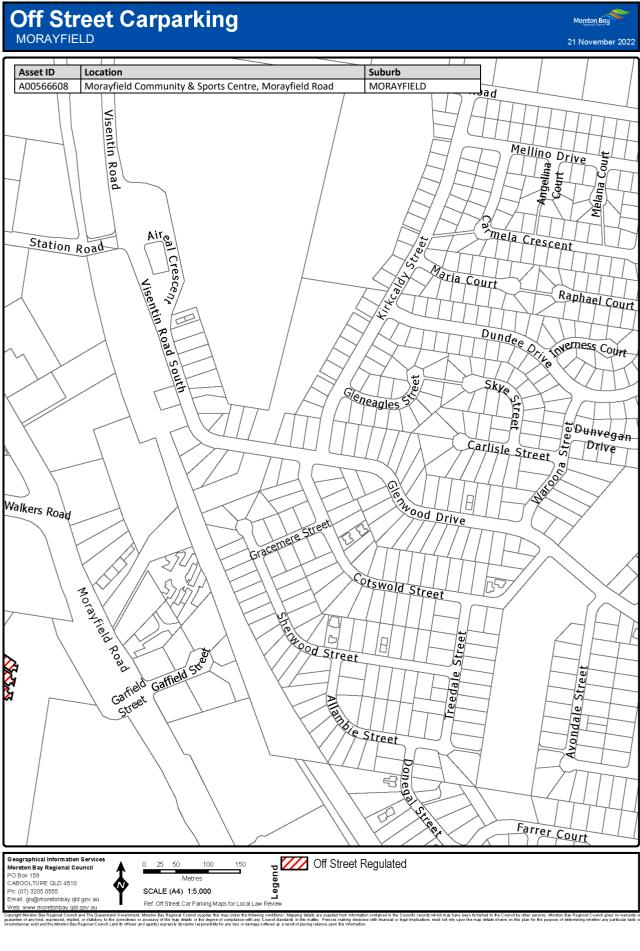


right Marchan Bay Regional Council and The Queestand Voveriment. Marchan Bay Regional Council applies the map under the following conditions: stategrap details are supplied from information contained in the Council are count which may have been furnished to the Council y other persons. Morehan Bay Regional Council applies the map under the following conditions: stategrap details are supplied from information contained in the Council are count which may have been furnished to the Council y other persons. Morehan Bay Regional Council and the following conditions: which cancels are counted in the following the father and particular in the following conditions: which cancels are counted in the following conditions: which cancels are constrained to the map of the following conditions are constrained to the map of the following conditions are constrained to the map of the following conditions are constrained to the map of the following co

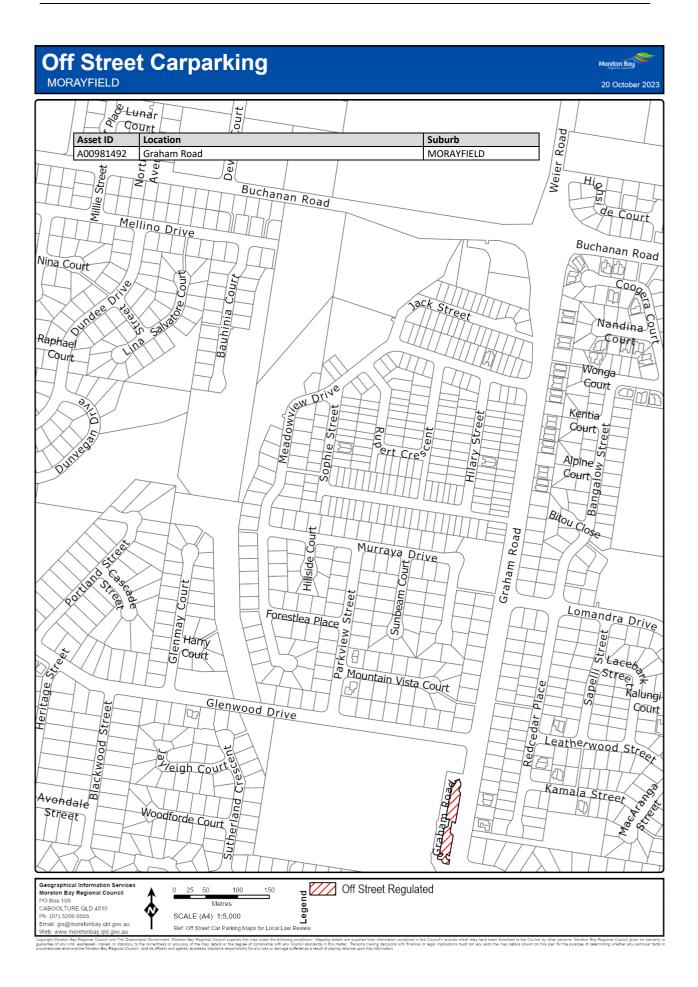


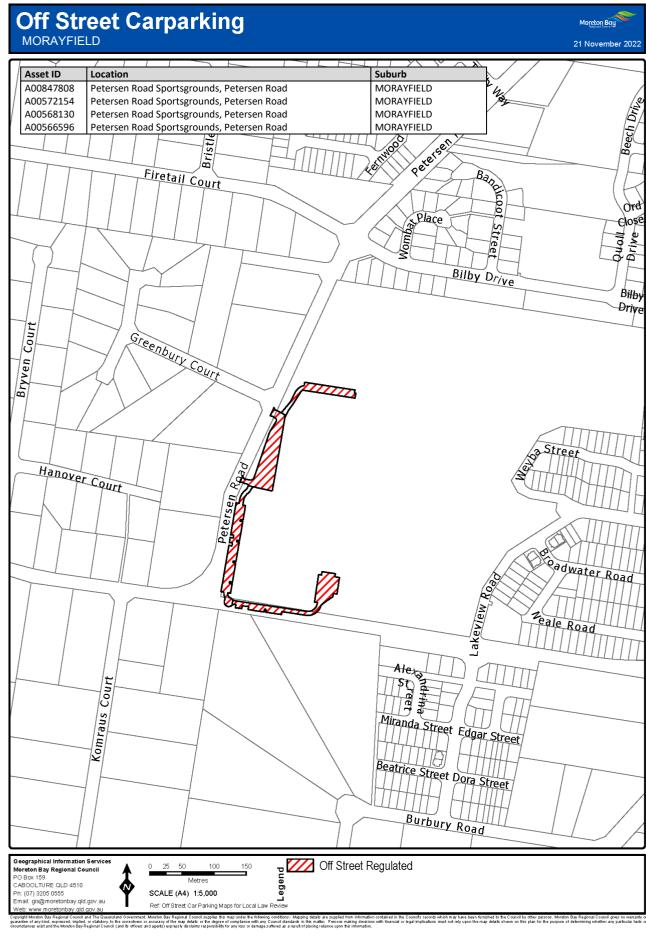
84





right Marchan Bay Regional Council and The Queediand Overriment. Morechina Bay Regional Council appoints this map under the following conditions: Marchange details are supplied from information contrained in the Council's records which may have been furnished to the Council sy contrained in the Council system and the Co

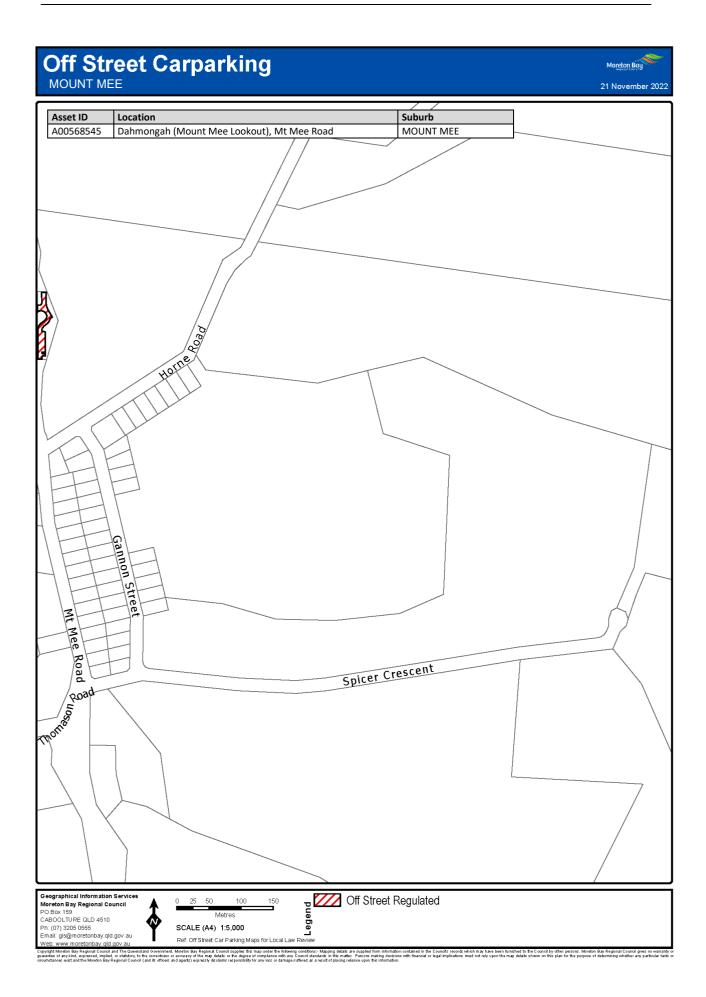


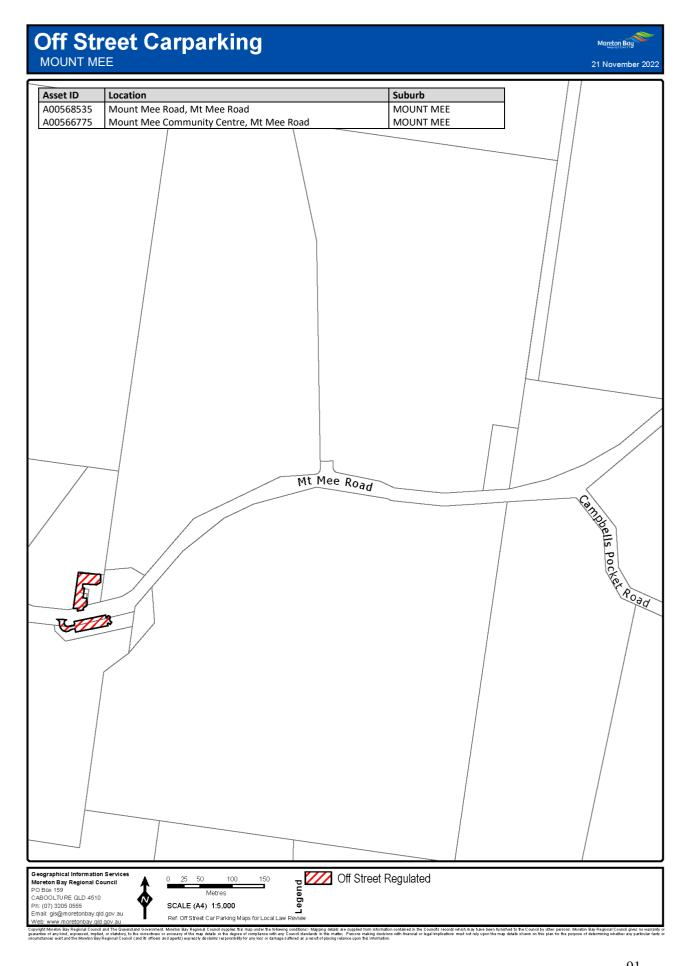


ight Meted han By Regional Council and The Queetalad dovernment. Mereticin By Regional Council applies this may indee the blowing conditions: Manging details are supplied from information contained in the Council evolution and the Queetalad dovernment. Mereticin By Regional Council applies the supplied from information contained in the Council evolution and the Queetalad dovernment. Mereticin By Regional Council applies the supplied from any indee persons. More the By Regional Council applies the supplied from any indee persons, finandi or statements, the beam to main dovernment. Mereticin By Regional Council applies the supplied from any indee persons and queetala supplied from any indee persons. Persona main queetalisment in the law indee persons details applied from any indee persons details applied from any indee persons details applied from any indee persons and queetala supplied from any indee persons and queetala supplied from any indee persons and queetala supplications multitative the personal and applications multitative the main details in the maintail or head in the maintain or hea

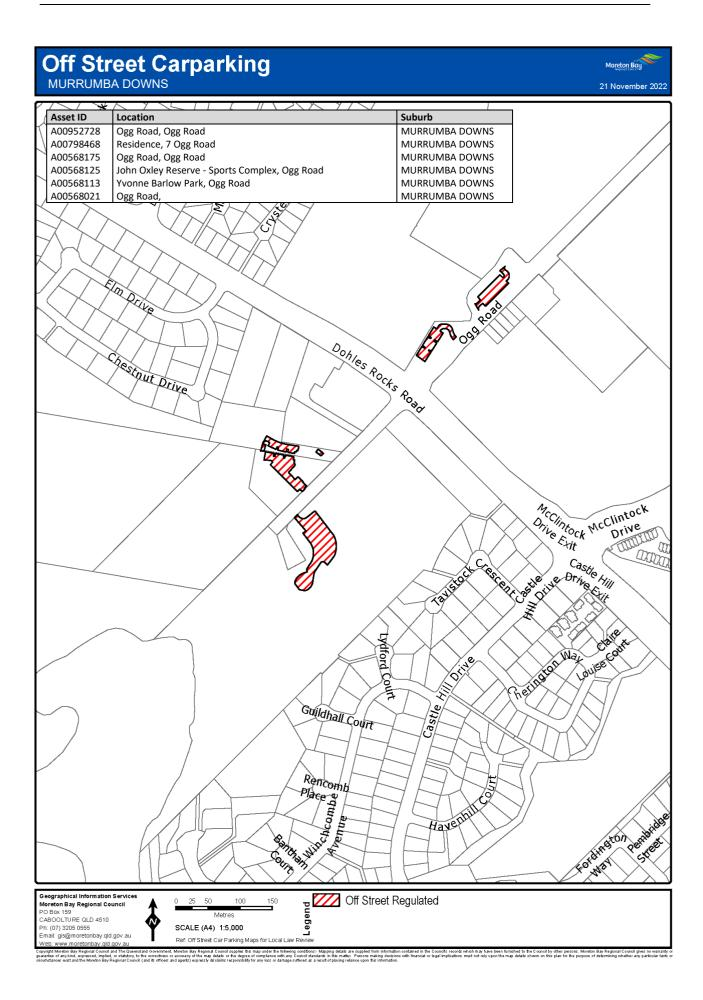


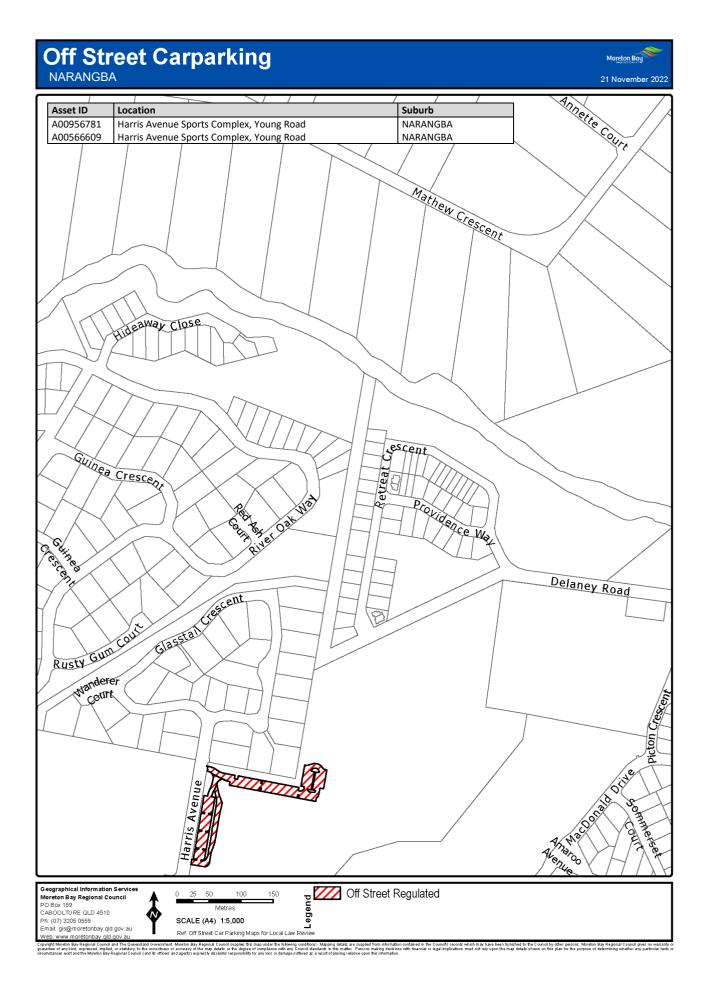
Copyright Moreton Bay Regional Council and The Queensland Government. Moreton Bay Regional Council supplies this map under the following conditions: Mapping details are supplied from information contained in the Council's records which may have been turnished to the Council by other persons. Moreton Bay Regional Council gives no wanted and you do guarantee with and council and the information contained in the Council and place to the council and the council and the Council by other persons. Moreton Bay Regional Council gives no wanted and you do guarantee with and council and the matter of the council or legal implicators must not rely upon the map details show on this plan to the puppose of determining whether any particular commandance scatt and the Moreho Bay Regional Council Council and the map details and participance with the matter of the council or legal implicators must not rely upon the map details show on this plan to the puppose of determining whether any particular commandance scatt and the Moreho Bay Regional Council Council and the map details and participance with the map details are used to place information and the Moreho Bay Regional Council Council and the map details and participance of determining whether any particular commandance scatt and the Moreho Bay Regional Council Council and the map details and participance of the standard or legal implicators must not rely upon the map details show on this plan to the puppose of determining whether any particular council and the temperature and the standard details and participance on the temperature and temperature details and persons and temperature details and temperature and temperature and temperature and temperature details and tempe

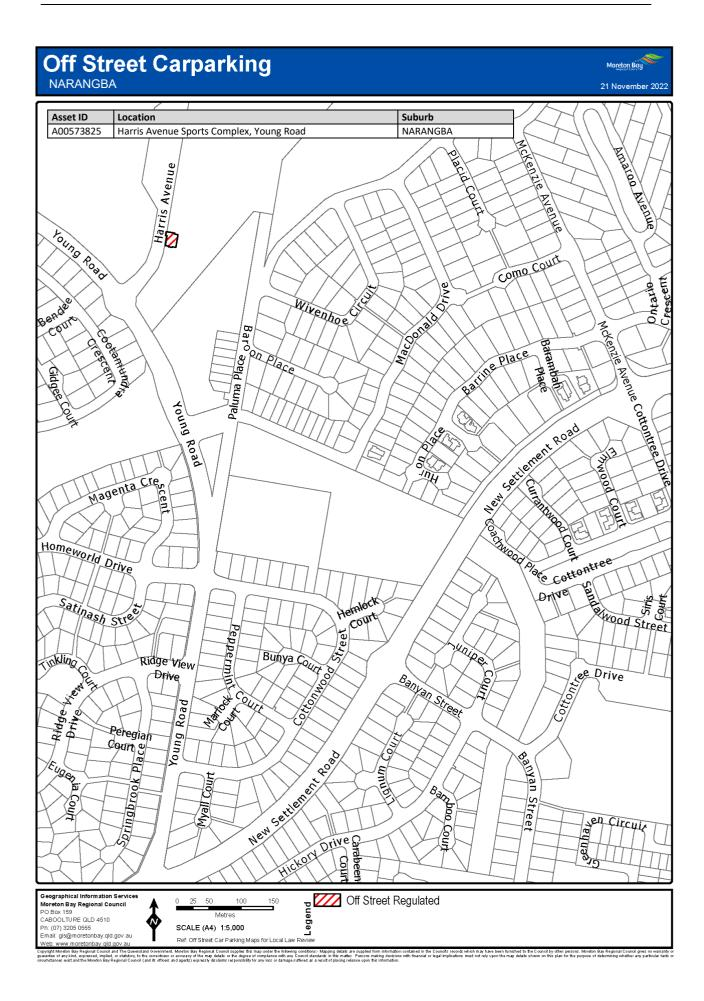


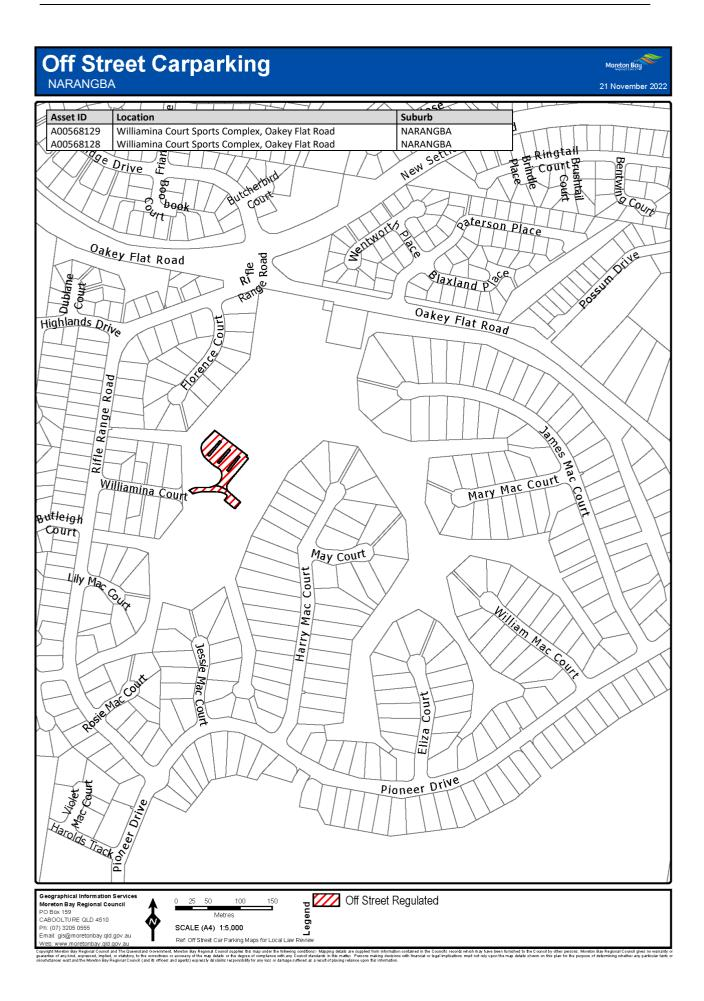


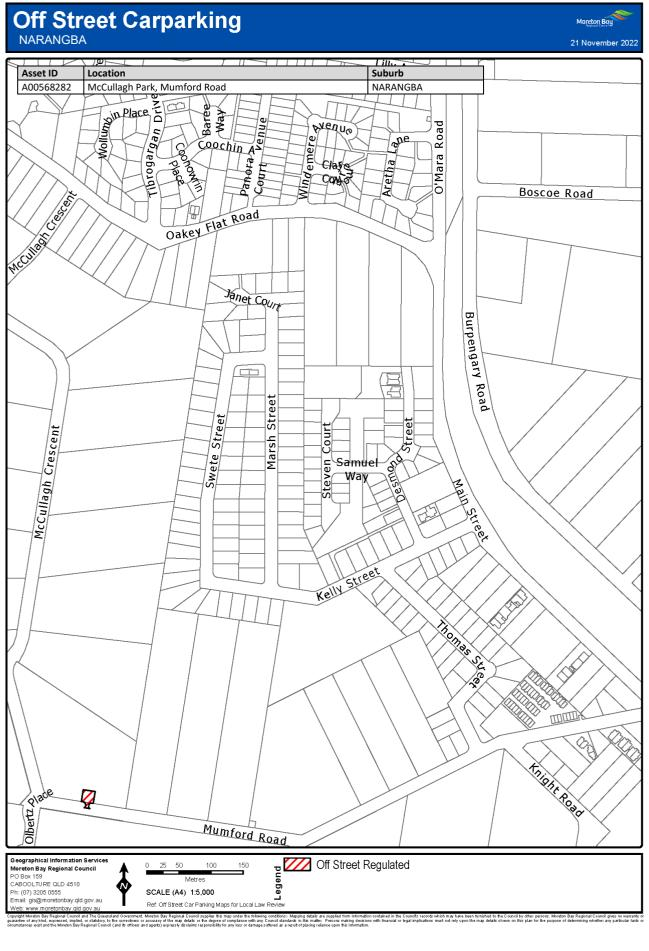










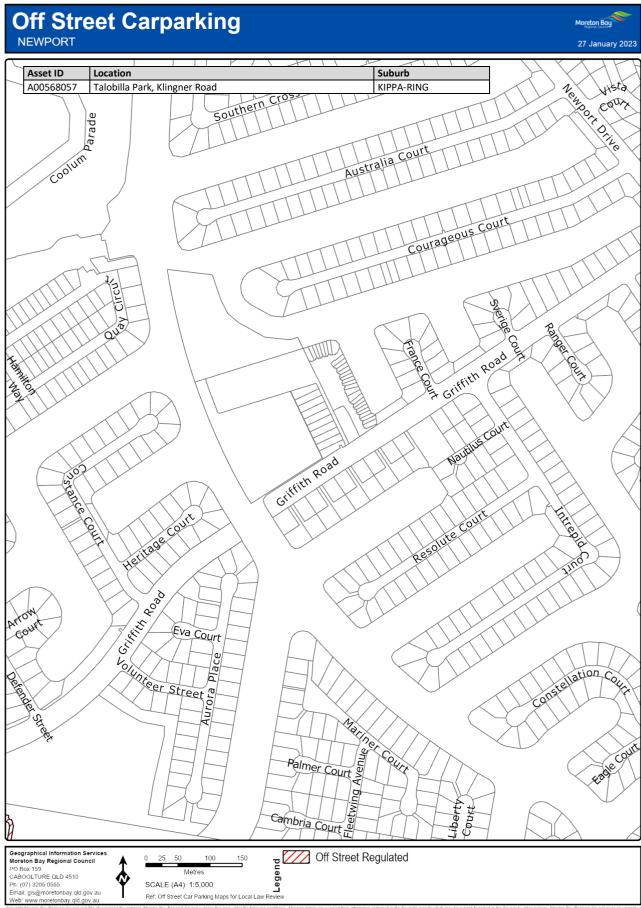


right Moren Bay Regiond Council and The Duenstand Advancement. Moreton Bay Regiond Council apposites this map under the following conditions: Mapping delait are supplied from information notatined in the Council's records which may have been functioned to the Council synchrony. Moreton Bay Regional Council apposites the map under the following conditions: Mapping delait are supplied from information notatined in the Council's records which may have been functioned to the Council synchrony. Moreton Bay Regional Council apposites the map under any particular matrixed or a factor matrixed in the Council's records which may have been functioned to the Council's records which may have been functioned to the Council's records and the factor of the map delaits are provided matrixed or a factor of the map delaits of the council's records which may have been functioned or factor matrixed or a factor of the map delaits of



right Morden Bay Regional Council and The Ouxeestand Overerment. Movelon Bay Regional Council apposes this may under the following conditions: Manging detable as expected from information notating in the Council's records which may have been furnished to the Council average. When the Bay Regional Council apposes the may under the following conditions: Manging detable as expected from information notating in the Council average. The council average is a support of the may under the Bay Regional Council apposes the may under the Sampling detable as expected from information notating in the Council average. The support and the Advention Bay Regional Council apposes the support of Council average is a support of the Sampling detable as a support of the Regional Council and the Sampling detable as a support of the Samp

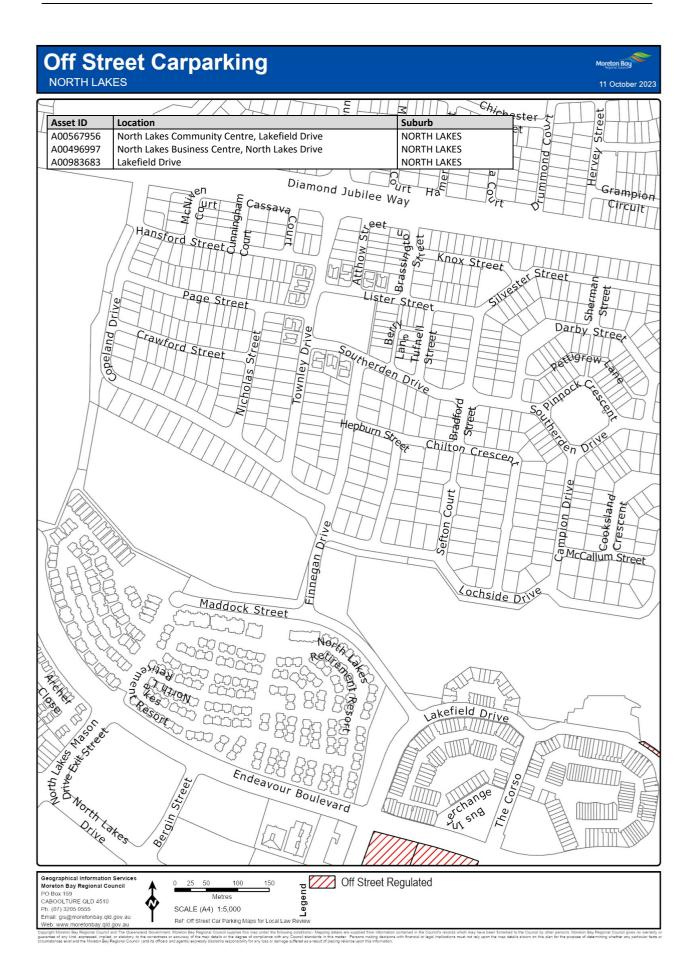


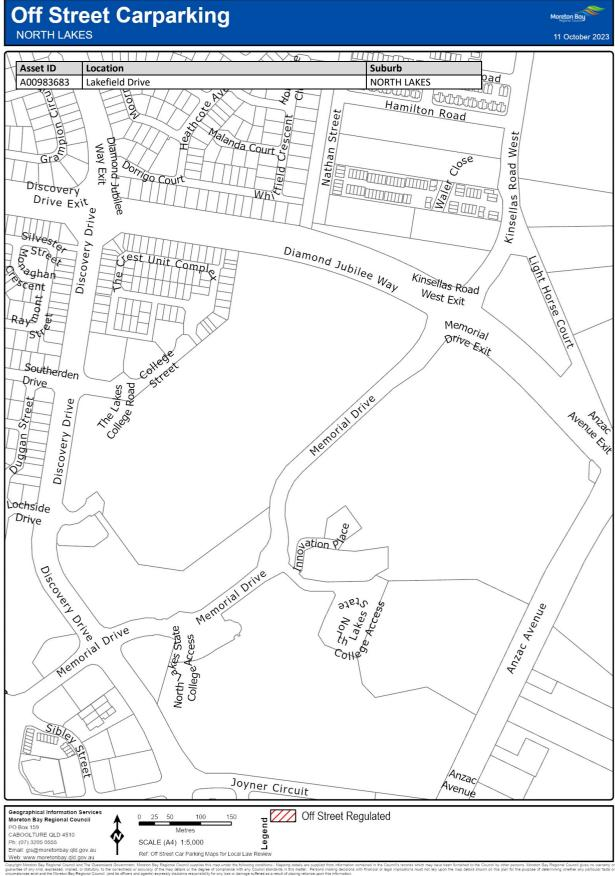


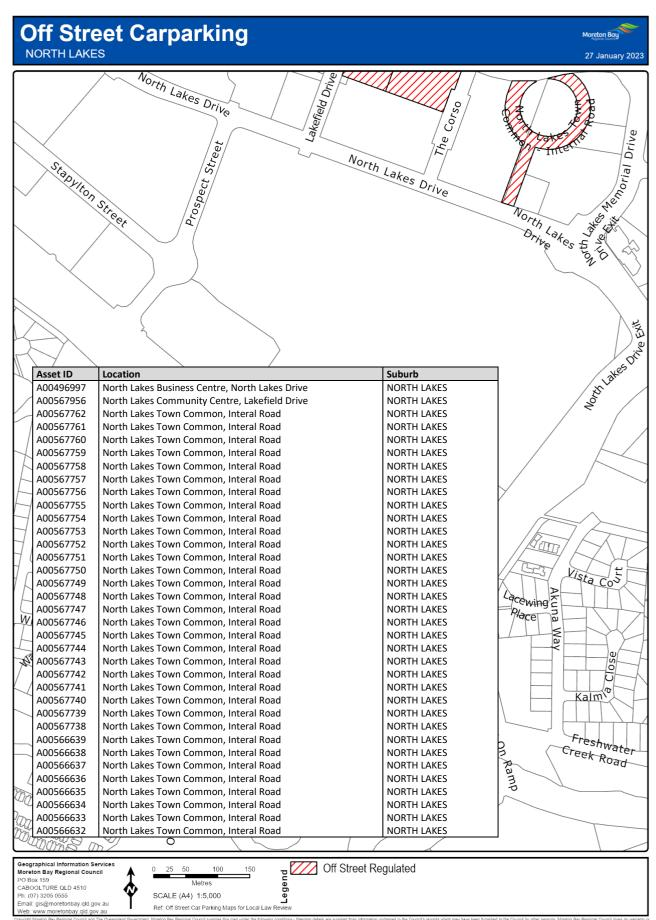




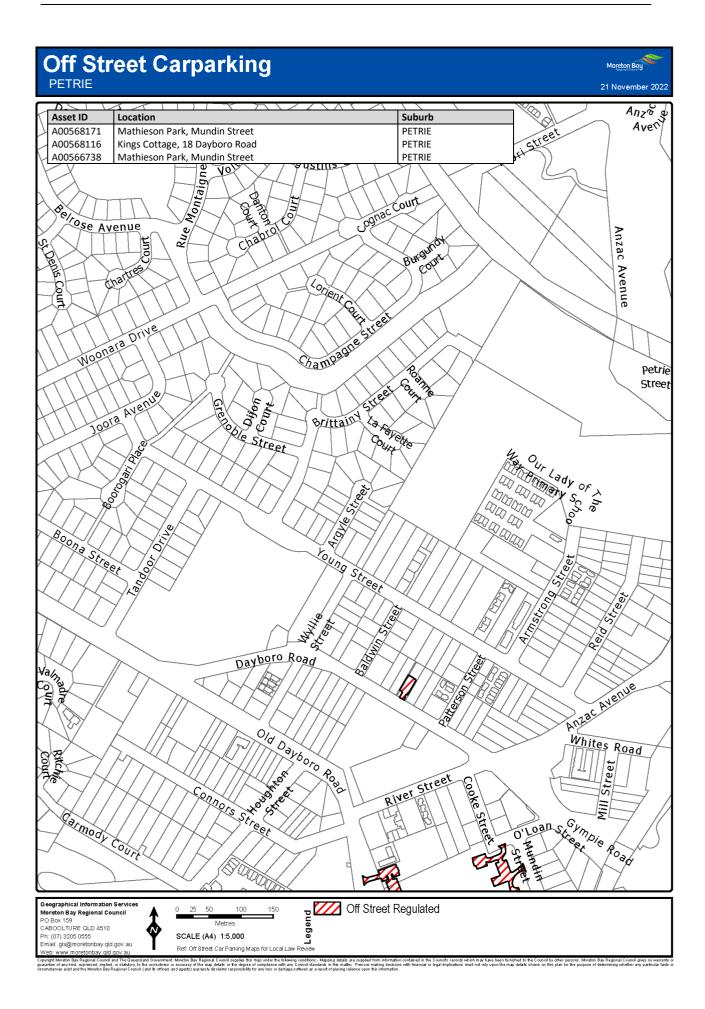






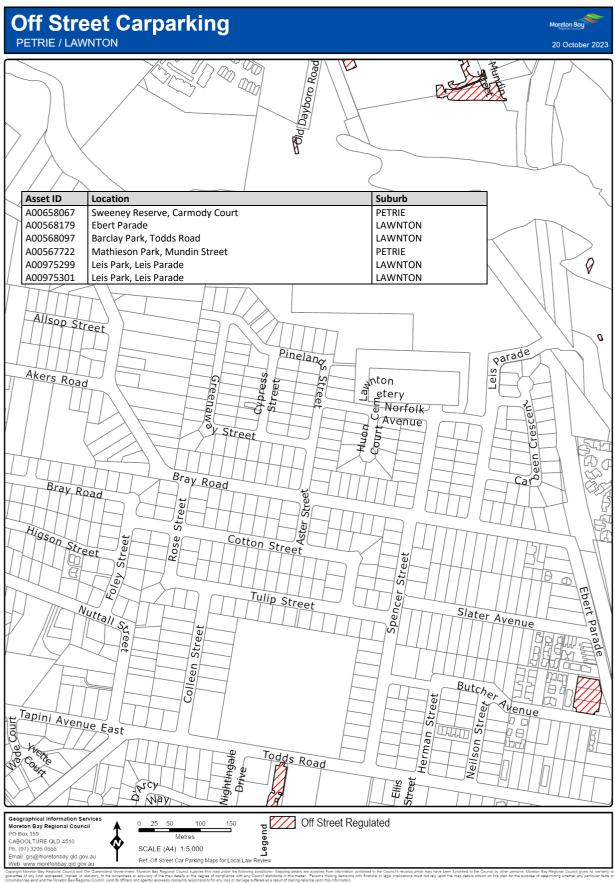


Cargorial Northin Six Regional Council and the Causel by Regional Council and the Regional Council and the Causel by Regional Council and the Regional Regional Council and the Regional Regional Council and the Regional Council and the Regional Council and the Regional Council and the Regional Regional Council and the Regional Regi

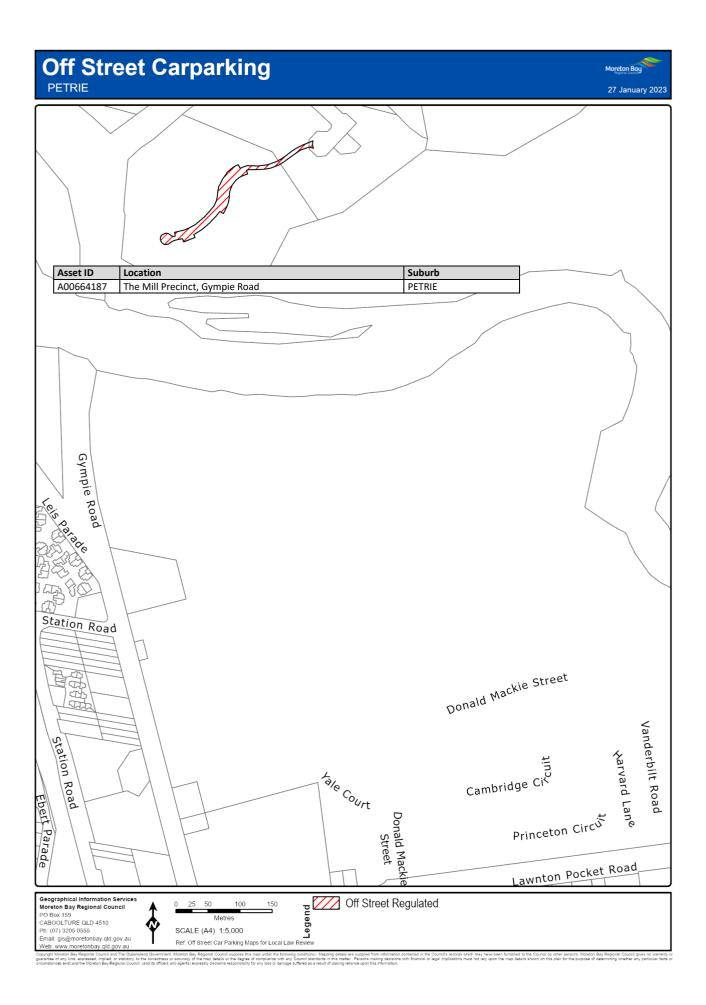


107



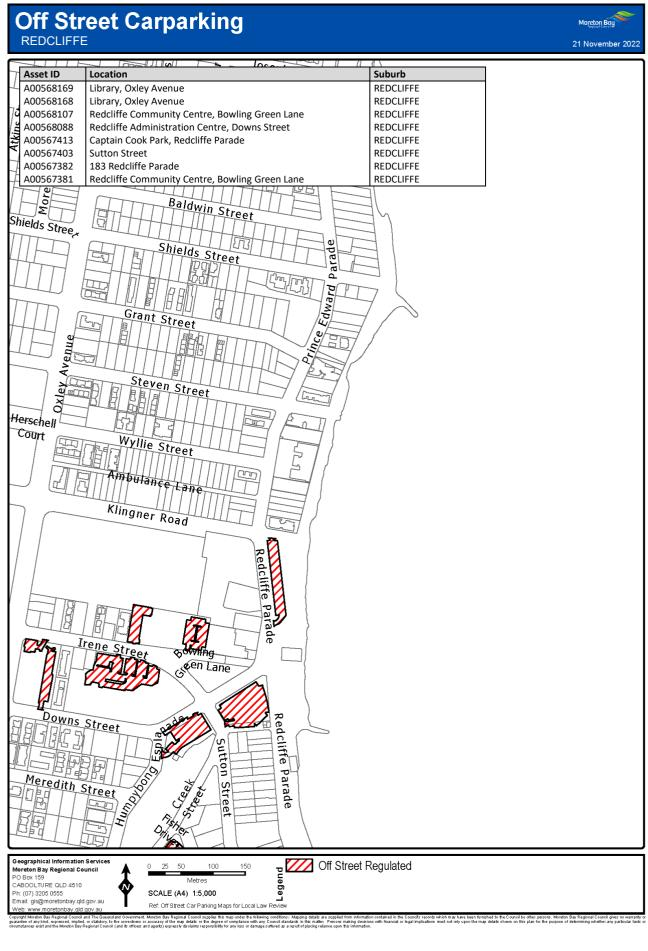


yright Moreton Bay Regional Council and The Queensland Go rantee of any kind, expressed, implied, or statutory, to the con umstances exist and the Moreton Bay Regional Council (and its the map details or the degree of cor

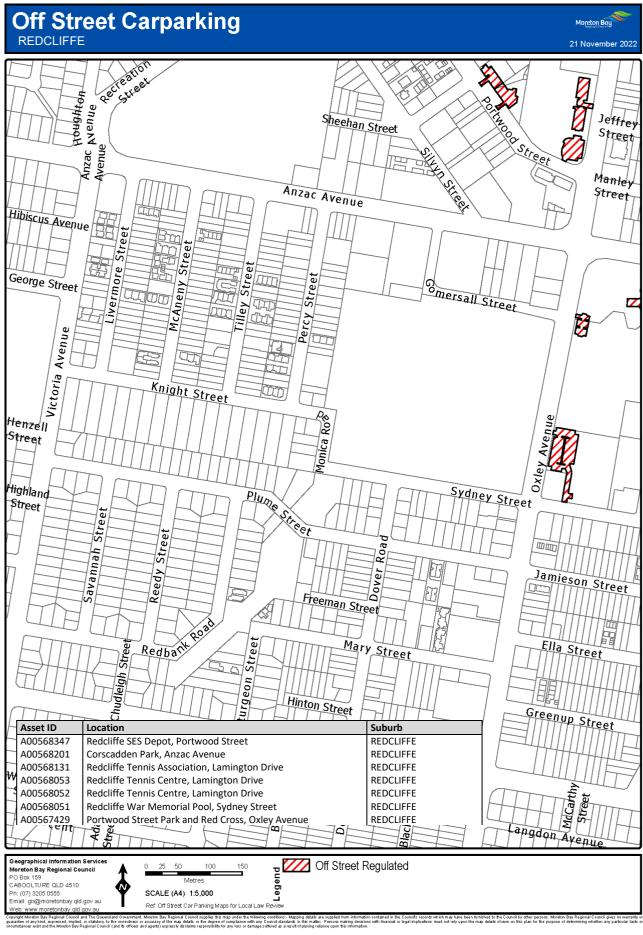


110

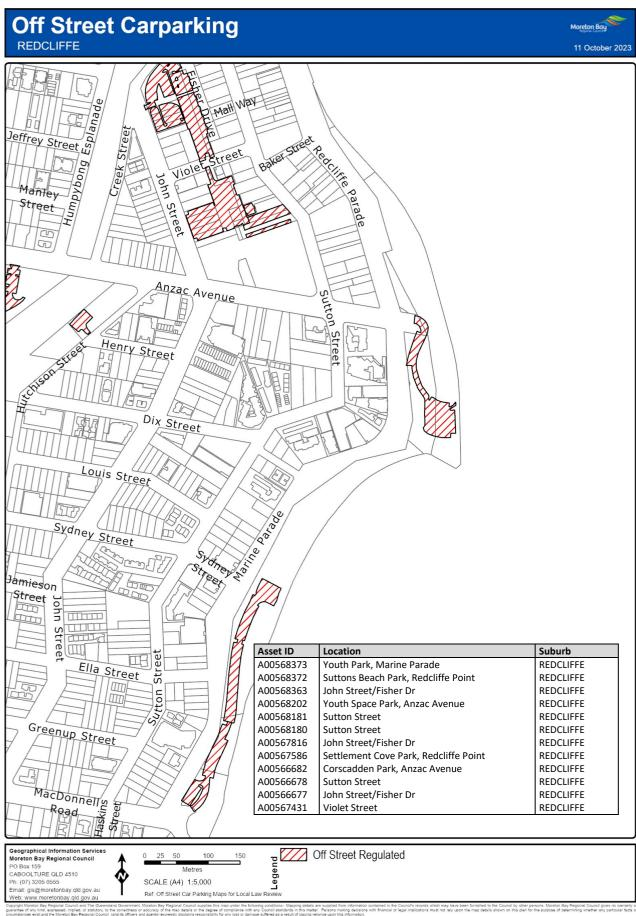




get two east up y regional council and The Disensellard to overment, Moreton Bay Regional Council syngles bits may mode the following conditions: Manual on the Disensellard to the Council's reader to the State and the State an



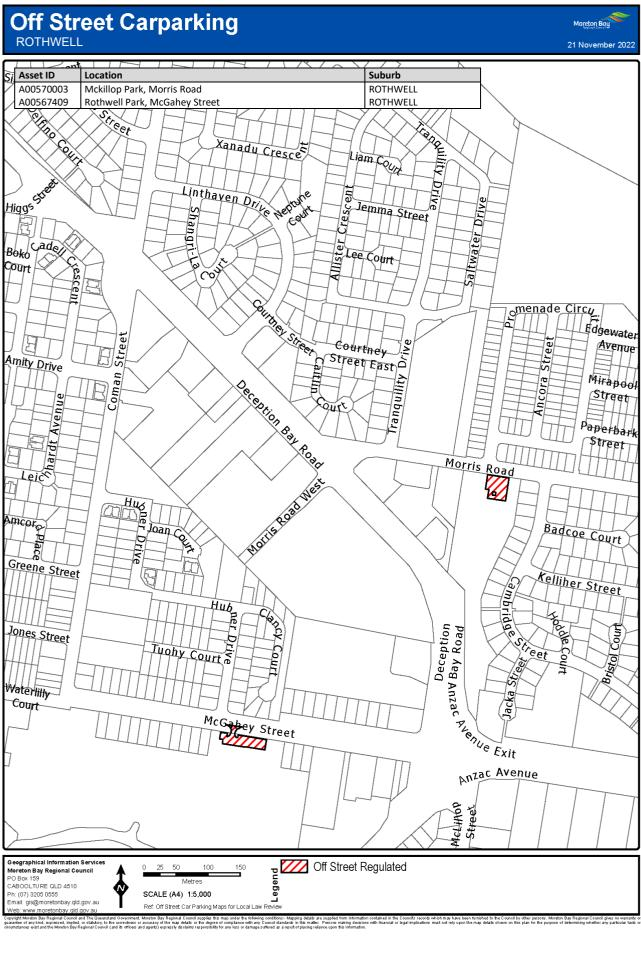
pit Med on Bay Regional Council and The Observation Methods Bay Regional Council appoints that may use the finance and the Observation reveals which may be been transied to the Council by other percent. Notebook Bay Regional Council appoints that may be been transied to the Council by other percent. Notebook Bay Regional Council appoints that may be been transied to the Council by other percent. Notebook Bay Regional Council appoints that may be been transied to the Council by other percent. Notebook Bay Regional Council appoints that may be been transied to the Council by other may be appointed on the tempoints of the Council by other percent. Notebook Bay Regional Council appoints that may be been transied to the Council by other percent. The tempoint of the tempoints of tempoints of tempoints of tempoints of tempoints of tem

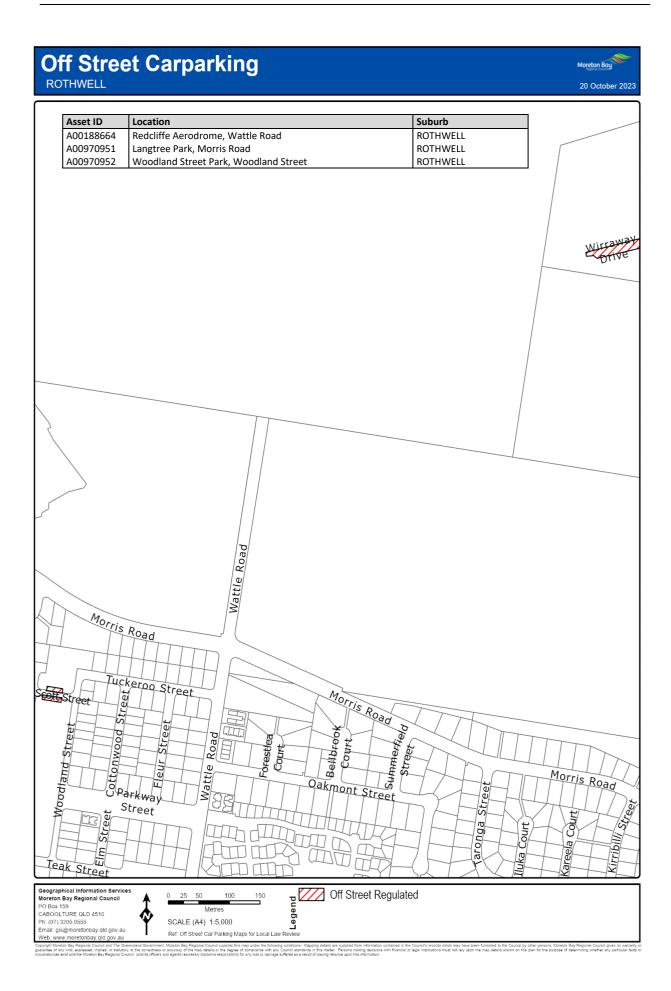


ght Moreton Bay Regional Council and The Queensland Government. Mor view of any kind, expressed, implied, or statutory, to the correctness or acc stances exist and the Moreton Bay Regional Council (and its officers and a



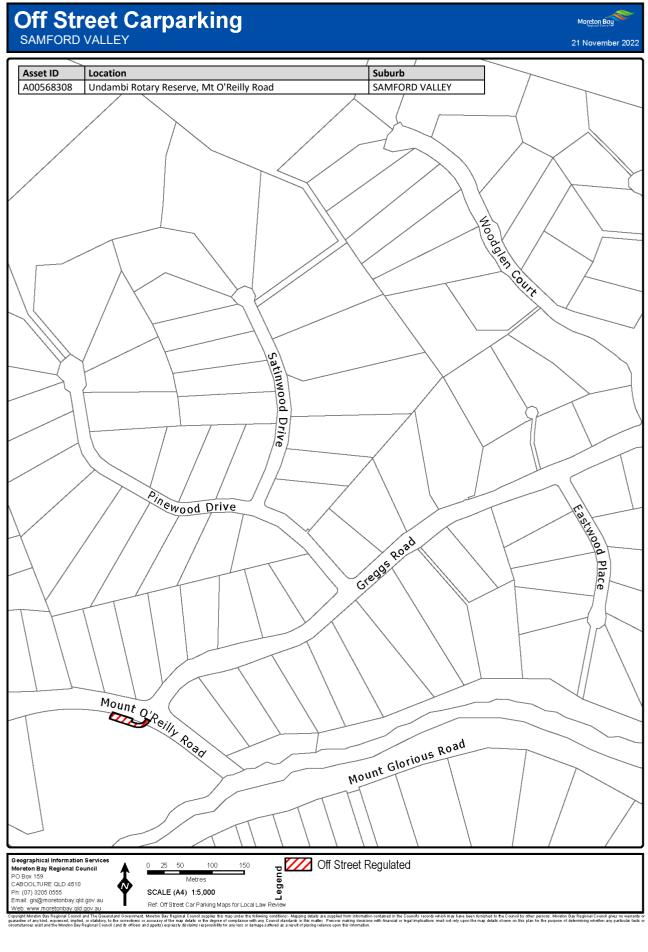
pright March Bay Regional Carcol and The Queendand Owverment. Morefore Bay Regional Carcol applies the trap used to the following conditions: Marching details are supplied from information contained in the Council's records which may have been functioned to the Council synthese process. Moreton Bay Regional Carcol applies the trap used to the following conditions: Marching details are supplied from information contained in the Council's records which may have been functioned to the Council synthese process. Moreton Bay Regional Carcol applies the trap used to applie the instance of any Kind, expressed, implied, or stations, to be concerbers or acoustry of the map details of the degree of compliance with any Council attandards in this matter. Featore making details cannot on legal implications must not rely upon the map details shown on this plan for the purpose of determining whether any particular mathemation.



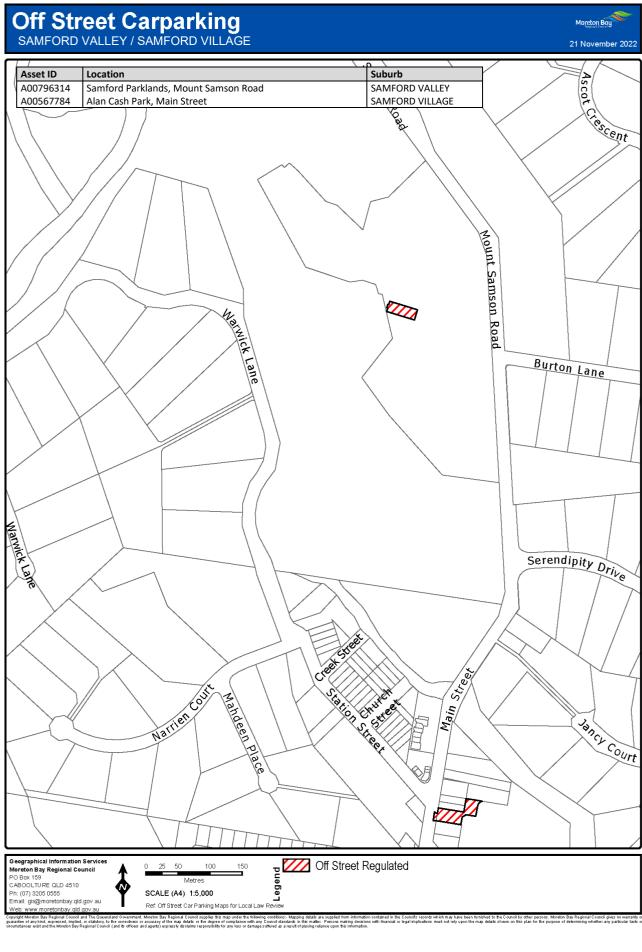




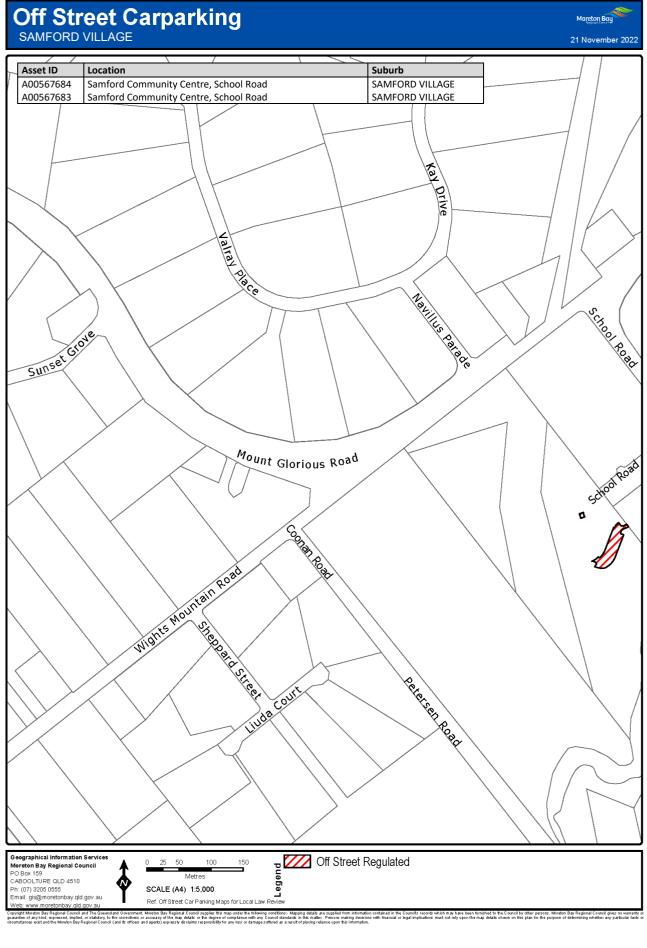
right Meetaba Bay Regional Council and The Queensland Vowerment, Meetine Bay Regional Council synghes this map under the following conditions: Maying delails are supplied from information contained in the Council's records which may have been turnished to the Council by other person. Revisor density development of the Marine Council synghes the map under the following conditions: Marine Council and and the Queensland Security of the Council and and the Council synghest are supplied for minimation contained or legal implications with internation with the Council and and the Council synghest are supplied for the Security of the Council and and the Council synthese main and the Council synthese map delails are supplied for the Council and and the Council and and the Council and the Council



pright March Bay Regional Courcil and The Queestained doversment. Moreton Bay Registed Courcil outpajes this may pute the toftwing conditions: A lighting details are supplied from information contained in the Courcil records which may have been furnished to the Courcil y other peesore. Moreton Bay Regional Courcil gives no suntex of any kind, expressed, implied, or stations; to the consciences are accounted on the public of the may beak or the degree of compliance with any Courcil standards in this matter. Peesore making decisions with financial or legal implications must not rely upon the may details shown on this plan for the public or discussion grant are supplied to account of the matter details shown on this plan for the public or discussion of the public or account of the public or account of the public or discussion of the public or account of the public or discussion of the public or account of the

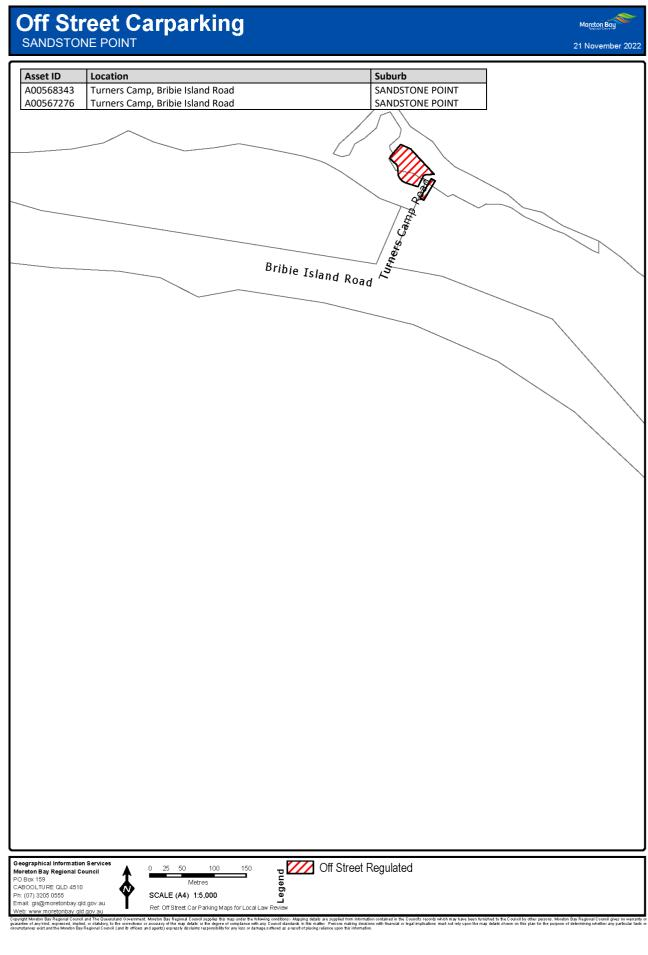


right Marchan Bay Regional Council and The Queestand Voveriment. Moreton Bay Regional Council applies the map under the following conditions: stategrap details are supplied from information contained in the Council are counted which may have been furnished to the Council y other persons. Moreton Bay Regional Council applies the map under the following conditions: stategrap details are supplied from information contained in the Council are counted which may have been furnished to the Council y other persons. Moreton Bay Regional Council applies the map under the following conditions: white are used for the following the following and the following conditions: the following conditions: white form information contained in the following the following whether any partice matchanes exist and the Moreton Bay Regional Council (and its offices and agents) expressible for any integration of the purpose of determining whether any partice matchanes are used of placing relations with financial or legal implications must net rely upon the map details shown on this plan for the purpose of determining whether any partice matchanes exist and the Moreton Bay Regional Council (and its offices and agents) expressible for any less or damage softened as a result of placing relations upon thancial or legal implications must net rely upon the map details shown on this plan for the purpose of determining whether any partice matchanes exist and the Moreton Bay Regional Council (and its offices and agents) expressible for any less or damage softened as a result of placing relations upon thancial or legal implications must net rely upon the map details the following softened are areas of the following relations and the following the present and the following the f





right Moren Bay Regional Council and The Gueenstand Owernment. Moverion Bay Regional Council apposes the image under the following conditions: Managing delait are supplied from information contained in the Council's records which may have been functional by other persons. Moverion Bay Regional Council apposes the supplied for any under Bay Regional Council apposes. The supplied base are supplied to the matter of any Kind, expressed, implied, or statket or, is the concenters or accurate of the mage dealts or the degree of compliance with any Council statket in the matter. Exercision making dealta are used in the Movember of again information contained are supplied to the mage dealta shown on this plan for the purpose of determining whether any pational matter exert of planing relation upon the information.



wight Norelon Bay Regional Council and The Government. Morelon Bay Regional Council supplies this map under the following conditions: Mapping details are supplied from information contained in the Council's records which may have been turniched to the Council by other persons. Morelon Bay Regional Council agrees no warranty or antee of any Nord, expressed, implied, as statutory, to the one details of the may details or the matter (associated in the matter expression matting details are supplied from information contained in the Council's records which may have been turniched to the Council by other persons. Morelon Bay Regional Council agrees of the support of details are not applied from information contained in the Council's records which may have been turniched to the Council by other persons. However, the support of details are supplied from information contained in the Council's records which may have been turniched to the Council's persons. Morelon Bay Regional Council agrees of the support of details in the matter. However, the support of the support of details in the matter extension of the support of the support of details are supplied from the support of the supp

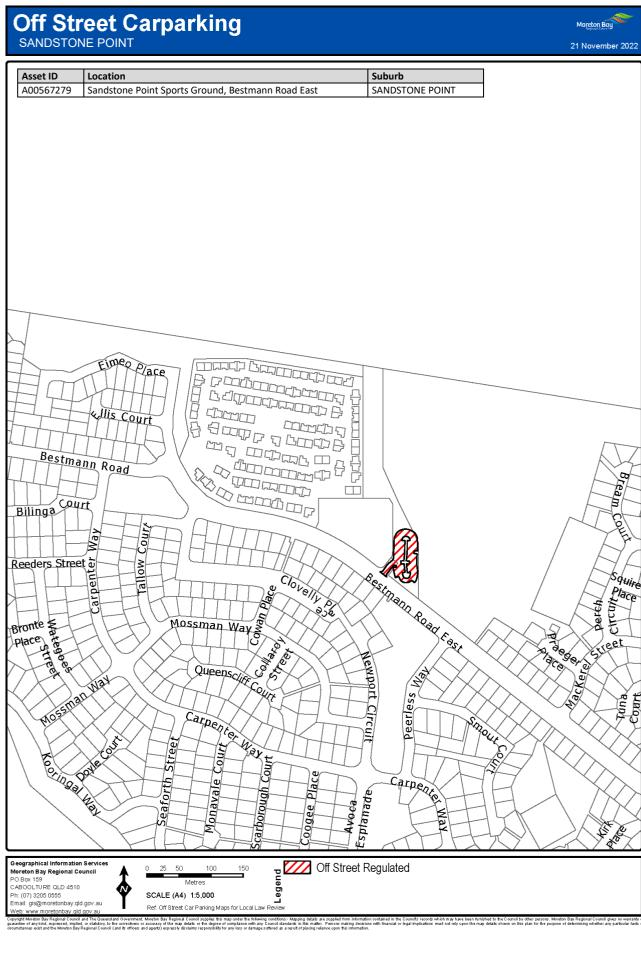
Off Street Carparking

Moreton Bay

21 November 2022

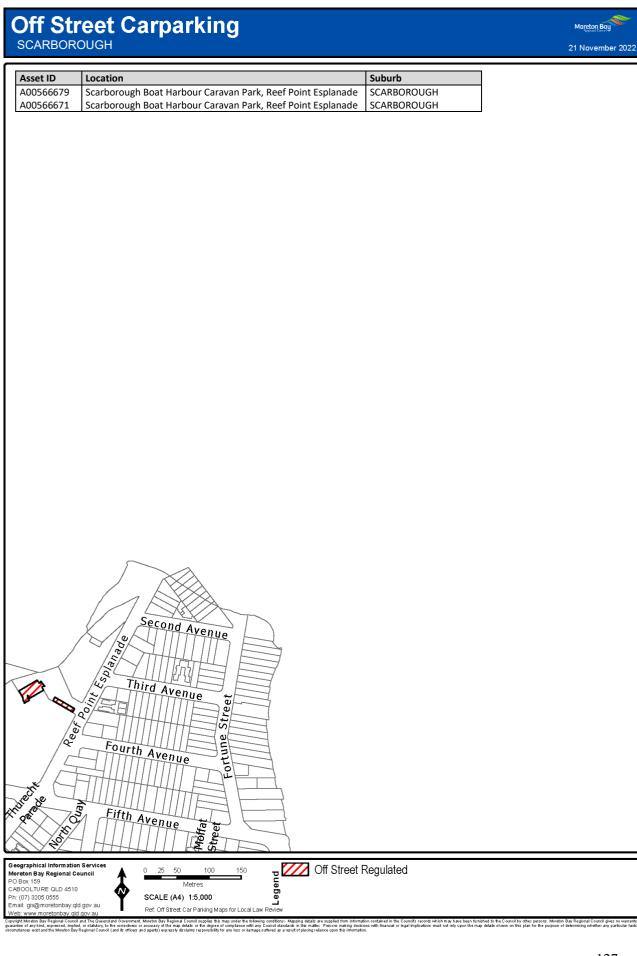
	· · · · · · · · · · · · · · · · · · ·		
ANDESGAS: Turner Camp, Bribe Island Road SANDSTONE POINT ANDSG724 Kal-ma-kuta Drive Park, Bribe Island Road SANDSTONE POINT SANDSTONE POINT SANDSTONE POINT	Asset ID	Location	Suburb
ADDSSEAD: Hummers Camp, Bribe Island Road SANDSTONE POINT SANDSTONE POINT SANDSTONE POINT SANDSTONE POINT SANDSTONE POINT SANDSTONE POINT SANDSTONE POINT			
ADDSC212: NUMBER Rel-ma-kuta Drive Park, Brible Island Road SANDSTONE POINT SANDSTONE POINT ADDSC723: Nal-ma-kuta Drive Park, Brible Island Road SANDSTONE POINT			
ADDSG7241 Kal-ma-kutza Drive Park, Britbie Island Road SANDSTONE POINT ADDSG7231 Kal-ma-kutza Drive Park, Britbie Island Road SANDSTONE POINT SANDSTONE POINT SANDSTONE POINT SANDSTONE POINT SANDSTONE POINT			
ADDSGT2200 Kall mak kuta Drive Park, Brible Island Road ANDSTONE POINT SANDSTONE POINT SANDSTONE POINT			
Autoscust Sautoscust			
	A00567240	Kal-ma-kuta Drive Park, Bribie Island Road	SANDSTONE POINT
	A00567239	Kal-ma-kuta Drive Park, Bribie Island Road	SANDSTONE POINT
O Box 159 Metres SCALE (A4) 1:5,000 Ref. Off Street Car Parking Maps for Local Law Review Ref. Off Street Car Parking Maps for Local Law Review	Geographical Information		Hile Ball E Shint Rec 135
O Box 159 Metres SCALE (A4) 1:5,000 Ref. Off Street Car Parking Maps for Local Law Review Ref. Off Street Car Parking Maps for Local Law Review			Regulated
Veb: www.moretonbay.gld.gov.au Ref. Off Street Car Parking Maps for Local Law Review	PO Box 159	Metres E	·
Veb: www.moretonbay.gld.gov.au Ref. Off Street Car Parking Maps for Local Law Review	CABOOLTURE QLD 4510		
Meb: www.moretonbay.qld.gov.au Ref. Un Street Car Parking Maps for Local Law Review			
	Web: www.moretonbay.gld.	gov.au Ref. Off Street Car Parking Maps for Local Law Review	

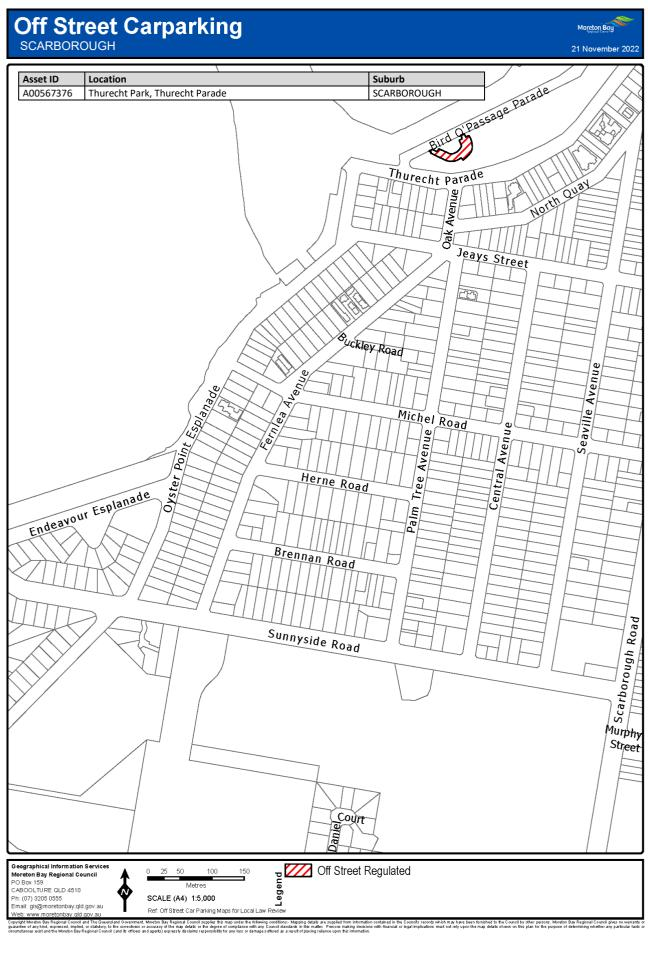
Copyright Nordens Bay Regional Couroll and The Queestand Overment. Moreton Bay Regional Courol appies the map under the following conditionant Mapping delata are supplied from information contained in the Council service in which may have been furnished to the Council by other persons. Moreton Bay Regional Courol appear no warranty or guarantee of any information courses and prevention of the courol by other persons. Moreton Bay Regional Courol appear no warranty or guarantee of any information courses and prevention of this plan for the purpose of determining whether any particular states or origometances exist and the Moreton Bay Regional Council (and its offices and appearb) expressly declaims responsibility for any loss or damage suffered as a result of planing relation on this information.



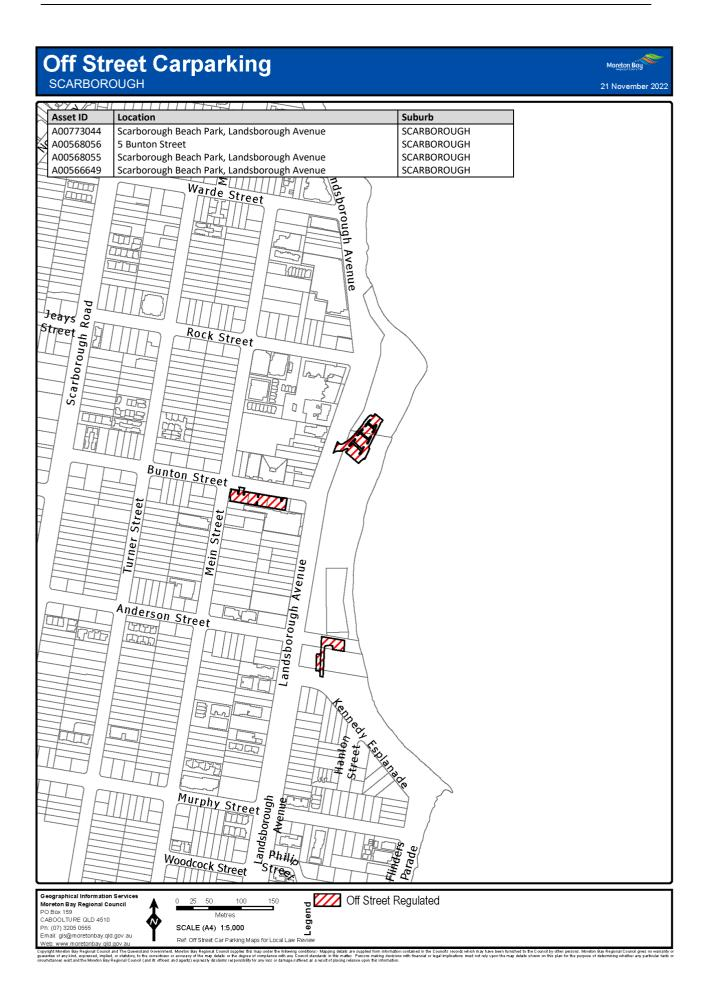
right Morden Bay Regional Council and The Ouxeestand Overerment. Movelon Bay Regional Council apposes the map under the following conditions: Manging detable as expected from information notating in the Council's records which may have been furnished to the Council average the second suppose the map under a novel and and the council second second which may have been furnished to the Council average the second second and the second second and the second se Second seco





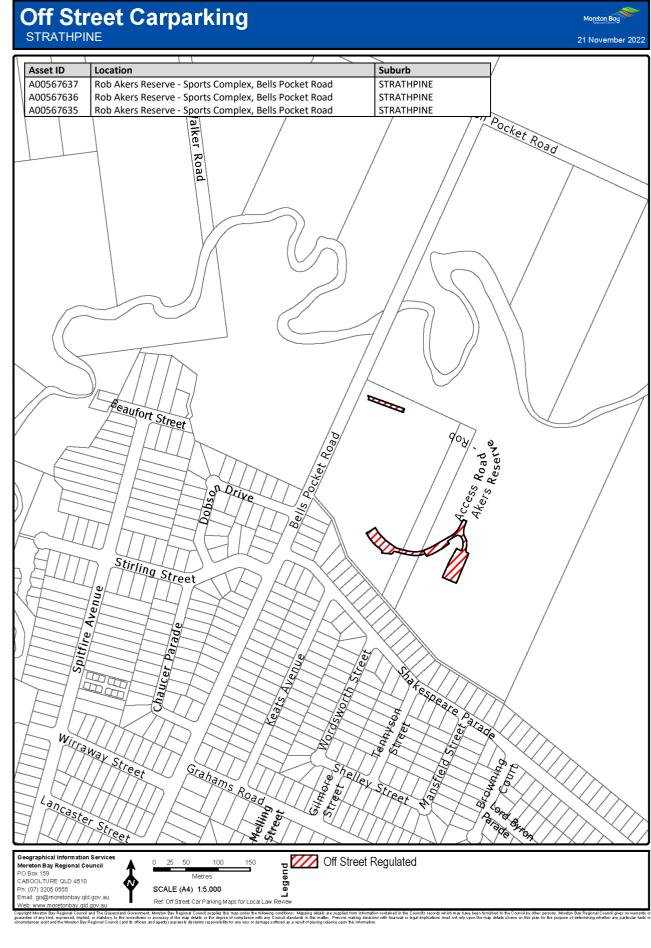


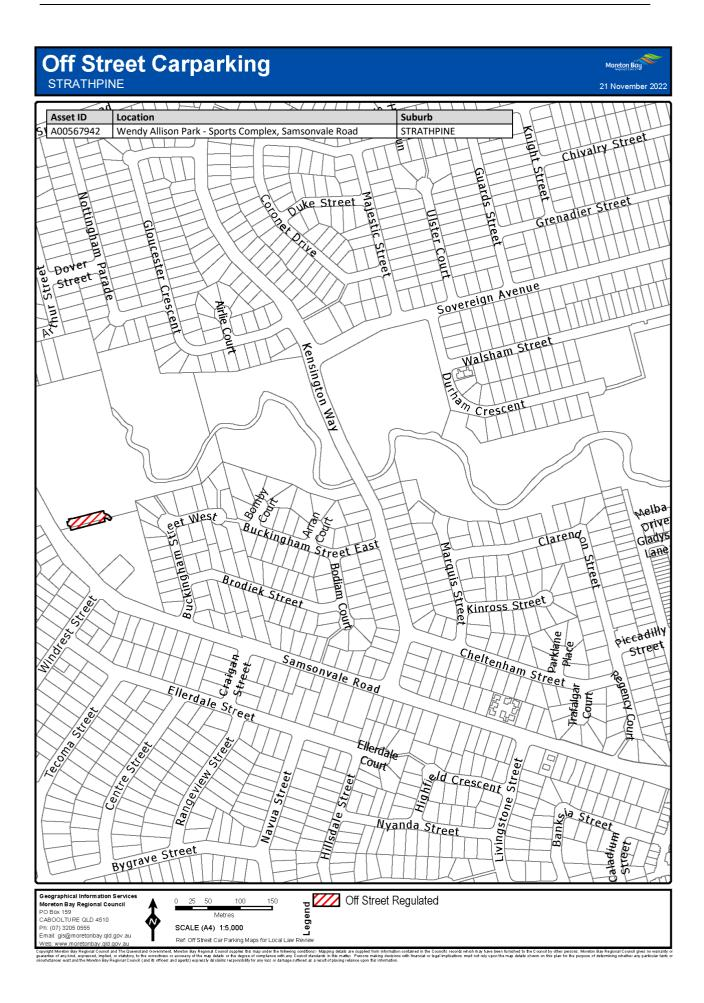
right Marchan Bay Regional Council and The Queestand Overement. Meeton Bay Regional Council applies the the following conditions: Algeing details are supplied from information contained in the Council are cound in which may have been funnished to the Council are council by Mee persons. Moreton Bay Regional Council gives no attend are discogressions and financial or legal implications must not rely upon the map details shown on this plan for the purpose of determining whether any parlios meets and rely regional Council gives no attend are supplied to the Moreton Bay Regional Council gives no attend are supplied to the map details shown on this plan for the purpose of determining whether any parlios must not rely upon the map details shown on this plan for the purpose of determining whether any parlios metation.





right Marchan Bay Regional Council and The Queestand Overement. Meeton Bay Regional Council applies the the following conditions: Algeing details are supplied from information contained in the Council are cound in which may have been funnished to the Council are council by Mee persons. Moreton Bay Regional Council gives no attend are discogressions and financial or legal implications must not rely upon the map details shown on this plan for the purpose of determining whether any parlios meets and rely regional Council gives no attend are supplied to the Moreton Bay Regional Council gives no attend are supplied to the map details shown on this plan for the purpose of determining whether any parlios must not rely upon the map details shown on this plan for the purpose of determining whether any parlios metation.



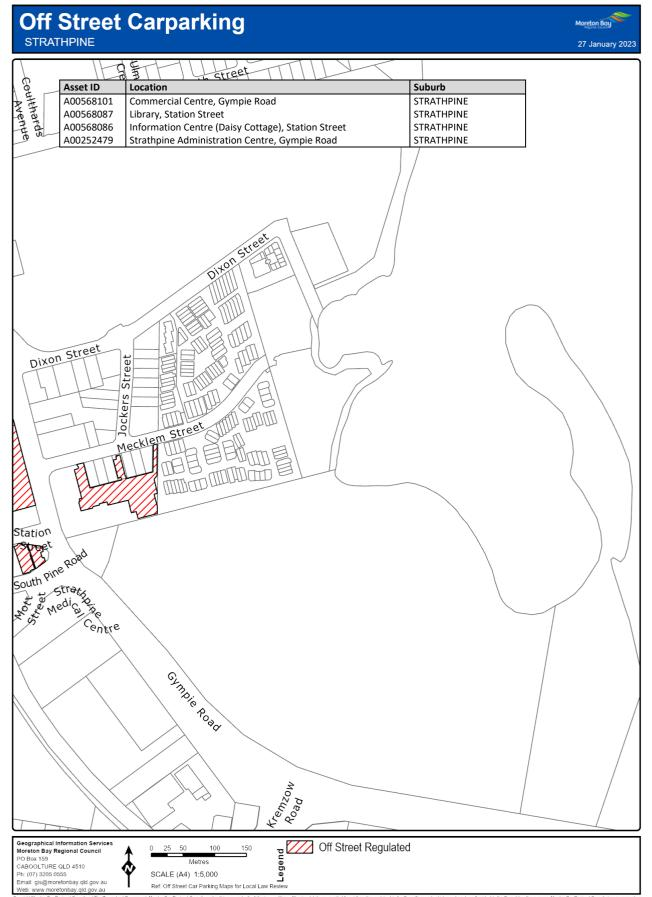


Off Street Carparking STRATHPINE

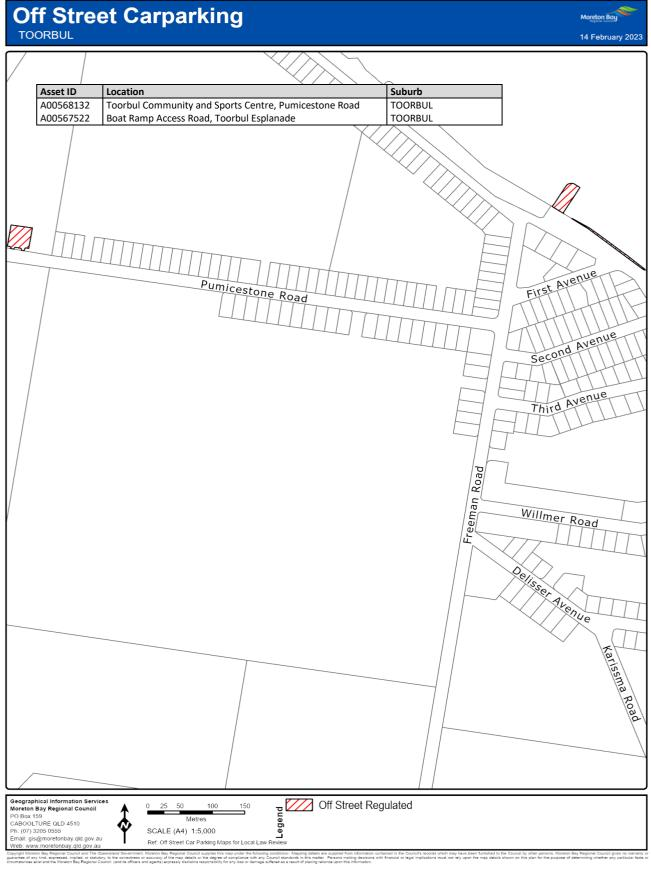
Moreton Bay 21 November 2022



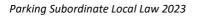
Copyright Moredon Bay Regional Council and The Outeraland Overenment. Moreton Bay Regional Council supplies this map under the following conditions: Mapping details are supplied from information contained in the Council and have been trainished to the Council by other persons. Moreton Bay Regional Council gives no warranty or guarantees of any load, expressed, implied, or stadawy, is the contexters or associatory of them de Market of the Council by other persons. Moreton Bay Regional Council gives no warranty or comparison of any load, expressed, implied, or stadawy, is the contexters or associatory of them de Market of the Council stadawy is the any candidation on the site of an indication on the plan for a stadawy is the Market of the Section market. Tersons marking debetions with framadi or legal implications must not rely upon the map debits shown on this plan for the purpose of determining whether any particular tacts or colorandances exists and the Markets Day Regional Council Council gives press the debutes and general system of the Market Day Regional Council and the state of a colorandation of the state of the Market Day Regional Council and the Endet of the General Day and the Section on the system of the Section on the system of the state of the Section on the system of the Section of the system of the Section on the system of the Section on the system of the Section Day Regional Council and the Section on the Section Day Regional Council and the Sectio

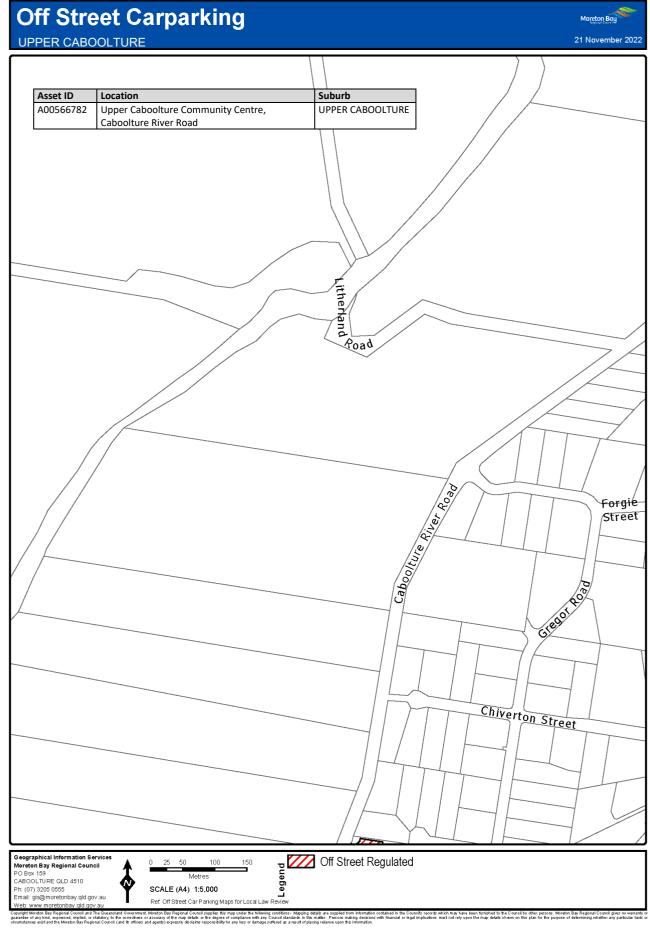


Compared Notices Tax Pagesed Council and The Councells and the Second Bary Register Council and the Second Bary Register C

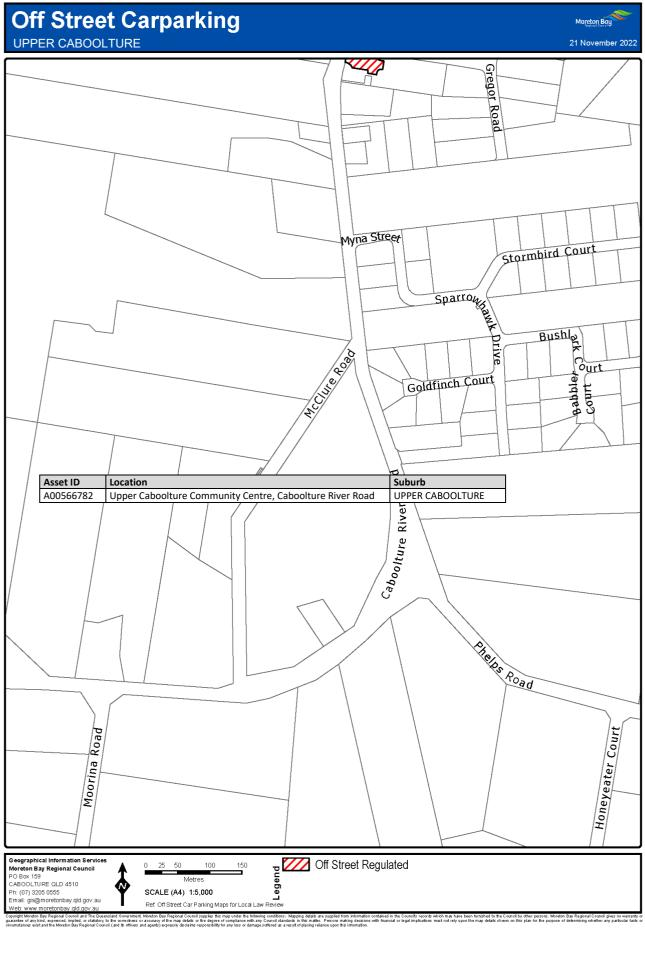


ght Moreton Bay Regional Council and The Queensland Go ritee of any kind, expressed, implied, or statutory, to the com stonces exist and the Moreton Bay Regional Council (and its

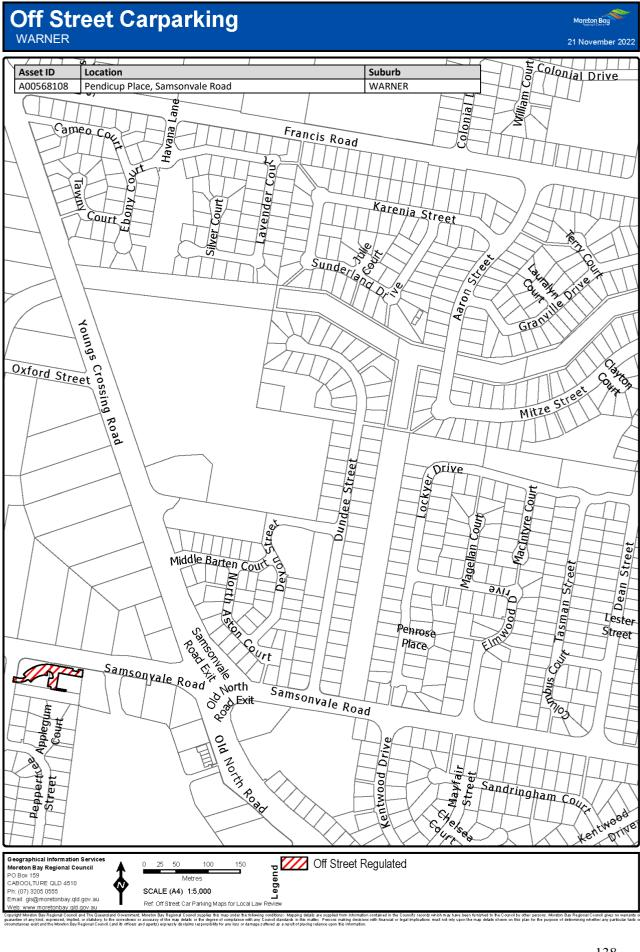




tight Morelon Bay Regional Council and The Queencland Owerment, Morelon Bay Regional Council supples the map under the following conditions:) Mapping defails are supplied from information contained in the Council seconds which may have been turished to the Council by other persons. Morelon Bay Regional Council applied the oppose of default are supplied from information contained in the Cauncil seconds which may have been turished to the Council by other persons. Morelon Bay Regional Council applied the oppose of default are supplied from information contained in the Cauncil by other persons. Morelon Bay Regional Council applied the any particular facto or atomic exist and the Morelon Bay Regional appendix persons the oppose of defaultion are provided facto or atomic exist and the Morelon Bay Regional appendix persons the oppose of defaulting persons and the council and the suppose of defaulting persons and the oppose of the suppose of defaulting persons and the council and the suppose of the suppose of defaulting persons and the suppose of the suppose of defaulting persons and the suppose of the suppose of defaulting persons and the suppose of the suppose of



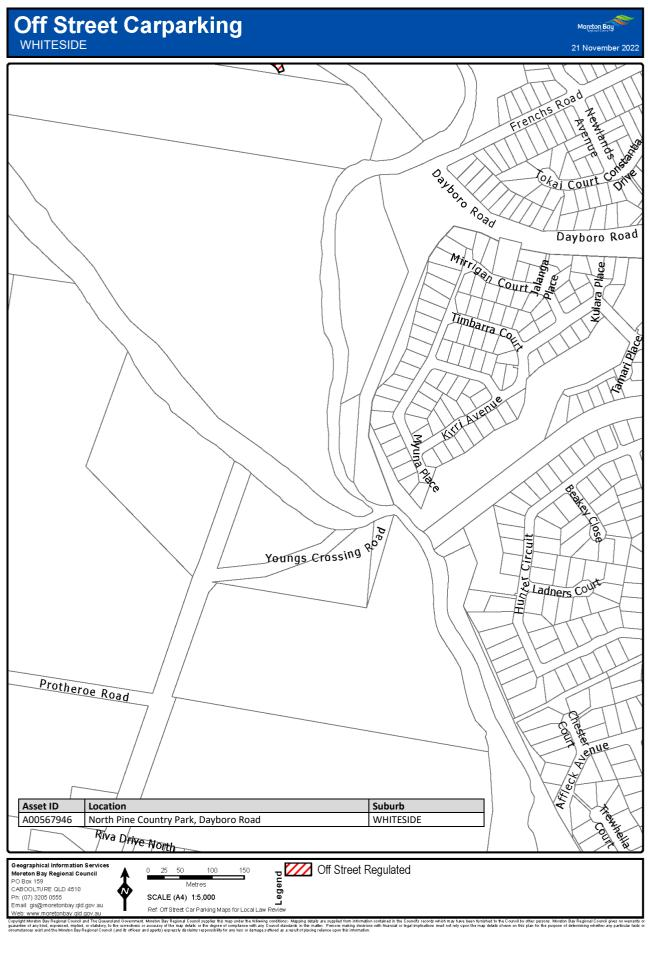
oph Morelon Bay Regional Courol and The Queensland Overnment, Morelon Bay Regional Courol supplex the map under the toblowing conditions: Mapping details are supplied from information contained in the Courol's records which may have been turnished to the Courol by other persons. Morelon Bay Regional Courol applies the map under the toblowing conditions: Mapping details are supplied from information contained in the Courol's records which may have been turnished to the Courol by other persons. Morelon Bay Regional Courol applies the map under the toblowing conditions: Mapping details are supplied from information contained in the Courol's records which may have been turnished to the Courol by other persons. Morelon Bay Regional Courol applies the map under the toblowing conditions: Mapping details are supplied from information contained in the Courol's provide to a course of the termining whether any particular factor or atomic exist and the Morelon Bay Regional applies) provide distinger providing regions (from kics can applied are and the provide are and to factoring calmon uses on the information.



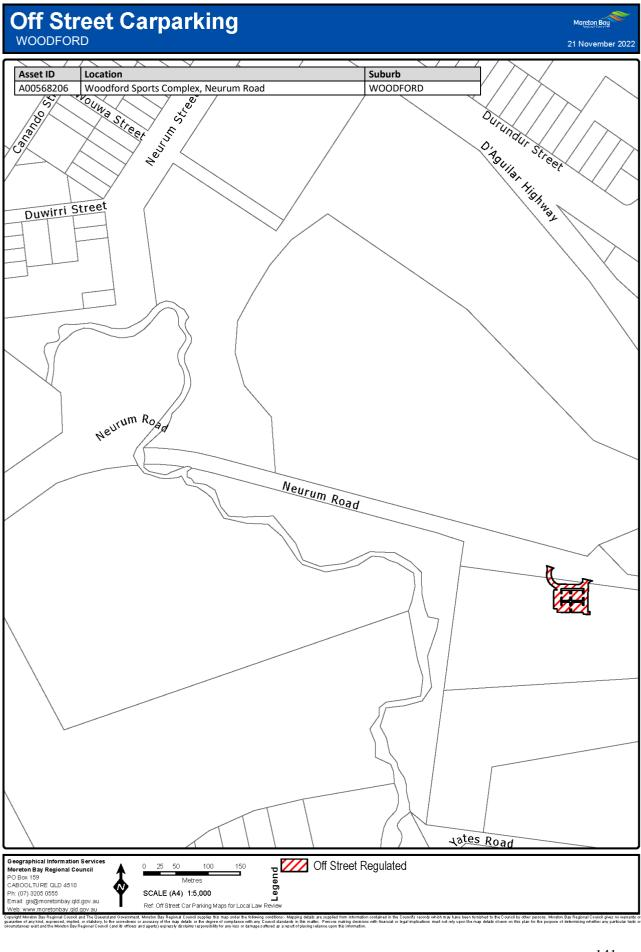
vight Moraton Bay Regional Council and The Queenstand Vovenment. Movetion Bay Regional Council syspiles this map under the following conditions: Moration Bay Regional Council syspiles the map under the following conditions: Moration Bay Regional Council syspiles the map under the following conditions: Moration Bay Regional Council syspiles the map under the following conditions: Moration Bay Regional Council syspiles the map under the following conditions: Mark The Standard In the matter data with an expected in the Council strategies with instancial or legal implicators must not rely upon the map debias shown on this plan for the purpose of determining understands with the Moration Bay Regional Council (and its officies and agents) expressibility for any loss or damage artifiered as a receil of placing relatione upon the information.



ight Mer dans Big Regional Council and The Devectual downerment. Mereino Big Regional Council spagine this may under the following conditions: Many Big Regional Council spagine this may under the following conditions: Way Regional Council spagine this may under the following conditions: Way Regional Council spagine the may under the following conditions: Way Regional Council spagine the may under the following conditions: Way Regional Council spagine the may under the following conditions: Way Regional Council spagine the may under the following conditions: Way Regional Council spagine the may under the following conditions: Way Regional Council spagine the may under the following conditions: Way Regional Council spagine the may Regional Council spagine the may under the may Regional Council spage following with framound or negating deviates and the following deviates and the may Regional Council spage following with framound or negating deviates and the following deviates and t



wight Marelon Bay Regional Council and The Duestaland Government. Morelon Bay Regional Cound supplier this map under the blowing conditions: Mapping delails are supplied from information contained in the Council's records which may have been tamabed to the Council by other persons. Morelon Bay Regional Council gives no was atlete of any Mind, expressed, implied, or stadiuty, to be one delate of a delate of council and the may have been tamabed to the Council by other persons. Morelon Bay Regional Council gives no was atlete of any Mind, expressed, implied, or stadiuty, to be one addets of the may delate at the council and the divest of the may delate at the persons of delatemining whether any patioular mature exist and have the may fastering attempt and the may delate at the council attempt of the may delate state of placing relative point bain.



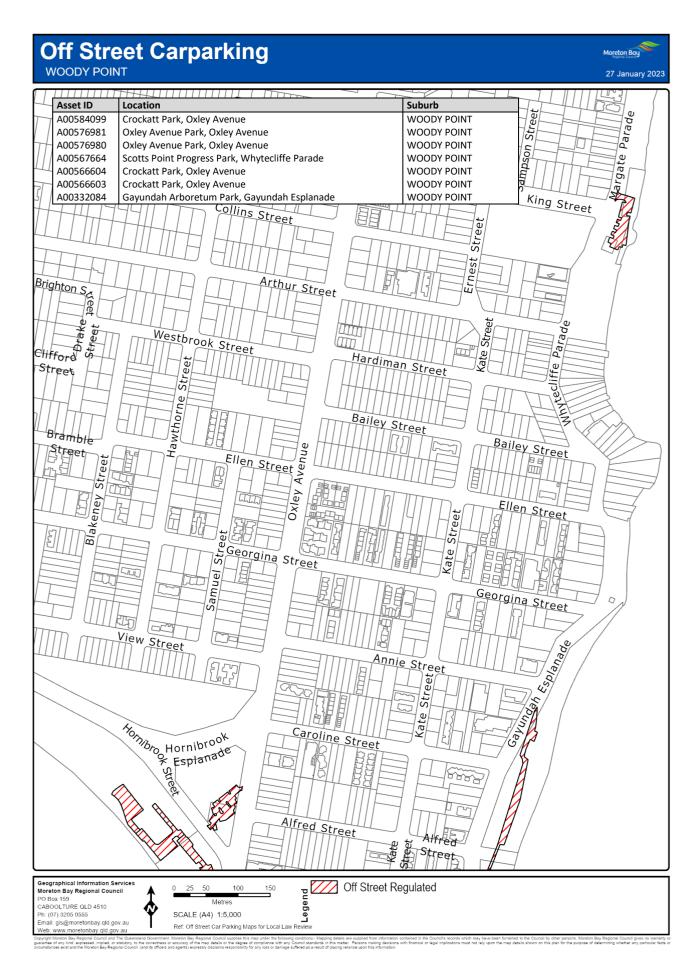
right Marchen Bay Regional Council and The Divendend Ad Overrament. Morehon Bay Regional Council appojets this map under the following conditions: Marging details are supplied from information contradient in the Council records which may have bears transibed to the Council records and the map have bears transibed to the Council records and the map have bear transibed to the Council records and the map have bears transibed to the Council records and the map have bears transibed to the Council records and the map have bears transibed to the Council records and the map have bears transibed to the Council records and the map have bears transibed to the Council records and the map have bears transibed to the Council records and the map have bears transibed to the Council records and the map have bears transibed to the Council records and the map have bears transibed to the Council records and the map have bears transibed to the Council records and the map have bears transibed to the Council records and the map have bears transibed to the Council records and the map have bears transibed to the Council records and the map have bears transibed to the Council records and the map have bears transibed to the Council records and the map have bears transibed to the Council records and the map have bears transibed to the Council records and the map have bears transibed to the Council records and the map have bears transible to the purpose of determine management of the Market bay Regional Council (and its different and peet) expected during transition and transition of the map have bears transition of the map have bears transition of the purpose of determine management of the Market bay Regional Council (and its different and peet) expected during transition of the purpose of determine management of the map have bears transitioned on the purpose of determine management of the map have bears transitioned on the purpose of determine management of the map have bears transitioned on the purpose of determine management of the map

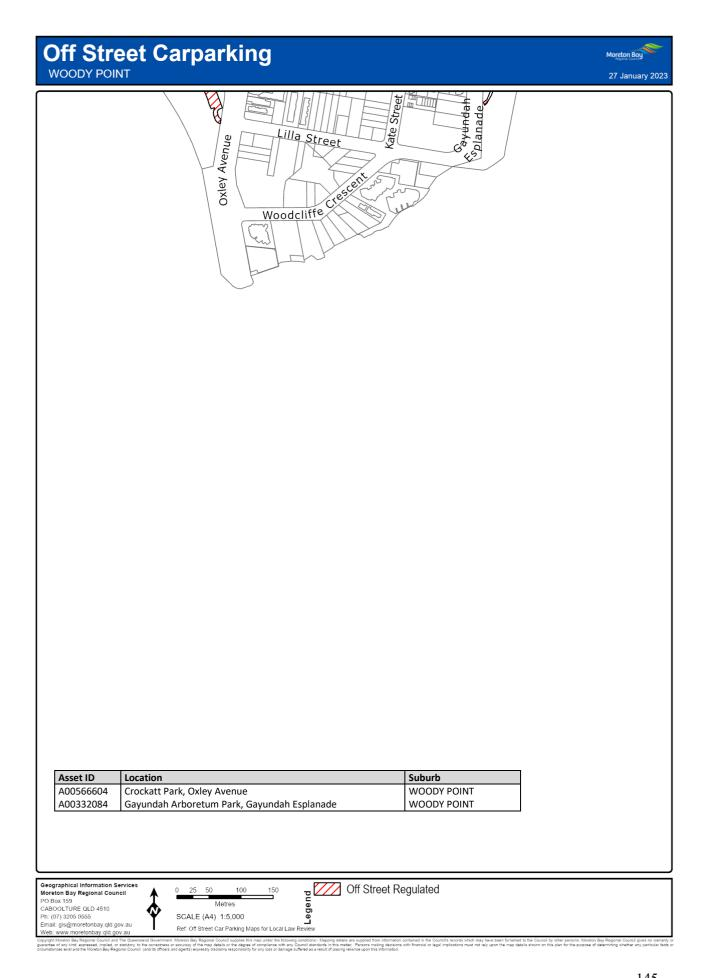


right Moren Bay Regiond Council and The Duenstand Advancement. Moreton Bay Regiond Council apposites this map under the following conditions: Mapping delait are supplied from information notatined in the Council's records which may have been functioned to the Council synchrony. Moreton Bay Regional Council apposites the map under the following conditions: Mapping delait are supplied from information notatined in the Council's records which may have been functioned to the Council synchrony. Moreton Bay Regional Council apposites the supplied to any notating decision with market on the following decision with francial or legal implications must not rely upon the map dealts shown on this plan for the purpose of determining whether any particular matatine exist in the Moreton Bay Regional Council (and B free and appel) expects) decisions with any council actuated on the formation.



right Marchen Bay Regional Council and The Ourentment. Movefore Bay Regional Council applies this map under the following conditions: Hyping databat are supplied from information contained in the Council's records which may have been turbuled to the Council's records. Working and the map databat or the following conditions: Hyping databat are supplied from information contained in the Council's records which may have been turbuled to the Council's records. Working and the map databat or the following conditions: Hyping databat are supplied from information contained on the Council's records which may have been turbuled to the Council's records. Working and the map databat or the following conditions: Hyping databat are supplied from information contained on the Council's records which may have been turbuled to the Council's records. The map databat or the following conditions: Hyping databat are supplied from information contained on the Council's records which may have been turbuled to the Council's records. The map databat or the degree of compliance with any Council greece material or legal implications must not rely upon the map databat some on this plan for the purpose of determining whether any patibular materials.





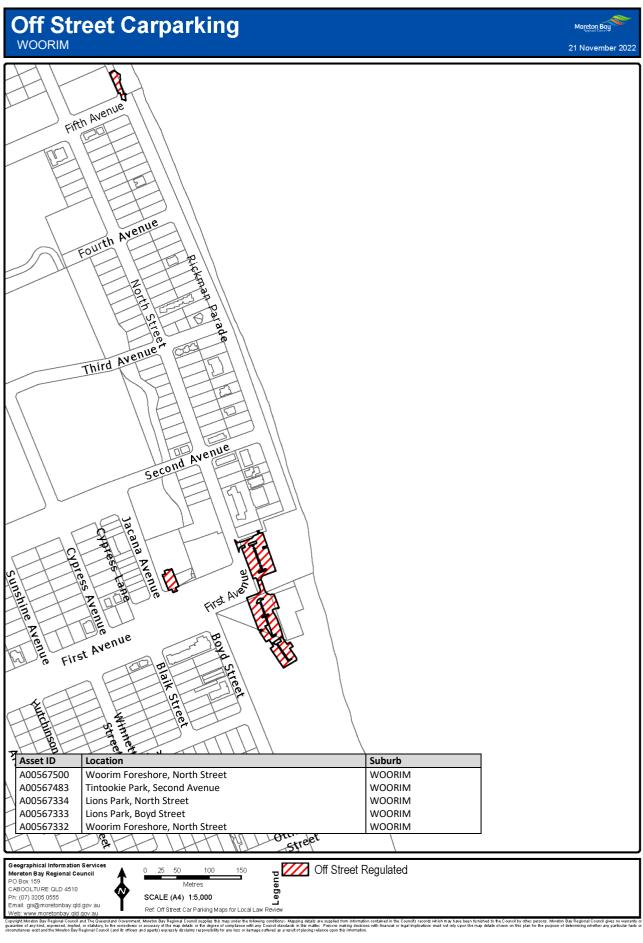


Off Street Carparking

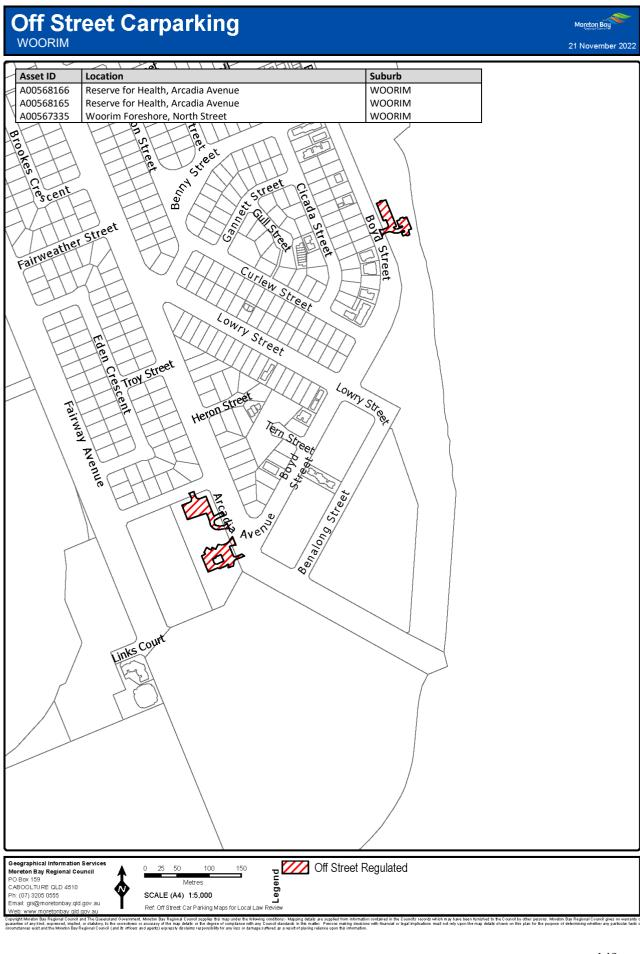


pright Marelon Bay Regional Council and The Queestained Oversiment. Moreton Bay Regional Council appolet this map under the following conditions: Mapping details are supplied from information contained in the Council's records which may have been turnished to the Council by other persons. Moreton Bay Regional Council gives no warra anter of any find, expressed, might, or statury, to the councest is or accurate of the may details of the danger of compliance with any Council attacked in the matter. Persone making decisions with financial or legal implications much the legal implications much and decisions with may have been turnished to the Council by other persons. Moreton Bay Regional Council gives no warra matter data and the more based by a council cancel data and person being the data and person and the persons. Moreton any particular to a matter data and and the matter based by a support of the map details of the Council and the three and addet of the Council by the matter data and person and the data and person and the data and person and the support of detamining whether any particular to a support of the matter data and person and the data and the

Moreton Bay



right Mondon Bay Regional Council and The Oxeestand Oronerment. Moreton Bay Regional Council syspher the raps under the following conditions: Maying delait are supplied from information contained in the Council's resource Mondon Bay Regional Council system are an and the council second and the council second are and the council second and the council second are and the



right Morden Bay Regional Council and The Ouxeestand Overerment. Movelon Bay Regional Council apposes the map under the following conditions: Manging detable as expected from information notating in the Council's records which may have been furnished to the Council average the second suppose the map under a novel and and the council second second which may have been furnished to the Council average the second second and the second second and the second se Second seco

Schedule 4 Infringement notice penalty amounts for certain minor parking offences

Section 8

Minor Traffic Offence	Penalty unit
Parking a vehicle in a designated parking space unless a parking meter or park at area installed for the space indicates that the parking fee has been paid 106(1)(a)(i) Transport Operations (Road Use Management) Act 1995	0.55
Parking a vehicle in a designated parking space unless a person has done what is required by an authorised system that applies in relation to the space 106(1)(a)(ii) Transport Operations (Road Use Management) Act 1995	0.55
Parking a vehicle in a designated space for a time longer than the maximum time indicated on the official traffic sign installed for the space 106(1)(b) Transport Operations (Road Use Management) Act 1995	1
Parking a vehicle in a designated parking space if another vehicle is parked in the space 106(1)(c) Transport Operations (Road Use Management) Act 1995	1
Parking a vehicle in a designated parking space so that the vehicle is not wholly within the space 106(1)(d) Transport Operations (Road Use Management) Act 1995	1
Parking for longer than the period indicated on a permissive parking sign 205 <i>Transport Operations (Road Use Management – Road Rules) Regulation 2009</i>	1
Stopping on a length of road or in an area to which a no stopping sign applies (section 167 Transport Operations (Road Use Management – Road Rules) Regulation 2009	1
Stopping at the side of a road marked with a continuous yellow edge line 169 <i>Transport Operations (Road Use Management – Road Rules) Regulation 2009</i>	1
Stopping on road longer for than permitted – heavy and long vehicles 200 <i>Transport Operations (Road Use Management – Road Rules) Regulation 2009</i>	1
Stopping an unauthorised vehicle in a loading zone 179(1) <i>Transport Operations (Road Use Management – Road Rules) Regulation 2009</i>	1
Authorised driver stopping in a loading zone for longer than 30 minutes 179(2)(a) <i>Transport Operations (Road Use Management – Road Rules) Regulation 2009</i>	1
Authorised driver stopping in a loading zone for longer than permitted by a sign 179(2)(b) <i>Transport Operations (Road Use Management – Road Rules) Regulation 2009</i>	1
Stopping an unauthorised vehicle in a bus zone 183(1) <i>Transport Operations (Road Use Management – Road Rules) Regulation 2009</i>	1
Stopping an unauthorised vehicle in a taxi zone 182(1) <i>Transport Operations (Road Use Management – Road Rules) Regulation 2009</i>	1
Stopping an unauthorised vehicle at or near a bus stop 195 <i>Transport Operations (Road Use Management – Road Rules) Regulation 2009</i>	1
Stopping on a bicycle path, footpath, shared path or dividing strip or a nature strip adjacent to a length of road in a built-up area unless permitted by an official traffic sign 197 <i>Transport Operations (Road Use Management – Road Rules) Regulation 2009</i>	1
Stopping on or near a pedestrian crossing 173 <i>Transport Operations (Road Use Management – Road Rules) Regulation 2009</i>	1
Stopping (without displaying a current parking permit for people with disabilities) in a parking area for people with disabilities 203(1) <i>Transport Operations (Road Use Management – Road Rules) Regulation 2009</i>	4.0
Stopping on a road in a position that obstructs access to and from a footpath, driveway etc. 198 <i>Transport Operations (Road Use Management – Road Rules)</i> <i>Regulation 2009</i>	1
Contravene no parking sign Section 168 <i>Transport Operations (Road Use Management – Road Rules) Regulation 2009</i>	1

Parking Subordinate Local Law 2023

Other parking offences provided for in Part 12 (Restrictions on stopping and parking)	
Transport Operations (Road Use Management – Road Rules) Regulation 2009hicle	