

# SUPPORTING INFORMATION

for respective items considered at

**Coordination Committee Meeting** 

2 July 2019

## **Moreton Bay Regional Council**

COORDINATION COMMITTEE MEETING 2 July 2019

PAGE 2 Supporting Information

## **SUPPORTING INFORMATION**

Ref: A18750151

The following list of supporting information is provided for:

**ITEM 1.1** 

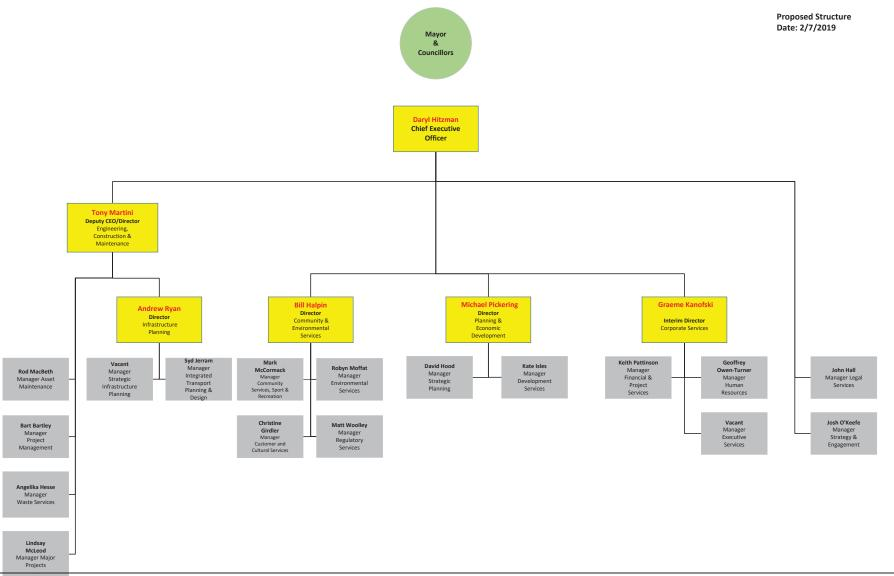
**REVIEW OF CORPORATE STRUCTURE - REGIONAL** 

#1 Organisational Structure

PAGE 3 Supporting Information

ITEM 1.1 - REVIEW OF CORPORATE STRUCTURE - REGIONAL - A18745873 (Cont.)

## #1 Organisational Structure



## **Moreton Bay Regional Council**

COORDINATION COMMITTEE MEETING 2 July 2019

PAGE 4 Supporting Information

# SUPPORTING INFORMATION Ref: A18743774 & A18534976

The following list of supporting information is provided for:

#### **ITEM 2.1**

DA/34570/2017/V23C - MATERIAL CHANGE OF USE - DEVELOPMENT PERMIT FOR AN OFFICE (LOT 1), FOOD AND DRINK OUTLET (LOT 2), FOOD AND DRINK OUTLET (LOT 3), SERVICE STATION (LOT 4), HEALTH CARE SERVICES, OFFICE, FOOD AND DRINK OUTLET (LOT 5), SHOP, FOOD AND DRINK

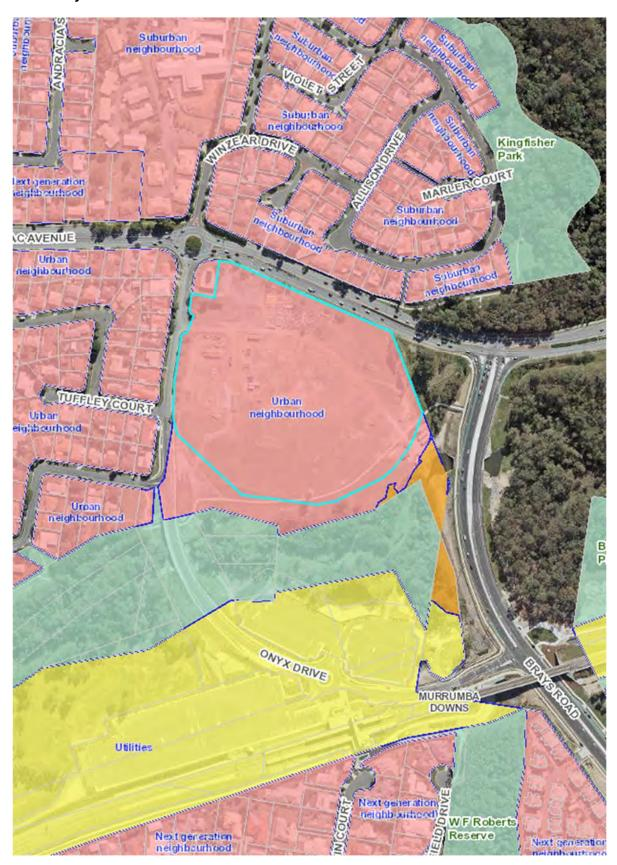
#1 Locality Plan

#2 Aerial Map

#3 Proposed Development Plans

ITEM 2.1 - REQUEST FOR NEGOTIATED DECISION - MATERIAL CHANGE OF USE - DEVELOPMENT PERMIT FOR AN OFFICE (LOT 1), FOOD AND DRINK OUTLET (LOT 2), FOOD AND DRINK OUTLET (LOT 3), SERVICE STATION (LOT 4), HEALTH CARE SERVICES, OFFICE, FOOD AND DRINK OUTLET (LOT 5), SHOP, F (Cont.)

#### #1 Locality Plan



ITEM 2.1 - REQUEST FOR NEGOTIATED DECISION - MATERIAL CHANGE OF USE - DEVELOPMENT PERMIT FOR AN OFFICE (LOT 1), FOOD AND DRINK OUTLET (LOT 2), FOOD AND DRINK OUTLET (LOT 3), SERVICE STATION (LOT 4), HEALTH CARE SERVICES, OFFICE, FOOD AND DRINK OUTLET (LOT 5), SHOP, F (Cont.)

## #2 Aerial Map



COORDINATION COMMITTEE MEETING 2 July 2019

PAGE 7 Supporting Information

ITEM 2.1 - DA/34570/2017/V23C - MATERIAL CHANGE OF USE - DEVELOPMENT PERMIT FOR AN OFFICE (LOT 1), FOOD AND DRINK OUTLET (LOT 3), SERVICE STATION (LOT 4), HEALTH CARE SERVICES, OFFICE, FOOD AND DRINK OUTLET (LOT 5), SHOP, FOOD AND DRINK - A18266110 (Cont.)

#3 Proposed Development Plans

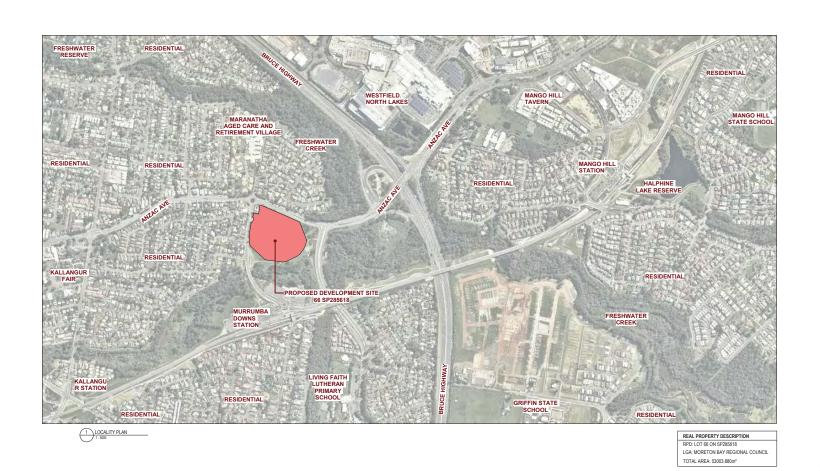
#### **DEVELOPMENT APPLICATION RFI**

1613 ANZAC AVENUE, KALLANGUR, QLD 4503

## KALLANGUR DEVELOPMENT

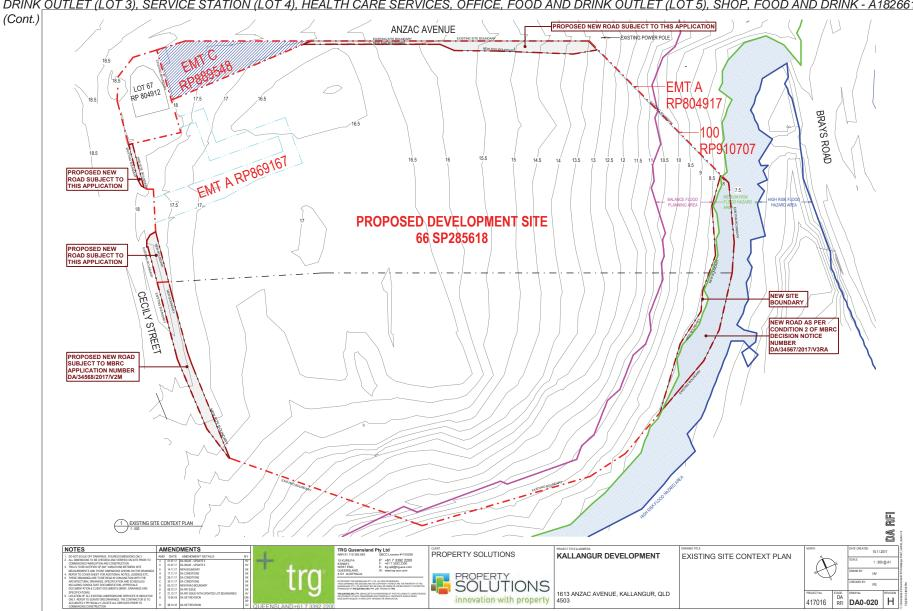
FOOD & DRINK OUTLET, HEALTH CARE SERVICES, OFFICE, SERVICE STATION AND SHOP

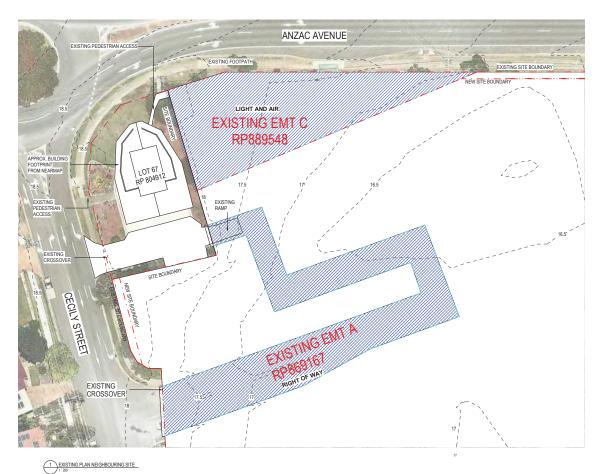




NOTES

1. DIVET SOLIC OFF COMPANDED TO SOLIC











CONTEXT IMAGES

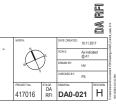


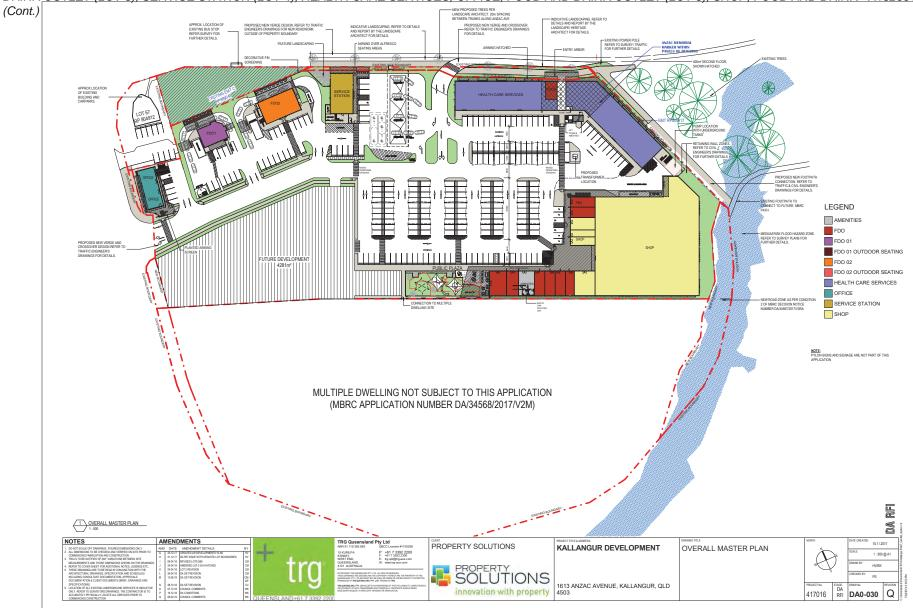




KALLANGUR DEVELOPMENT

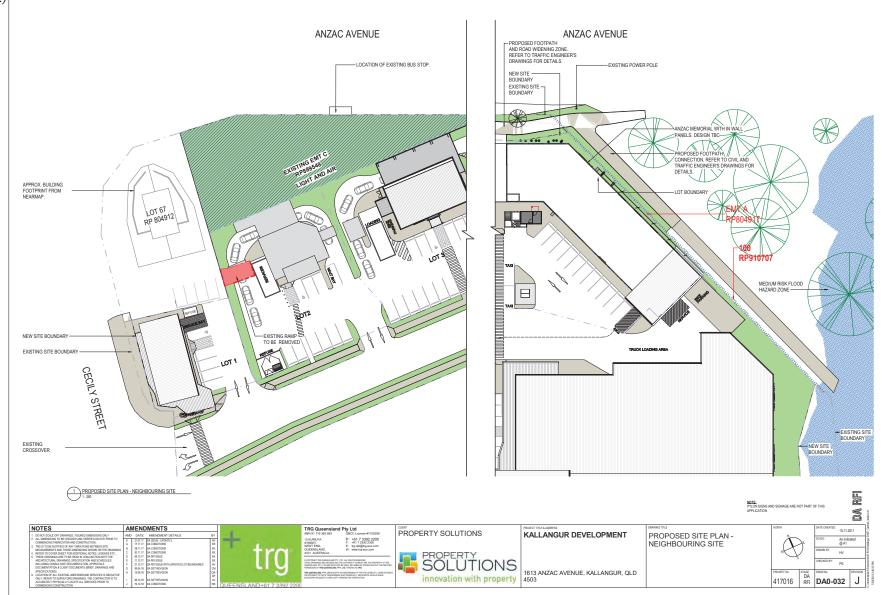
EXISTING SITE CONTEXT PLAN NEIGHBOURING SITE

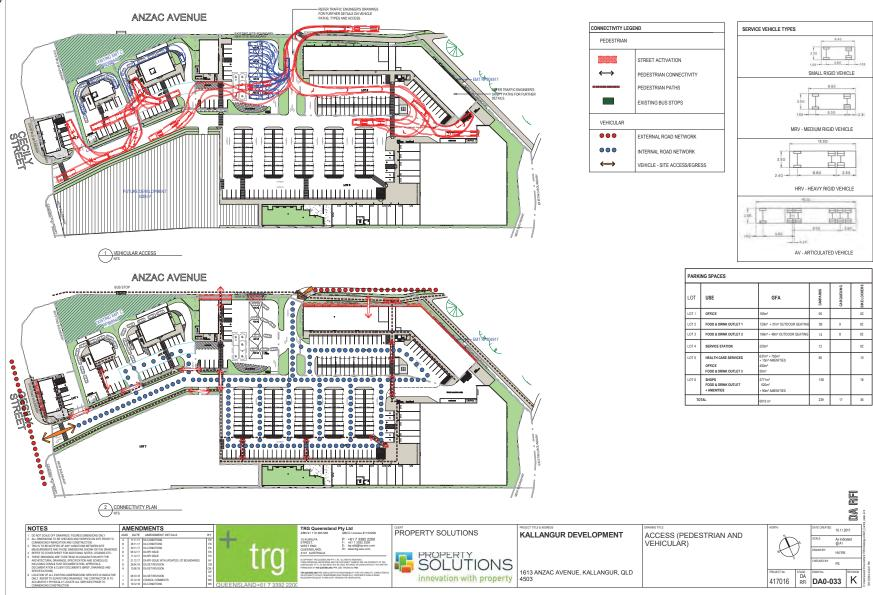


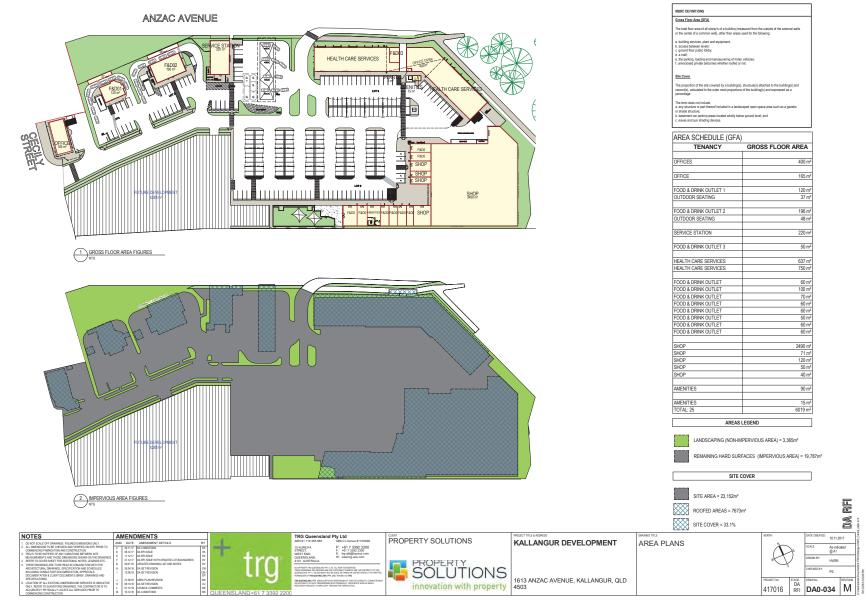


PAGE 11









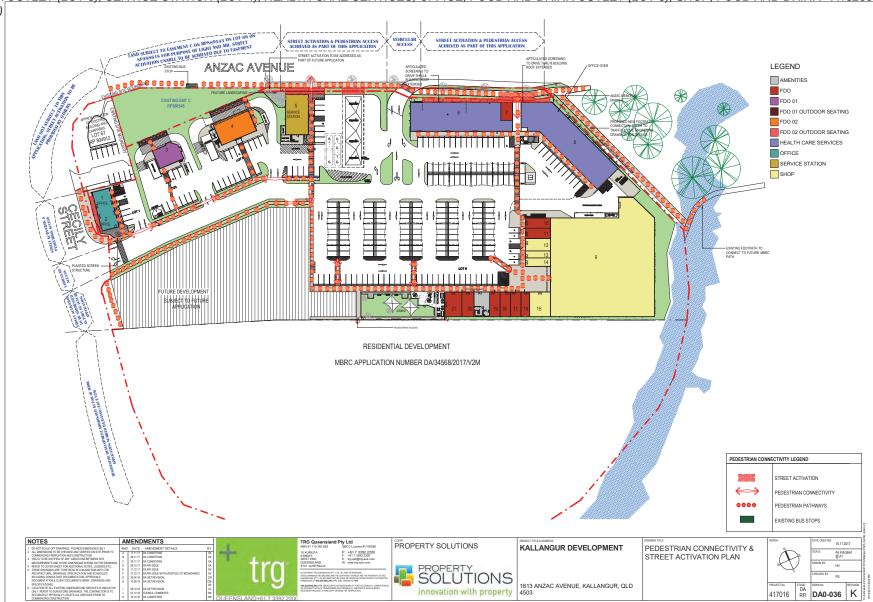


innovation with property 1613 ANZAC AVENUE, KALLANGUR, QLD 4503

1:500 @ A1

417016 RFI **DA0-035** 

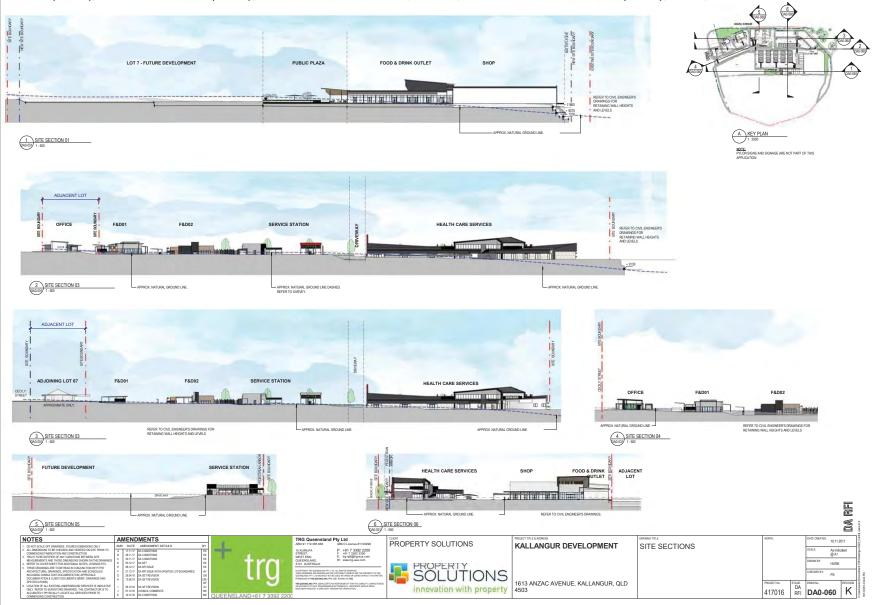
LOT AREA PLAN



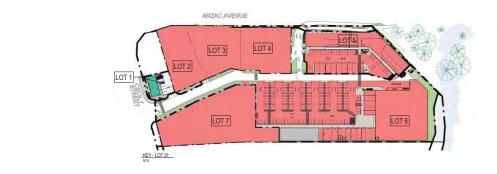








# LOT 1 - OFFICE









# LOT 2 - FOOD & DRINK OUTLET







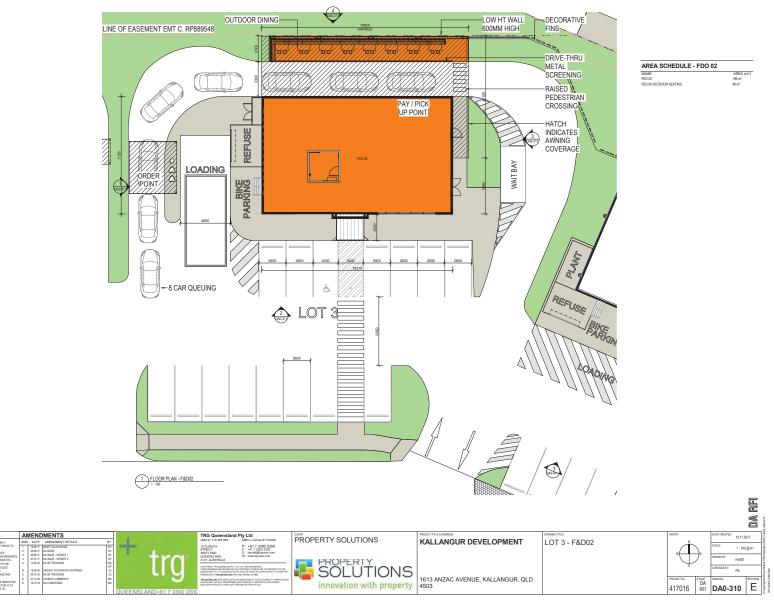


# LOT 3 - FOOD & DRINK OUTLET 2



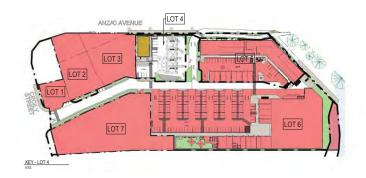








# **LOT 4 - SERVICE STATION**





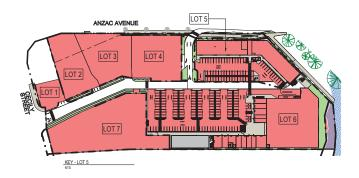
NOTES

1. DOUGLES AND SHEET FOR AND FOR SHEET FOR AND FOR SHEET FO



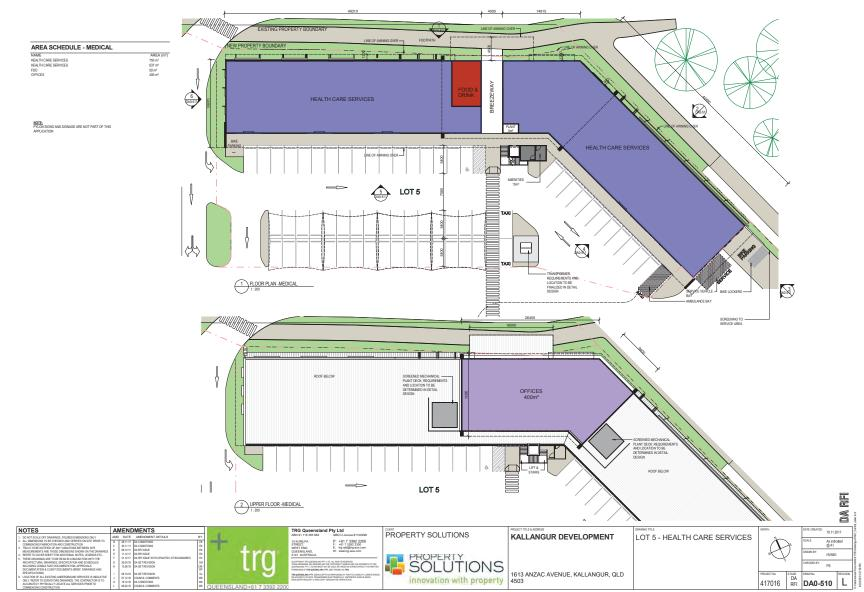


## LOT 5 - HEALTH CARE SERVICES





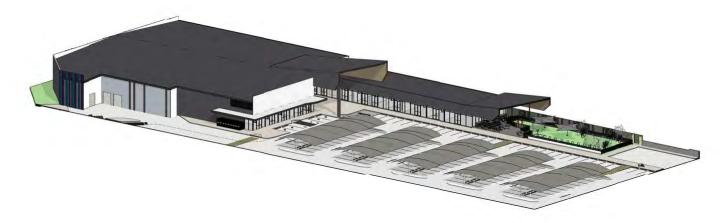






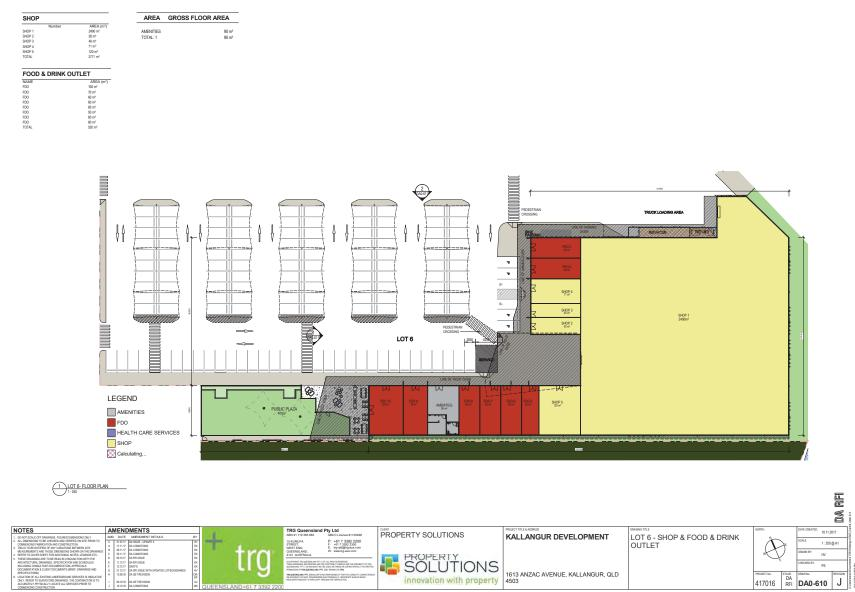
# LOT 6 - SHOPS AND F&DO





NOTES


| Control Contr



ITEM 2.1 - DA/34570/2017/V23C - MATERIAL CHANGE OF USE - DEVELOPMENT PERMIT FOR AN OFFICE (LOT 1), FOOD AND DRINK OUTLET (LOT 2), FOOD AND DRINK OUTLET (LOT 3), SERVICE STATION (LOT 4), HEALTH CARE SERVICES, OFFICE, FOOD AND DRINK OUTLET (LOT 5), SHOP, FOOD AND DRINK - A18266110 (Cont.)

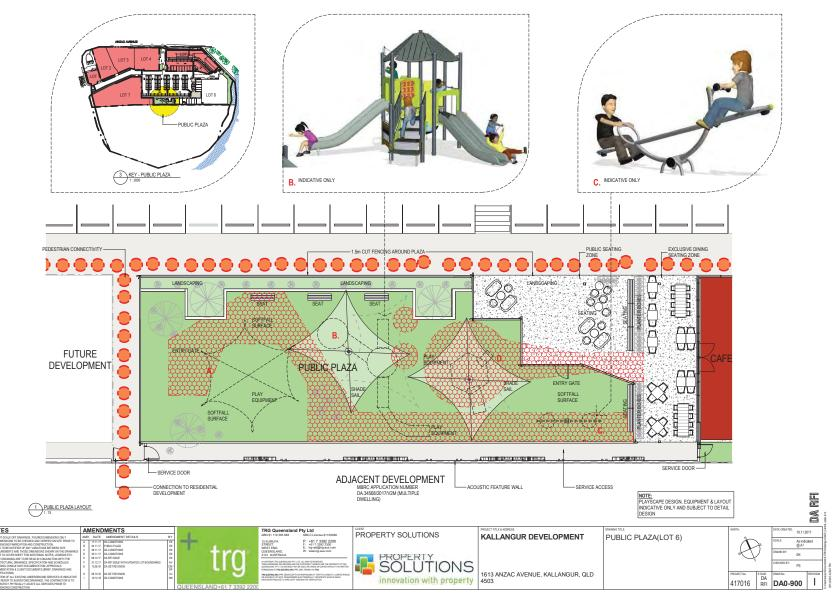








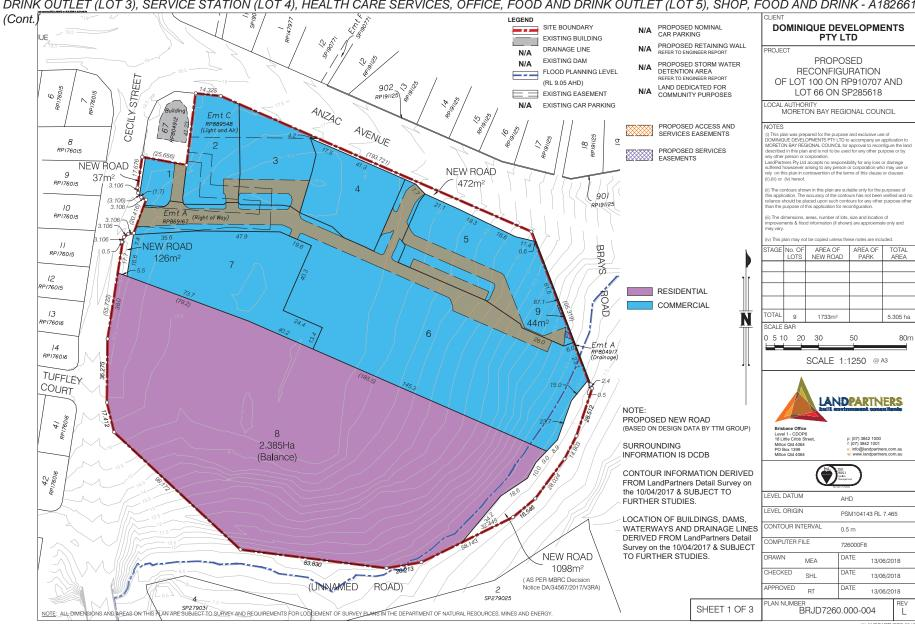
ITEM 2.1 - DA/34570/2017/V23C - MATERIAL CHANGE OF USE - DEVELOPMENT PERMIT FOR AN OFFICE (LOT 1), FOOD AND DRINK OUTLET (LOT 2), FOOD AND DRINK OUTLET (LOT 3), SERVICE STATION (LOT 4), HEALTH CARE SERVICES, OFFICE, FOOD AND DRINK OUTLET (LOT 5), SHOP, FOOD AND DRINK - A18266110 (Cont.)



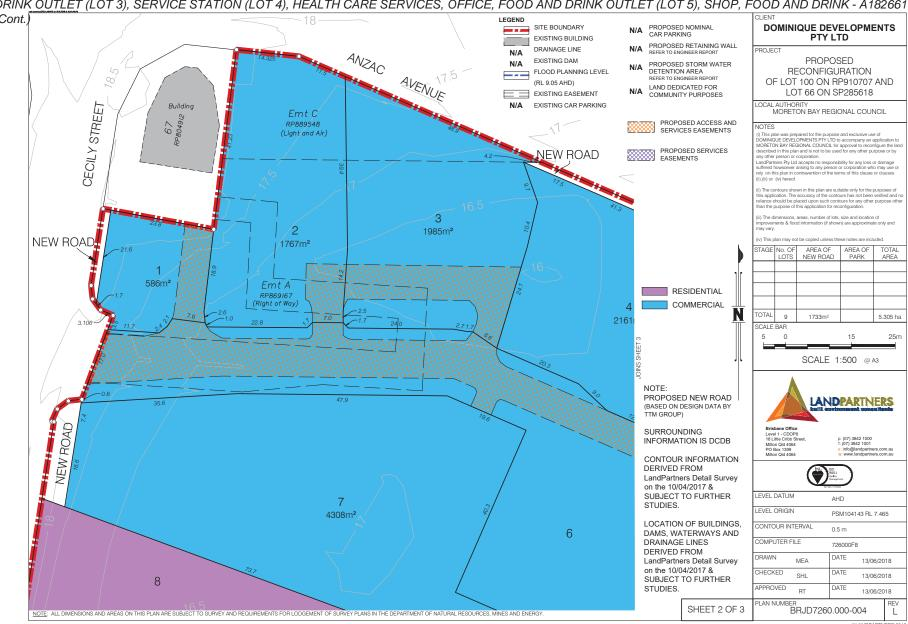
ITEM 2.1 - DA/34570/2017/V23C - MATERIAL CHANGE OF USE - DEVELOPMENT PERMIT FOR AN OFFICE (LOT 1), FOOD AND DRINK OUTLET (LOT 2), FOOD AND DRINK OUTLET (LOT 3), SERVICE STATION (LOT 4), HEALTH CARE SERVICES, OFFICE, FOOD AND DRINK OUTLET (LOT 5), SHOP, FOOD AND DRINK - A18266110 (Cont.)



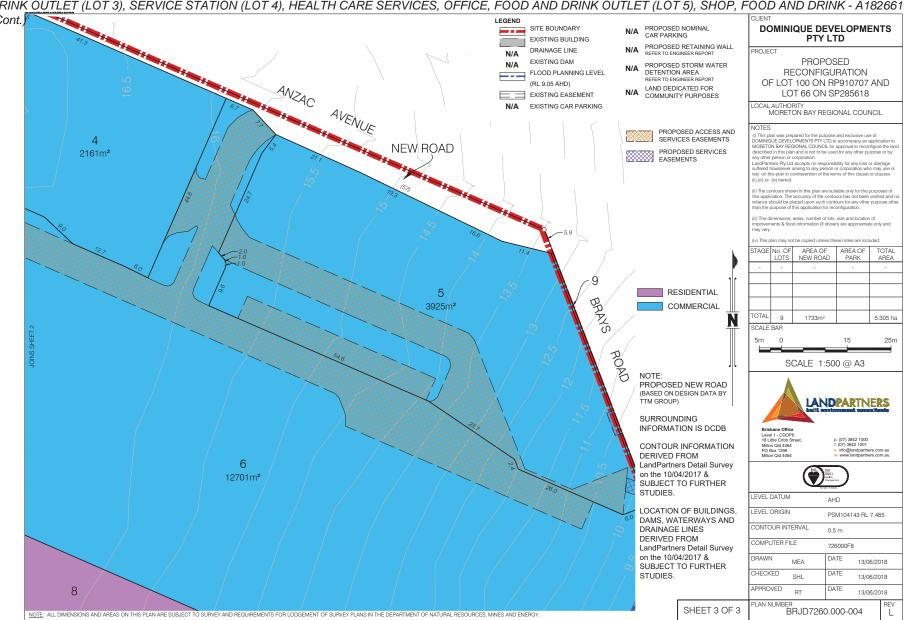
ITEM 2.1 - DA/34570/2017/V23C - MATERIAL CHANGE OF USE - DEVELOPMENT PERMIT FOR AN OFFICE (LOT 1), FOOD AND DRINK OUTLET (LOT 2), FOOD AND DRINK OUTLET (LOT 3), SERVICE STATION (LOT 4), HEALTH CARE SERVICES, OFFICE, FOOD AND DRINK OUTLET (LOT 5), SHOP, FOOD AND DRINK - A18266110



ITEM 2.1 - DA/34570/2017/V23C - MATERIAL CHANGE OF USE - DEVELOPMENT PERMIT FOR AN OFFICE (LOT 1), FOOD AND DRINK OUTLET (LOT 2), FOOD AND DRINK OUTLET (LOT 3), SERVICE STATION (LOT 4), HEALTH CARE SERVICES, OFFICE, FOOD AND DRINK OUTLET (LOT 5), SHOP, FOOD AND DRINK - A18266110



ITEM 2.1 - DA/34570/2017/V23C - MATERIAL CHANGE OF USE - DEVELOPMENT PERMIT FOR AN OFFICE (LOT 1), FOOD AND DRINK OUTLET (LOT 2), FOOD AND DRINK OUTLET (LOT 3), SERVICE STATION (LOT 4), HEALTH CARE SERVICES, OFFICE, FOOD AND DRINK OUTLET (LOT 5), SHOP, FOOD AND DRINK - A18266110



COORDINATION COMMITTEE MEETING 2 July 2019

PAGE 43 Supporting Information

#### **SUPPORTING INFORMATION**

Ref: A18560056, A18560320, A18740101

The following list of supporting information is provided for:

#### **ITEM 4.2**

TENDER - 2019-2020 REGIONAL WATERBODY MAINTENANCE PROGRAM - REGIONAL

Confidential #1 Tender Evaluation - Separable Portion # 1

Confidential #2 Tender Evaluation - Separable Portion #2

#3 MBRC008707 Storm Water Assets - Regional Waterbody Maintenance Program

COORDINATION COMMITTEE MEETING 2 July 2019

PAGE 44 Supporting Information

ITEM 4.2 - TENDER - 2019-2020 REGIONAL WATERBODY MAINTENANCE PROGRAM - REGIONAL - A18709063 (Cont.)

#3 MBRC008707 Storn	n Water Ass	sets - Regional Waterbody Maintena	nce Program
MBRC008707 ST	ORM WATE	R ASSETS- REGIONAL WATERBODY M	AINTENANCE PROGRAM
Separable Portions	Division	System Name	Suburb
Separable Portion 1 - Re 7, 8, 9, 10 & 11.	egional Wat	erbody Maintenance Program- Storr	m Water Assets in Divisions 5,
Separable Portion 1	5	Nathan Road Wetlands	Rothwell
Separable Portion 1	7	Black Duck Lake System	Murrumba Downs
Separable Portion 1	7	Barwon Street Reserve	Murrumba Downs
Separable Portion 1	7	Riverwood Windmill	Murrumba Downs
Separable Portion 1	7	Sweeney Reserve	Petrie
Separable Portion 1	7	Mungarra Lakes	Petrie
Separable Portion 1	8	Warner Lakes	Warner
Separable Portion 1	9	Pine Rivers Park Lakes	Strathpine
Separable Portion 1	10	Willow Glen Court Lake	Bunya
Separable Portion 1	11	Dayboro Lions Park	Dayboro
Separable Portion 1	11	Louisa Williams Park	Dayboro
Separable Portion 1	11	Norfolk Lake	Narangba
Separable Portion 2 - Re 2, 3, 4 & 12.	egional Wat	erbody Maintenance Program- Stori	m Water Assets in Divisions 1,
Separable Portion 2	1	Pebble Beach Sportsgrounds	Sandstone Point
Separable Portion 2	1	Bibimulya Wetland	Bellara
Separable Portion 2	1	Pebble Beach Common	Sandstone Point
Separable Portion 2	2	Krause Park Wetland	Burpengary East
Separable Portion 2	2	Beachmere Lake	Beachmere
Separable Portion 2	3	Glenmay Wetland	Morayfield
Separable Portion 2	3	Central Lakes	Caboolture
Separable Portion 2	4	Endeavour Boulevard Park	North Lakes
Separable Portion 2	4	Whitfield Crescent Wetland	North Lakes
Separable Portion 2	4	North Lakes - Melaleuca Lakes	North Lakes
Separable Portion 2	4	North Lakes - Lake Eden	North Lakes
Separable Portion 2	12	Morris Heights Park - Wetland	Elimbah
Separable Portion 2	12	Parragilga Lake	D'Aguilar
Separable Portion 2	12	Sauvignon Drive Park - Wetland	Morayfield

12

Thyme Court Lake

Separable Portion 2

**Upper Caboolture** 

PAGE 45 Supporting Information

#### **SUPPORTING INFORMATION**

Ref: A18570756, A18570830, A18605171, A18571161 & A18571488

The following list of supporting information is provided for:

#### **ITEM 4.7**

TENDER - 2019/2020 NATURAL AREAS WEED MAINTENANCE PROGRAM - REGIONAL

Confidential #1 Tender Evaluation - Separable Portion # 1

Confidential #2 Tender Evaluation - Separable Portion # 2

Confidential #3 Tender Evaluation - Separable Portion # 3

Confidential #4 Tender Evaluation - Separable Portion # 4

Confidential #5 Tender Evaluation - Separable Portion # 5

#6 List of Natural Area Park Complexes for Natural Area Weed Maintenance Program

COORDINATION COMMITTEE MEETING 2 July 2019

PAGE 46 Supporting Information

#6 List of Natural Ar	ea Park C	Complexes for Natural Area Weed Mair	ntenance Program	
P143074 - NATURAL AR	EA PARK	COMPLEXES - REGIONAL NATURAL AREA	AS WEED MAINTENA	NCE PROGI
Separable Portions	DIVISIO	Site Location	Suburb	Area M2
		Natural Areas Weed Maintenance Prog	ıram - Natural Area	Park
Complexes in Division		1		
Separable Portion 1	2	Buchanans Park 3	BURPENGARY	9649
Separable Portion 1	4	Henry Road Park South East fronting Dohles Rocks Rd	GRIFFIN	11584
Separable Portion 1	4	Aspire Parade Reserve 2	GRIFFIN	19458
Separable Portion 1	4	Balstrup Park	KALLANGUR	8069
Separable Portion 1	7	Yebri Street Park 1	KALLANGUR	8183
Separable Portion 1	7	David Dwyer Reserve	KALLANGUR	15001
Separable Portion 1	7	Martin Purcell Reserve - Zone 1	KALLANGUR	12859
Separable Portion 1	7	Martin Purcell Reserve - Zone 2	KALLANGUR	3838
Separable Portion 1	7	Martin Purcell Reserve - Zone 3	KALLANGUR	2305
Separable Portion 1	7	Mungarra Reserve- Zone A	PETRIE	3483
Separable Portion 1	7	Mungarra Reserve- Zone B	PETRIE	3543
Separable Portion 1	7	Mungarra Reserve- Zone C	PETRIE	1624
Separable Portion 1	7	Mungarra Reserve- Zone D	PETRIE	1100
Separable Portion 1	7	Mungarra Reserve- Zone E	PETRIE	5064
Separable Portion 1	7	Mungarra Reserve- Zone F	PETRIE	17310
Separable Portion 1	7	Mungarra Reserve- Zone G	PETRIE	9793
Separable Portion 1	7	Mungarra Reserve- Zone H	PETRIE	3724
Separable Portion 1	8	Youngs Crossing Road Reserve 1	JOYNER	843
Separable Portion 1	8	Brisbane Road Park 4	WARNER	4741
Separable Portion 1	8	Yellow Button Close Reserve 9	WARNER	22626
Separable Portion 1	8	4 Mile Creek	WARNER	31659
Separable Portion 1	8	Brisbane Road Park 9	WARNER	17810
Separable Portion 1	9	Harrison Street Reserve 2	CASHMERE	35095
Separable Portion 1	9	Jan Sked Reserve 2	CASHMERE	34272
Separable Portion 1	9	Louise Court Park - Bushland 1	CASHMERE	6348
Separable Portion 1	11	Douglas Franklin Reserve	CLOSEBURN	4313
Separable Portion 1	11	Norfolk Downs Estate Park	NARANGBA	31383
Separable Portion 1	11	Grace Crescent Park 2	NARANGBA	15276
Separable Portion 1	11	Brockhurst Reserve 2	OCEAN VIEW	19491
Separable Portion 1	11	Whiteside Road Reserve 3	WHITESIDE	8558
Separable Portion 1	12	Currimundi Court Reserve 2	BURPENGARY	7846
Separable Portion 1	12	CREEC Centre	BURPENGARY	24500
Separable Portion 1	12	Crowe Road Park 2	MORAYFIELD	1816
Separable Portion 1	12	Adelong Court Park - Bushland 2	MORAYFIELD	3783
Separable Portion 1	12	Tinney Road Reserve Central 2	UPPER CABOOLTURE	9481
Separable Portion 2 - Complexes in Division		Natural Areas Weed Maintenance Prog 111.	ıram - Natural Area	Park
Separable Portion 2	9	Dawn Road Reserve West (Zone 2)	ALBANY CREEK	12755
Separable Portion 2	9	Dawn Road Reserve 1 (Zone 3)	ALBANY CREEK	17039
Separable Portion 2	9	Dawn Road Reserve (Zone 1)	ALBANY CREEK	16630
Separable Portion 2	9	Kim Grayson Park 7	ALBANY CREEK	4131
Separable Portion 2	9	Edward D Allison Park 4	DRAPER	6042
Separable Portion 2	10	Leslie Patrick Park 3	ARANA HILLS	10911

COORDINATION COMMITTEE MEETING 2 July 2019

PAGE 47 Supporting Information

Computation 2	10	Divid Comp Diago Doub 2	DLINIVA	15745
Separable Portion 2	10	Bird Song Place Park 2	BUNYA	15745
Separable Portion 2	10	Ted Corbould Reserve 1	BUNYA	8207
Separable Portion 2	10	Powerful Owl Court Park 3	BUNYA	12137
Separable Portion 2	10	Tyler Reserve 4	BUNYA	13368
Separable Portion 2	10	Charles Street Reserve - Bushland	EVERTON HILLS	11605
Separable Portion 2	10	George Georges Park 1	EVERTON HILLS	5275
Separable Portion 2	10	Bert Hall Park 2	FERNY HILLS	5676
Separable Portion 2	10	Brook Park	FERNY HILLS	12361
Separable Portion 2	10	Drovers Close Reserve	FERNY HILLS	15513
Separable Portion 2	10	Fernwood Reserve - Creek 2	FERNY HILLS	4276
Separable Portion 2	11	Harold Brown Park 3	CAMP MOUNTAIN	9659
Separable Portion 2	11	Alan Smith Park 2	HIGHVALE	3567
Separable Portion 2	11	Russell Family Park	HIGHVALE	24055
Separable Portion 2	11	Dawson Creek Reserve 2	HIGHVALE	21995
Separable Portion 2	11	Mount Glorious Road Reserve 4	HIGHVALE	10975
Separable Portion 2	11	Ryder Road Reserve 3	HIGHVALE	17591
Separable Portion 2	11	Reiners Road Park 1	HIGHVALE	13505
Separable Portion 2	11	Sky Drive Park 2	HIGHVALE	8858
Separable Portion 2	11	Undambi Rotary Reserve 3	SAMFORD VALLE	15916
Separable Portion 2	11	Brian Burke Reserve 7	SAMFORD VALLE	4604
·			WIGHTS	12620
Separable Portion 2	11	Westbourne Park	MOUNTAIN	
Separable Portion 2	11	Samford Parklands 14	YUGAR	6703
		Natural Areas Weed Maintenance Prog	gram - Natural Area F	Park
Complexes in Divisio	ns 2, 4, 5	& 6.		
Separable Portion 3	2	Main Terrace Park 3	DECEPTION BAY	14556
Separable Portion 3	2	Roseberry Place Park 3	DECEPTION BAY	16892
Separable Portion 3	2	Progress Park Sports Ground 4	DECEPTION BAY	4183
Separable Portion 3	4	Mercury Parade Reserve 1	MANGO HILL	6565
Separable Portion 3	4	Maryvale Road Reserve 3	MANGO HILL	30533
Separable Portion 3	4	Park Vista Drive Park (North 2)	MANGO HILL	17800
Separable Portion 3	4	Park Vista Drive Park 4	MANGO HILL	12643
Separable Portion 3	4	Anzac Avenue Park (North) 2	MANGO HILL	7560
Separable Portion 3	4	Carnarvon Close- Drainage Channel	MANGO HILL	1556
Separable Portion 3	4	Mallard Street Park 2	MANGO HILL	8443
Separable Portion 3	4	Jean Hooper Park 3	MANGO HILL	11997
Separable Portion 3	4	Capestone Boulevard Park 3	MANGO HILL	2649
Separable Portion 3	4	Capestone Boulevard Park 5	MANGO HILL	1243
·		North Lakes Environmental Reserve-		
Separable Portion 3	4	Zone W4	DECEPTION BAY	8026
		North Lakes Environmental Reserve-		9187
Separable Portion 3	4	Zone W5	DECEPTION BAY	
		North Lakes Environmental Reserve-		
Separable Portion 3	4	Zone W6a	DECEPTION BAY	4491
	+	North Lakes Environmental Reserve-		
Separable Portion 3		Zone Wb	DECEPTION BAY	8537
	4	Sandpiper Avenue Park - Bushland	NORTH LAKES	22700
	. //	ISADODINEL AVEUTE BALK - RIIZUIANO	INUKIHIAKES	23786
•				
Separable Portion 3 Separable Portion 3 Separable Portion 3	4 4	North Lakes Koala Corridor  Tarong Avenue Reserve	NORTH LAKES  NORTH LAKES	26196 7045

COORDINATION COMMITTEE MEETING 2 July 2019

PAGE 48 Supporting Information

	0,2020.11			7.7000=270 (00
Separable Portion 3	4	North Lakes Environmental Reserve - Zone E4	NORTH LAKES	42756
Separable Portion 3	4	North Lakes Koala Corridor 2	NORTH LAKES	26885
Separable Portion 3	4	Kowari Crescent Park 2	NORTH LAKES	9828
Separable Portion 3	4	Aurora Boulevard Park - Bushland 2	NORTH LAKES	6973
Separable Portion 3	4	Hoya Close Reserve - Bushland 2	NORTH LAKES	8671
Separable Portion 3	4	Discovery Drive Reserve - Bushland 2	NORTH LAKES	2856
Separable Portion 3	5	Jim Mcgahey Park 3	ROTHWELL	12754
Separable Portion 3	5	Boama Park 5	ROTHWELL	7115
Separable Portion 3	5	Bodina Park 5	ROTHWELL	/115
Separable Portion 3	5	Chelsea Street Environmental Reserve 3	ROTHWELL	23579
Separable Portion 3	6	MJ Brown Park 2	MARGATE	2771
Separable Portion 3	6	Seacrest Park 2	MARGATE	5645
Separable Portion 4 - Complexes in Division		Natural Areas Weed Maintenance Progra & 12.	am - Natural Area	Park
Separable Portion 4	1	Mcnaught Road - Environmental Reserve	CABOOLTURE	7312
Separable Portion 4	2	Paradise Road North Park	BURPENGARY	1786
Separable Portion 4	2	Burpengary Environmental Reserve 2	BURPENGARY	25397
Separable Portion 4	2	Twists Road Park 2	BURPENGARY EAST	2075
Separable Portion 4	2	Koda Street Park 3	BURPENGARY EAST	13586
Separable Portion 4	2	Fodora Place Park 2	BURPENGARY EAST	6850
Separable Portion 4	2	Coolendal Court Park 2	BURPENGARY EAST	6496
Separable Portion 4	2	North Harbour Wetlands	BURPENGARY EAST	9435
Separable Portion 4	3	Colburn Way Reserve 3	BELLMERE	7670
Separable Portion 4	3	Bert Webster Park 2	CABOOLTURE	10140
Separable Portion 4	3	Scribbly Gum Circuit Park 3	CABOOLTURE	5494
Separable Portion 4	3	Jensen Road Reserve (East 1)	CABOOLTURE	15566
Separable Portion 4	3	Wormwell Court Park 3	CABOOLTURE	7095
Separable Portion 4	3	Brown Street and Pettigrew Street 2	CABOOLTURE	4763
Separable Portion 4	3	Keast Street Park 6	CABOOLTURE	6030
Separable Portion 4	3	Keast Street Park 7	CABOOLTURE	10302
Separable Portion 4	3	Pettigrew Street Park (East 1)	CABOOLTURE	11597
Separable Portion 4	3	Lagoon Creek Reserve 3	CABOOLTURE	5638
Separable Portion 4	3	Mayes Circuit Park 4	CABOOLTURE	7538
Separable Portion 4	3	Mingaye Street Park	CABOOLTURE	200
Separable Portion 4	3	Platypus Creek Environmental Reserve 6	CABOOLTURE SOUTH	9095
Separable Portion 4	3	Caboolture Arboretum 7A	CABOOLTURE SOUTH	9190
Separable Portion 4	3	Waterside Esplanade Park 2	CABOOLTURE SOUTH	4604
Separable Portion 4	3	Peterson Road Park (West) 2	MORAYFIELD	7909
Separable Portion 4	3	Peterson Road Park (West) 5A	MORAYFIELD	7906
Separable Fortion 4		- CLCISOTI NOGO I GIN (WESL) SA	INIONATTIEED	7 300

		T	UPPER	
Separable Portion 4	3	Pauls Road Reserve 6	CABOOLTURE	4339
Separable Portion 4	12	Bell Air Estate Park 3	BELLMERE	3566
Separable Portion 4	12	Swan Road Reserve 2	BELLMERE	6911
Separable Portion 4	12	Richards Court Reserve 4	BELLMERE	7913
Separable Portion 4	12	Kirra Close Park 2	CABOOLTURE	9575
Separable Portion 4	12	Cash Street Park 2	D'AGUILAR	6366
Separable Portion 4	12	Ryan Gully Reserve 4	D'AGUILAR	12530
Separable Portion 4	12	Curran Street Reserve 4	D'AGUILAR	19650
Separable Portion 4	12	Raaen Road Reserve 2	D'AGUILAR	13573
Separable Portion 4	12	Kirrang Drive Reserve 3	ELIMBAH	3467
Separable Portion 4	12	Cove Road Environmental Reserve 2	STANMORE	11984
Separable Portion 4	12	Willowleaf Circuit Park 3	UPPER CABOOLTURE	8767
Separable Portion 4	12	Kensington Court Reserve 4	UPPER CABOOLTURE	4518
Separable Portion 4	12	Pauls Road Reserve 5	UPPER CABOOLTURE	6344
Separable Portion 4	12	Pauls Road Reserve 6	UPPER CABOOLTURE	4339
Separable Portion 4	12	Parkridge Estate Park 5	UPPER CABOOLTURE	9400
Separable Portion 4	12	Rangeview Park 3	WAMURAN	15658
Separable Portion 4	12	Depina Drive Park 2	WAMURAN	10735
Separable Portion 4	12	Sumsion Road Reserve 3	WAMURAN	8737
Separable Portion 4	12	Kalco Court (West) Reserve 2	WAMURAN	651
Separable Portion 4	12	Campbells Reserve 3	WAMURAN	16806
Separable Portion 4	12	Devit Road Reserve 2	WAMURAN	22494
Separable Portion 4	12	Sippel Drive Park - Zone 2	WOODFORD	25098
Separable Portion 4	12	Sippel Drive Park - Zone 3	WOODFORD	17584
Separable Portion 4	12	Kropp Road Park - Bushland 2	WOODFORD	17155
Separable Portion 4	12	Crampton Drive Reserve 4	WOODFORD	17699
Separable Portion 4	12 Regional	Scott Lane Park 3  Natural Areas Weed Maintenance Prog	WOODFORD	11332
Division 1.	tegionai	Matarai Areas Weed Maintenance i 109		(63 111
Separable Portion 5	1	Bongaree Caravan Park	BONGAREE	12960
Separable Portion 5	1	Zone 1 - Buckleys Hole Environmental Park 2	BONGAREE	17385
Separable Portion 5	1	Melsa Park 4	BONGAREE	20216
Separable Portion 5	1	Sandheath Place Reserve 5	BEACHMERE	33875
Separable Portion 5	1	Grice Crescent Reserve 4	NINGI	14590
Separable Portion 5	1	Grice Crescent Reserve 5	NINGI	10921
ocparable i ordon o	<u> </u>	Sandstone Boulevard, north edge of		
Separable Portion 5	1	Riverstone Street Park 2	NINGI	10026
Separable Portion 5	1	Donnybrook Foreshore 2	DONNYBROOK	14243
Separable Portion 5	1	Meldale Road Park East 2	MELDALE	11269
Separable Portion 5	1	H E Corbould Park 5	BEACHMERE	15491
-   -   -   -   -   -   -   -   -   -	_			

COORDINATION COMMITTEE MEETING 2 July 2019

PAGE 50 Supporting Information

#### **SUPPORTING INFORMATION**

Ref: A18570224

The following list of supporting information is provided for:

#### **ITEM 5.1**

**OUTCOME OF EXPRESSION OF INTEREST - 3 MUNDIN STREET PETRIE - DIVISION 7** 

#1 - 3 Mundin Street Petrie - Vacant building and proposed lease area

ITEM 5.1 OUTCOME OF EXPRESSION OF INTEREST - 3 MUNDIN STREET PETRIE (Cont.)

### #1 3 Mundin Street Petrie - Vacant building and proposed lease area



COORDINATION COMMITTEE MEETING 2 July 2019

PAGE 52 Supporting Information

#### **SUPPORTING INFORMATION**

Ref: A18667512

The following list of supporting information is provided for:

**ITEM 5.2** 

**NEW LEASE - REDCLIFFE CITY CLAY TARGET CLUB INC - DIVISION 6** 

#1 Redcliffe City Clay Target Club Inc - existing lease area and proposed new lease area

ITEM 5.2 - NEW LEASE - REDCLIFFE CITY CLAY TARGET CLUB INC (Cont.)

### #1 Redcliffe City Clay Target Club Inc - existing lease area and proposed new lease area



COORDINATION COMMITTEE MEETING 2 July 2019

PAGE 54 Supporting Information

#### **SUPPORTING INFORMATION**

Ref: A18725226

The following list of supporting information is provided for:

**ITEM 7.1** 

**DISPOSAL OF LAND TO UNITYWATER - BEACHMERE - DIVISION 2** 

#1 9 Kunde St, Beachmere

ITEM 7.1 - DISPOSAL OF LAND TO UNITYWATER - BEACHMERE (Cont.)

### #1 9 Kunde St, Beachmere

